
ANNUAL REPORT GENERAL PERMIT FOR THE DISCHARGE OF STORMWATER FROM SMALL MUNICIPAL SEPARATE STORM SEWER SYSTEMS (GENERAL PERMIT)

Reporting Period July 1, 2010 to June 30, 2011



CITY OF ROCKLIN

Department of Public Services
3970 Rocklin Road
Rocklin, California 95677
(916) 625-5500




Annual Report

General Permit for the Discharge of Stormwater from Small Municipal Separate Storm Sewer Systems (General Permit)

Perm	nittee Information and Certification	iii			
Ackr	nowledgements	v			
Responsible Party Assignments					
Executive Summary					
Chapter 1. MCM I - Public Education & Outreach					
Chapter 2. MCM II - Public Participation					
_	oter 5. MCM V - Post Construction Stormwater Management				
Chapter 6. MCM VI - Pollution Prevention & Good Housekeeping					
•					
APPI	ENDICES				
1-1	Stormwater Website Content				
1-2	Public Services New Web Page and e-Biz Newsletter Website Content				
1-3	Wet Season 2010 Press Releases, Comparison and Articles				
1-4	World Ocean Day Promotion				
1-5	Pollution Prevention & Stormwater Booth Tracking				
1-6	Integrated Pest Management Brochure				
2-1	Volunteer Tracking Spreadsheet				
2-2	Spring View Service Learning Inlet Photo				
2-3	Clean Up Day Flyer				
2-4	Recology Solid Waste Report				
2-5	Community Service Day Flyer				
4-1	Sample Construction Design Standards and Conditions of Approval				

i



ANNUAL REPORT

General Permit for the Discharger of Stormwater from Small Municipal Separate Storm Sewer Systems (General Permit)

Check box if this is a new name, address, etc.

				new name, address, ex		
PERMITTEE INFOR	MATION					
1. Permittee (Agency Nar	ne): City of Rock	lin				
2. Contact Person:	Rick Forstall					
3. Mailing Address:	4081 Alvis C	Court				
4. City, State and Zip Coo	le: Rocklin, CA	95677				
5. Contact Phone Number	:: (916) 625-52	85				
6. WDID# 5S31NP0	0020					
7. Have any areas been added to the MS4 due to annexation or other legal means? YES NO If YES						
Outfall Has n	nap been updated?	Has SWMP be	een updated?	Receiving Water Name		
	NO	YES				
8. Are you subject to the Design Standards contained in Attachment 4 of the General Permit? YES NO If yes, report on the implementation of the Design Standards in MCM V of this Annual Report Form. REPORTING PERIOD						
(Check one):		werage Commen	cement (Marc	h 10, 2003) to June 30, 2004		
(Check one): Coverage Commencement (March 10, 2003) to June 30, 2004						
(Report is due by Sept each year)	ember 15	y 1, 2004 to June y 1, 2005 to June y 1, 2006 to June y 1, 2007 to June y 1, 2008 to June y 1, 2009 to June y 1, 2010 to June	e 30, 2006 e 30, 2007 e 30, 2008 e 30, 2009 e 30, 2010			

CERTIFICATION

"I certify under penalty of law that this document and all attachments were prepared under my direction or supervision in accordance with a system designed to assure that qualified personnel properly gather and evaluate the information submitted. Based on my inquiry of the person or persons who manage the system, or those persons directly responsible for gathering the information, the information submitted is, to the best of my knowledge and belief, true, accurate, and complete. I am aware that there are significant penalties for submitting false information, including the possibility of fine and imprisonment for knowing violations."

N:2-	10/14/2011
Signature of Permittee (legally responsible personate)	on) Date Signed
Rick Forstall	Director of Public Services
Name (printed)	Title

Acknowledgments

The City of Rocklin wishes to thank the following community partners for their participation in and support of the City's Stormwater Management Plan.

David Baker, Dry Creek Conservancy

Gregg Bates, Dry Creek Conservancy & American Basin Council of Watersheds

Kim Borum, STAR, Inc.

Jaime Hudson, STAR, Inc.

Sara Keyes, United Natural Foods, Inc.

Amanda Makis, Service Learning Coordinator, Rocklin Unified School District

Mike Stark, Service Learning Consultant/Volunteer

Girl Scout Troop 251

Girl Scout Troop 921

Girl Scout Troop 992

The following Staff have been instrumental in the implementation of the SWMP during permit year 2010-2011:

Sherri Abbas, Director of Community Development

Dayna Amboy, Information Technology

Lance Boroja, Department of Public Services

Karon Bowers, Police Department

Shawn Darling, Department of Public Services

Dara Dungworth, Planning Division/Department of Public Services

Karen Egyud, Department of Public Services

Bret Finning, Planning Division

Mona Forster, Recreation Department

Rick Forstall, Director of Public Services

Kent Foster, Director of General Services

Nanette Herron, Department of Public Services

Russell Hildebrand, City Attorney

John House, Recreation Department

Tom Jaenke, Department of Public Services

Judy LaPorte, Director Administrative Services

Carmel Linder, Human Resources

Kathy Long, Department of Public Services

Sergeant Lon Milka, Police Department/Animal Control

Jared Montney, Department of Public Services

David Mohlenbrok, Planning Division

Justin Nartker, Public Works Operations Supervisor

Mike Nottoli, Police Department

Joe Pacheco, Engineering Division

Dave Palmer, Engineering Division

Sherry Palmer, Building Division

Ron Patten, Department of Public Services

Mark Reimer, Assistant City Manager

Paul Rice, Department of Public Services Volunteer

Lydia Sizelove, Department of Public Services

S.P. Singh, Department of Public Services

Scot St. Denis, Department of Public Services

Patty Tash, Human Resources

Lyle Waite, Department of Public Services

Laura Webster, Acting Planning Services Manager

Debbie Welhoelter, Department of Public Services

Larry Wing, City Engineer

Rhona Wu, City Hall

This page intentionally left blank.

Responsible Party Assignments/Implementing & Coordinating SWMP

PUBLIC OUTREACH AND EDUCATION

Kent Foster Lydia Sizelove

Director of General Services Public Works Inspector

(916) 625-5500 (916) 625-5500

kent.foster@rocklin.ca.us lydia.sizelove@rocklin.ca.us

Justin Nartker Dara Dungworth

Public Works Operations Supervisor Associate Planner/Stormwater Coordinator

(916) 625-5500 (916) 625-5160

justin.nartker@rocklin.ca.us dara.dungworth@rocklin.ca.us

PUBLIC PARTICIPATION AND INVOLVEMENT

Kent Foster Lydia Sizelove

Director of General Services Public Works Inspector

(916) 625-5500 (916) 625-5500

kent.foster@rocklin.ca.us lydia.sizelove@rocklin.ca.us

Justin Nartker Dara Dungworth

Public Works Operations Supervisor Associate Planner/Stormwater Coordinator

(916) 625-5500 (916) 625-5160

justin.nartker@rocklin.ca.us dara.dungworth@rocklin.ca.us

ILLICIT DISCHARGE DETECTION AND ELIMINATION

Kent Foster Larry Merrell

Director of General Services Code Compliance Officer/Building Inspector

(916) 625-5500 (916) 625-5200

kent.foster@rocklin.ca.us larry.merrell@rocklin.ca.us

Lydia Sizelove

Public Works Inspector

(916) 625-5500

lydia.sizelove@rocklin.ca.us

CONSTRUCTION SITE RUNOFF CONTROL

Kent Foster Jeff Guerrero

Director of General Services Construction Inspector (916) 625-5500 (916) 625-5140

kent.foster@rocklin.ca.us jeff.guerrero@rocklin.ca.us

Lydia Sizelove Mike Garland

Public Works Inspector Construction Inspector

(916) 625-5500 (916) 625-5140

lydia.sizelove@rocklin.ca.us mike.garland@rocklin.ca.us

NEW DEVELOPMENT AND REDEVELOPMENT

Mark Riemer Larry Wing
Assistant City Manager City Engineer
(916) 625-5200 (916) 625-5140

mark.riemer@rocklin.ca.us larry.wing@rocklin.ca.us

Kent Foster Justin Nartker

Director of General Services Public Works Operations Supervisor

(916) 625-5500 (916) 625-5500

kent.foster@rocklin.ca.us justin.nartker@rocklin.ca.us

Sherri Abbas Dara Dungworth

Interim Community Development Director Associate Planner/Stormwater Coordinator

(916) 625-5160 (916) 625-5160

sherri.abbas@rocklin.ca.us dara.dungworth@rocklin.ca.us

MUNICIPAL OPERATIONS

Kent Foster Rick Forstall

Director of General Services Parks & Facilities Operations Manager

(916) 625-5500 (916) 625-5275

kent.foster@rocklin.ca.us rick.forstall@rocklin.ca.us

Justin Nartker Ron Patten

Public Works Operations Supervisor Landscape Services Supervisor

(916) 625-5500 (916) 625-5500

justin.nartker@rocklin.ca.us ron.patten@rocklin.ca.us

Lyle Waite
Public Works Maintenance Sune

Public Works Maintenance Supervisor

(916) 625-5500

lyle.waite@rocklin.ca.us



Executive Summary

REGULATORY OVERVIEW

This Annual Report has been prepared in compliance with the State Water Resources Control Board (SWRCB) permitting requirements for small municipal separate storm sewer systems (MS4s). Rocklin has been designated a regulated MS4, along with other Placer County Municipalities, based on population and residential densities. Under Phase II NPDES (National Pollution Discharge Elimination System) requirements, MS4s must apply for a general permit in order to be authorized to discharge stormwater into "waters of the United States". Figure 1 illustrates the City of Rocklin's permit coverage area and watershed boundaries. This permit requires MS4s to develop, implement, and enforce a Stormwater Management Program (SWMP) designed to reduce the discharge of pollutants from the storm sewer system to the maximum extent practicable.

Municipalities have five years to achieve complete implementation of the program, but each year they must show incremental progress towards accomplishing that goal. To monitor progress on each municipality's SWMP, the SWRCB requires regulated MS4s to conduct an annual evaluation and submit the results in the form of an annual report. This document has been prepared to satisfy this requirement and is due September 15 of each year.

In March 2003, the City of Rocklin submitted a Notice of Intent (NOI), the NPDES permit application, and the proposed Stormwater Management Program to the RWQCB. The City received permit coverage in December 2003. Rocklin's original stormwater management proposal incorporated six minimum control measures (MCMs):

- 1. Development of public education and outreach programs/activities.
- 2. Public involvement and participation in development and ongoing implementation of the Stormwater Management Program.
- 3. Development, implementation, and enforcement of an illicit discharge detection and elimination program.
- 4. Development, implementation, and enforcement of a program for construction site runoff.
- 5. Development, implementation, and enforcement of a program for post-construction runoff.
- 6. Development and implementation of pollution prevention and good housekeeping practices at City operated facilities.

CHANGES FROM PREVIOUS YEARS

The City has made steady progress on implementing MCMs of the Stormwater Management Program. These six MCMs formed the basis of the City's original stormwater program. However, as the City monitored its stormwater program, some changes needed to be made to protect not only water quality, but the watershed as a whole. The City's Basic Message, "The water that flows into the storm drain is not treated water" was incorporated into several city and

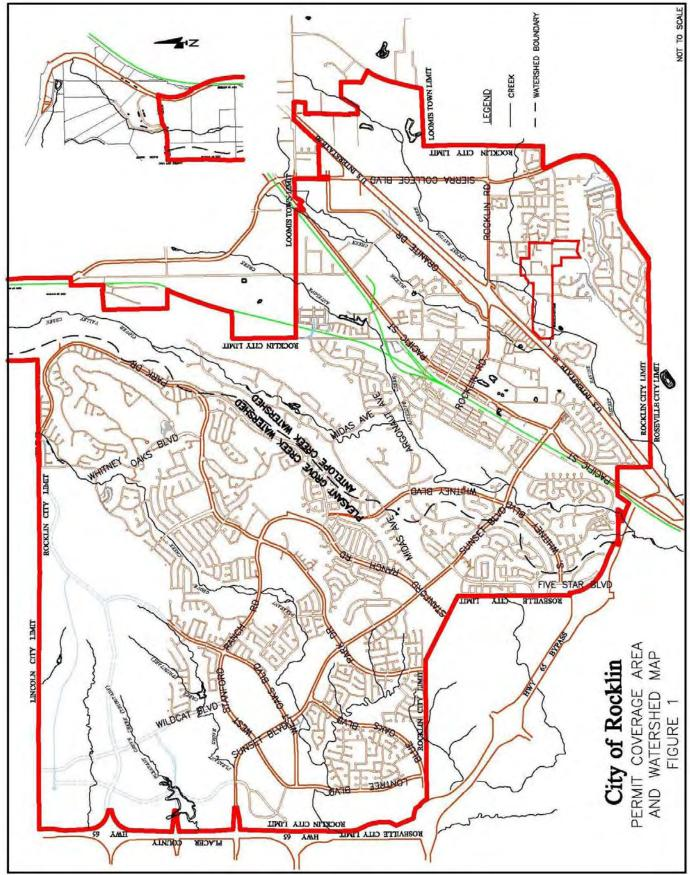


Figure 1

regional public events, as well as increased public education and outreach efforts. The face to face contact is essential to getting the basic message out. As in past years, the purpose of this document is twofold: first; to report what was accomplished during the last reporting period of the General Permit; and second, to identify the nexus between a healthy watershed and water quality. The City continues to take a more comprehensive approach to stormwater management by making stormwater management a component of the watershed. Watershed management will include the following activities:

- 1. Provide opportunities for the community to volunteer in educational activities such as Creek Week clean up and tree planting projects.
- 2. Incorporate the Attachment 4 development conditions into City projects for the City's public hearing and review process. Examples of City Design Standards, typical conditions and policy relating to Attachment 4 are included in Appendix 4.1 of this report.¹
- 3. Inspect construction sites for effective erosion and sediment control measures and document permit compliance efforts.
- 4. Condition projects to provide funding for open space operations and maintenance. Continue to inspect and monitor structural and non-structural stormwater BMPs. Continue to map and identify all drainage systems and outfalls using GPS technology.
- 5. Develop maintenance procedures that minimize water quality impacts. Train staff to identify impacts to water quality.

The City continues to collect and test water samples to establish a baseline for water quality. The baseline parameters enable staff to direct education, enforcement and maintenance efforts where these activities will improve water quality. The City also quantifies several assessment parameters during each reporting period. The data is used to establish pollutant trends so educational or enforcement programs can be developed or updated.

IDENTIFICATION OF WATERSHED MANAGEMENT STRENGTHS AND WEAKNESSES

With the initial implementation of any program, the City will be strong in some areas and weak in other areas. The goal is to identify both and build on the strengths and improve in weak areas, working through the challenges of implementation as much as possible. Below is a rating of the City's overall effectiveness of the program as evaluated for the 2010-2011 permit year:

Strengths

- Ability to track the enforcement process and follow through with enforcement action.
- Use of volunteers for projects such as storm drain marking, litter removal, and tree planting.
- Public outreach and participation through partnerships with local non-profit organizations, the school district, and the business community.

¹ Attachment 4 is one of nine attachments to State Water Resources Control Board (SWRCB) Water Quality Order No. 2003–0005 – DWQ National Pollutant Discharge Elimination System (NPDES) General Permit No. CAS000004 Waste Discharge Requirements (WDRS) For Stormwater Discharges From Small Municipal Separate Storm Sewer Systems (General Permit). Attachment 4 identifies design standards to land use and is typically implemented at the project approval process.

- Use of the City's website for public outreach, education, and participation.
- Public outreach through frequent attendance of the Pollution Prevention and Stormwater Education Booth at regional events including Placer County Celebrate the Earth Festival hosted by the City of Roseville, Rocklin Area Chamber of Commerce's Hot Chili Cool Cars, NorCal Woofstock and KidsFest events, and local community events such as Rocklin Chamber of Commerce's Evenings in the Park.
- The reorganization of Public Works and Parks and Facilities into the combined General Services Division provided more integration and better coordination between similar and complementary programs (i.e. Urban Forest, volunteer events, integrated pest management, pollution prevention/solid waste reduction, etc.) which will further support the City's holistic approach to watershed health.

Weaknesses and Challenges

- Continued budget constraints and loss of staff require stretching resources still further over this permit year. Hard choices about competing priorities have slowed down BMP completion and placed a few BMPs on hold for the foreseeable future.
- Due to continued limited resources, program emphasis in construction runoff and illicit discharge and detection including the infrastructure (maps and databases) to document and analyze data is a challenge.
- Need more outreach on a regional basis, although collaboration and coordination through the Placer Regional Stormwater Coordination Group (PRSCG), Regional Recycling Group (RG), and the Placer Sustainable Business Certificate Program task force have made great strides in this area. Watershed management is routinely based on political or jurisdictional boundaries; however, these boundaries are often not associated with actual ecosystem functions and distribution of human and natural resources. Planning and management on a watershed basis makes practical sense with regard to natural resources and ecosystem functions; in particular, the quality and quantity of water and their effect on the local human, biological, and physical environment.

FUTURE VISION

The future vision for the City is to continue to identify the many variables that impact water quality and focus on developing regional partnerships to address them. Examples of these partnerships include:

- Air Quality control of dust and airborne particles will reduce polluted runoff that is caused when small particles enter the watershed. Partnerships could include air quality districts and the construction industry.
- Urban Forest a healthy urban forest and other bio-treatment methods can help reduce runoff times and treat pollutants on site before entering the watershed. Partnerships include Rocklin Unified School District, local native California plant nurseries, and the Sacramento Tree Foundation.
- Public Participation expand public involvement in activities such as Creek Week which
 promote stewardship of the City's watersheds. Partnerships include the non-profit
 organizations such as Dry Creek Conservancy and STAR, Inc., the Rocklin Unified

- School District, the Rocklin Area Chamber of Commerce, local colleges and universities, and neighboring jurisdictions.
- Water Conservation efforts to reduce urban runoff from irrigation sources could involve water districts, school districts, and other institutional users.

SUMMARY OF BMP COMPLIANCE

Over the current permit year, the City continued to increase efforts to comply (and to document compliance) with Public Education and Outreach and Public Participation MCMs. Community partnership arrangements and relationships established during the 2008-2009 permit year continued to solidify and bring results with the ongoing goal to move towards creating mostly self-sustaining programs. Descriptions of increased public education and outreach activities are discussed in Chapter 1 while public participation BMPs are described in Chapter 2.

The City worked towards completing several BMPs and continuing implementation of others within the Illicit Discharge Detection and Elimination and the Construction Site Stormwater Runoff Control MCMs. Ordinances and procedures for inspections, maintenance, and enforcement have been in place for several of the past permit years, so the focus is now on increasing compliance with documentation requirements to better show compliance. Chapter 3 provides an overview of the illicit discharge related BMPs and Chapter 4 provides a description of construction site runoff BMPs.

Post Construction Stormwater Management and Pollution Prevention and Good Housekeeping for Municipal Operations MCMs also are areas that the City maintains ongoing compliance through continued implementation. Regular inspections and maintenance of stormwater infrastructure ensures compliance with the General Permit. Descriptions of post construction and municipal good housekeeping BMPs are in Chapters 5 and 6, respectively.

EFFECTIVENESS AND APPROPRIATENESS OF BMPS

As noted above, the City continues to work toward complete implementation of the SWMP. However, the SWMP is an adaptable document and through the Annual Report can and should be modified to ensure appropriate stormwater management BMPs are included. This permit year, the City continued to re-evaluate the appropriateness and effectiveness of its BMPs to be able to better document these aspects of the SWMP. During the 2009-2010 permit year, the City added a few new BMPs to better address stormwater quality and overall watershed health, in Public Education and Outreach, Public Participation, and Post Construction Stormwater Management BMPs. Some BMPs have been modified this permit year to respond to constraints such as reductions in budget and Staff levels and some were modified to provide better anticipated effectiveness. In past reporting years, a few BMPs were determined to not be effective and will not be part of the ongoing implementation of the SWMP.

The new General Permit has not yet been adopted and although the new Construction General Permit was adopted in the last reporting year, the City did not modify or add BMPs specifically to address (anticipated) changes to the Permits. Going forward, the City will continue to monitor and analyze the SWMP relative to the new Permits and will modify appropriate BMPs to comply with new requirements set forth within the new Permits, as needed.

As noted in the 2008-2009 Annual Report, the City did not build into its original SWMP a program effectiveness assessment methodology and beginning with the 2008-2009 Annual Report, the City henceforth will attempt to document the effectiveness or desired effectiveness of the program elements within each BMP. The City uses the California Stormwater Quality Association's (CASQA) "Municipal Stormwater Program Effectiveness Assessment Guidance" (Guidance Document) Outcome Level method to estimate the effectiveness of the various program elements. Where qualitative data has been collected for a particular element, it is included in the report and will be used as a baseline for future effectiveness assessments.

The following is a brief synopsis from the Guidance Document of the Outcome Levels and their meaning:

Outcome Level 1—Documenting Activities

Level 1 Outcomes are assumed to be beneficial to water quality and reflect program implementation. They are not indicators of the impact of implementation on the environment.

Outcome Level 2—Raising Awareness

Similar to Level 1, raising awareness about stormwater pollution and BMPs is generally assumed to be beneficial to the environment because increased awareness and attitudinal changes provide the basis for behavioral change. Measuring Level 2 Outcomes is a useful way of gauging whether educational efforts are progressing toward these behavioral and environmental changes.

Outcome Level 3—Changing Behavior

Both quantitative (i.e. empirical data) and qualitative methods can be used to measure behavior changes. Level 3 Outcomes build upon the attitudinal changes from Level 2 and may take the form of a percent and/or change in the percentage of the target audience who demonstrates that behavior change has occurred.

Outcome Level 4—Reducing Loads from Sources

Many control measures are intended to reduce the loading of pollutants from targeted sources. Load reductions should, in turn, result in improvements to discharge and receiving water quality. If a large enough portion of the target audience is moved to take action (Level 3), loads into the storm drain system are prevented.

Outcome Level 5—Improving Runoff Quality

A primary focus of stormwater management programs is to reduce pollutants in stormwater and to ensure that discharges do not cause or contribute to violations of water quality standards in receiving waters. Over time, as loads are prevented from entering stormwater drainage systems, urban runoff and discharge quality should improve. Level 5 Outcomes may be measured as reductions in one or more specific pollutants and may reflect effectiveness at a variety of scales ranging from site-specific to programmatic. Outcomes at Level 5 may be difficult to distinguish from Outcomes at Level 4.

Outcome Level 6—Protecting Receiving Water Quality

The ultimate objective of stormwater management programs is the protection of water bodies. At Level 6, the focus is on compliance with water quality standards, protection of biological integrity, and beneficial use attainment. Beneficial use is described in the Sacramento and San Joaquin River Basin Plan. State law defines beneficial uses of California's waters that may be protected against quality degradation to include (and not be limited to) "...domestic; municipal; agricultural and industrial supply; power generation; recreation; aesthetic enjoyment; navigation; and preservation and enhancement of fish, wildlife, and other aquatic resources or preserves" (Water Code Section 13050(f)). Regardless of the Outcomes targeted, receiving water quality usually reflects more than the quality of stormwater discharges alone. Other influences may also have a significant impact on the receiving water quality including sanitary sewer overflows, rising groundwater, agricultural and other non-point discharges. Changes in receiving waters and the environment resulting from stormwater programs may only be seen over long periods of time that allow the cumulative impacts of multiple control measures and program elements to result in a measurable change in water quality.

This page intentionally left blank.



Chapter 1. MCM I - Public Education and Outreach

NARRATIVE OVERVIEW

The City of Rocklin's Public Education and Outreach program meets the requirements of the NPDES General Permit for Stormwater Discharge. Since 2003, the City has joined with the Dry Creek Conservancy and other jurisdictions within the Dry Creek and Pleasant Grove watersheds to co-sponsor Creek Week activities to inform residents about non-stormwater discharges. In addition, the City partners with other organizations to carry out educational and outreach programs related to stormwater issues, including the Placer Regional Stormwater Coordination Group (PRSCG), American Basin Council of Watersheds (ABCW), STAR Education, Rocklin Unified School District, re-Create, and the City of Roseville's Utility Exploration Center. City residents have benefited from the work of non-profit organizations such as the Dry Creek Conservancy, Citizen's Involved Means Better Living (CIMBL), and other citizen volunteers through activities such as tree planting, litter pick-up, and habitat restoration.

The City has also developed printed educational and outreach material that can be picked up at various City buildings and/or downloaded from the City's website. Materials include brochures that target the construction industry, residential yard maintenance, pet waste pickup and disposal, and disposal of household hazardous waste, all underscoring the City's basic message that, "Water that enters Rocklin's storm drain system is not treated."

BEST MANAGEMENT PRACTICE (BMP) STATUS

This chapter discusses the BMPs identified in the City's *Storm Water Management Plan* (SWMP), along with their associated measurable goals.

The numbering of the individual Public Education and Outreach BMP tasks correspond with their initial year of implementation as they are listed on Table 1-A of the City's SWMP. New BMP tasks added to the City's Stormwater Management Program in permit year 2009-2010 use the same nomenclature, thus are numbered with year seven (7).

The status of implementation for each BMP and a summary of how the City complied with each BMP are provided. In addition, the next year's reporting period goal is included here rather than formally updating the City's SWMP. Appendix 1 includes supporting materials for Public Education and Outreach BMPs.

During the 2009-2010 reporting year, the City added two new BMPs not originally included in the SWMP, and continued to expand on existing BMPs. This reporting year, the City continued to focus its limited resources on its Public Education and Outreach efforts to more fully comply with this minimum control measure (MCM)..

BMP 1 - "THE BASIC MESSAGE"

"Develop and distribute written materials to get the message out, that **the storm drain does not** lead to a wastewater treatment plant, but to a creek or open space area. Materials will be designed to make the public aware of what ordinary daily activities can result in discharges to the storm drains, and that discharges into the storm drains result in impacts to wildlife, water quality,

health, and eventually the quality of life in the community. These materials will also teach the vocabulary related to urban runoff issues. For the residential population, the materials will target home auto maintenance activities, landscape and home maintenance activities, pet waste management, pest control, and swimming pools, all of which are common sources of pollution in the residential community. For the commercial and industrial population, an emphasis will be placed on lawn care businesses, carpet care businesses, and pool maintenance businesses. Methods to distribute the materials will include the City of Rocklin's *Annual Report to the Community*, the City of Rocklin's web page, press releases, developing partnerships with the local school district to distribute educational material, developing partnerships with local businesses to educate and achieve 'buy in' in support of the Basic Message, conducting workshops and training seminars with homeowners, distributing materials during Creek Week and other community activities."

1.a. Incorporate "The Basic Message" into the City of Rocklin Annual Report to the Community and distribute to 100% of Rocklin residents and businesses by December 31 each year.

Status: Modified. Using BMP item 1.b. in place of BMP item 1.a.

1.b. Develop and publish stormwater information and outreach on City website by September 2004.

Status: Ongoing implementation.

In the 2009-2010 reporting year, the SWMP published a total of twenty-two web articles and other "temporary" content on the City homepage. Of these, two were interactive web surveys, one about dog licensing and pet waste management and one about Earth Day environmental priorities, which provided links to additional web content on the City website and external websites. The remaining twenty were web articles accessed from the homepage via a City News Item (i.e. homepage headline), which also linked to internal and external webpages.

In the current reporting year, the SWMP published a total of twenty-two web articles and other "temporary" content on the City homepage. Of these, three were interactive web surveys, one about dog licensing and pet waste management, one testing storm drain knowledge, and one about Integrated Pest Management, all of which provided links to additional web content on the City website and external websites. The remaining nineteen were web articles accessed from the homepage via a City News Item (i.e. homepage headline), which also linked to internal and external webpages.

(See Appendix 1-1 for the Web Content Tracking Temporary Posts spreadsheet. Copies of many of the web articles listed in the spreadsheet are available upon request. Other web articles listed in the spreadsheet are included in individual BMP items in other sections of this chapter.)

Also, the City continues to work towards a complete overhaul and enhancement of the Public Works Stormwater Pollution Prevention pages with the total revamping of the

Public Services main page to allow for ongoing Public Education and Outreach material to be much more visible and accessible.

Additionally, the City posted the 2009-2010 Annual Report on its webpages and announced its availability via a City News Item. These are permanent content that are modified or updated infrequently.

Finally, the SWMP continued providing material for the recurring stormwater and watershed health column that was introduced in the City's award-winning e-Biz Newsletter in the previous reporting year. The e-Biz Newsletter was discontinued in spring 2011.

See Appendix 1-2 for a copy of the enhanced Public Services main page and eBiz Newsletter.

Goal for 2009-2010: Plans for further permanent website enhancements include: 1) reorganizing and reformatting the collection of stormwater pages (e.g., pollution prevention for contractors, residents, and food service, recycling, NPDES annual reports and others) into a more user-friendly format; 2) adding a kids activity and information page; 3) adding a creek map that shows landmarks, public facilities, parks and neighborhoods in relation to the City's watersheds, creeks, streams, and open space; and 4) adding hyperlinks to local and regional stormwater quality-related agencies and organizations. Not achieved due to competing priorities for staff time.

Goal for 2010-2011: Continue updates and enhancement to website as noted in 2009-2010 goal above. Partially Achieved: main page enhancement and necessary updates to existing pages.

Goal for 2011-2012: Continue working on updates and enhancements to website as noted in 2009-2010 goal above

Measurable Goal: Track the number of total visits and unique visits to individual stormwater related pages, the number of visits to City News items and press release links, and number of City Survey participants.

Appropriateness: The City's website is the most cost-effective method to facilitate public outreach. The City's online tracking software has changed, along with personnel, so reporting statistics for the current reporting year are not consistent with that reported in 2008-2009 and 200-2010 reporting year (see respective Annual Reports for that data). The City does not have statistics for unique and repeat visitors. In the current reporting year, the City's website as a whole averaged more than 200,000 visits per month and averaged approximately 250,000 page views per month.

Effectiveness: To be determined as staff resources allow. Ongoing effectiveness may be determined through one or more of the following methods: a) conducting an online poll, City Survey, or other interactive response method on the website to gauge any increase in stormwater awareness; b) tracking the number of visits and pageviews to stormwater

pages; and/or c) comparing changes to the number of visits and pageviews before and after revamping the stormwater pages.

The Public Works Events page had 2,440 views in the reporting year (2,000 views in the 2009-2010) reporting year. The Household Hazardous Waste page had 959 views in the reporting year (1,047 views in the 2009-2010) reporting year. The Pollution Prevention page had 1,140 views in the reporting year (958 views in the 2009-2010 reporting year. The Recycling page had 6,200 views in the reporting year. This is the second year these stats have been kept. Outcome Level 2 - Raising Awareness has been achieved with fairly static or increased page traffic over 2009-2010 reporting year.

1.c. Prepare press reports twice yearly that address wet and dry season activities that residents and businesses can perform to improve water quality.

Status: Ongoing implementation.

The Wet Season 2009 press release was published on October 8, 2009 and was sent to the Placer Herald, the Sacramento Bee, and WAVE Broadband. In addition, a City News Item ran on the Homepage with a link to the full press release in October and again in January.

The Dry Season 2010 press release was published on June 15, 2010 (due to the late, wet spring weather) and was sent to the Placer Herald, the Sacramento Bee, and WAVE Broadband. In addition, a City News Item ran on the Homepage with a link to the full press release for the remainder of June.

The Wet Season 2010 press release was published on November 2, 2011 and was sent to the Placer Herald, the Sacramento Bee, and WAVE Broadband. In addition, a City News Item ran on the Homepage with a link to the full press release intermittently November through April.

The Dry Season 2011 press release was published on May 18, 201 and was sent to the Placer Herald, the Sacramento Bee, and WAVE Broadband. In addition, a City News Item ran on the Homepage with a link to the full press release intermittently June through October. Copies of the press releases are located at Appendix 1-3.

Goal for 2009-2010: Prepare and publish Wet Season and Dry Season press releases as specified. **Achieved**.

Goal for 2010-2011: Prepare and publish Wet Season and Dry Season press releases as specified. Achieved. Work with local media outlets to get consistent coverage. Not Achieved due to competing staff priorities. As time allows, create a spreadsheet to track press release effectiveness. Not Achieved due to competing staff priorities.

Goal for 2011-2012: Prepare and publish Wet Season and Dry Season press releases as specified. Work with local media outlets to get consistent coverage. As time allows, create a spreadsheet to track press release effectiveness.

Measurable Goal: Number of publications that pick up the press release and publish a story. Number of visits to online versions of the press releases on the City's website.

Appropriateness: Harnessing local media outlets' readership means the City can reach even more residents and businesses than by relying solely on the City's website for public outreach.

Effectiveness: For the tracking and a comparison of the 2008-2009 press release with the two 2009-2010 press releases, see Appendix 1-3 of the 2009-2010 Annual Report.

As staff resources allow, year-to-year tracking of popularity of press release web content will be analyzed. Also, ongoing effectiveness may be determined with an online poll, City Survey, or other interactive response method on the website to gauge any increase in stormwater awareness. The goal is to achieve an Outcome Level 2 - Raising Awareness.

2.b. Distribute educational material during Creek Week activities in April.

Status: New: Attempted and found ineffective. (Previous) Not yet implemented.

Past Creek Week activities have focused on work parties of citizen volunteers picking up litter and planting trees, which provided no opportunity to hand out brochures.

The stakeholders that work with Dry Creek Conservancy to plan Creek Week decided in late 2009 to move Creek Week to the fall so as to not compete with other local and regional Earth Day activities. Fall is also a better time of year for creek clean ups, invasive species removal and similar work since the water levels are lower and fall is a better season during which to plant. As of the publish date of this report, no Fall Creek Festival dates or activities had been set, other than the American Basin Council of Watersheds (ABCW) LID Conference on October 6, 2010.

The first Fall Festival was held in fall 2010 with several area events. Rocklin's area event was Community Service Day at which a "mini" event booth was located near registration. Due to the nature of Community Service Day—active volunteer events—disseminating materials is not a compatible activity.

Goal for 2009-2010: Create a more central, organized event hub or festival-type event near a work site or park where a Stormwater Education booth can be set up and stocked with stormwater brochures. If remaining California Department of Conservation grant funds allow, provide Rocklin Creek Week volunteers with a recycled material tote bag with stormwater and pollution prevention messages printed on it, stuffed with brochures and Bags on Board pet waste promotional items. (See Chapter 2 - Public Participation, BMP item 1.d.) Not achieved due to budget constraints.

Goal for 2010-2011: Evaluate this BMP for appropriateness and potential effectiveness in light of possible future changes to Rocklin's participation with Creek Week and the

nature of Creek Week activities. **Achieved**. Examine whether other existing outlets provide adequate opportunity for outreach or others should be explored. **Achieved**.

Goal for 2011-2012: Not applicable.

Measurable Goal: Number of brochures distributed to Creek Week and other clean-up event participants.

Appropriateness: Philosophically, Creek Week's activities are the ideal venue to spread the word about pollution prevention and watershed health in Rocklin and the region; however, practically other events provide more effective opportunities to distribute materials.

Effectiveness: It has been determined that this BMP is not effective and alternative venues and events provide more appropriate opportunities to disseminate education and outreach materials.

2.c. Develop partnership agreement with Rocklin Unified School District (RUSD) to distribute educational material.

Status: Ongoing implementation.

Through the RUSD's Service Learning program, the City continued to provide stormwater curricula associated with Adopt-an-Acorn, Adopt-an-Inlet, and public outreach projects. In addition to classroom presentations, stormwater related materials were distributed to students. Also see BMP item 3.d. below.

See Chapter 2 BMPS 4.a. for a description of and Appendix 2-2 for a photo of the Spring View Middle School students who adopted on-campus inlets and marked inlets in the surrounding neighborhood. See Appendix 1-4 of the 2009-2010 Annual Report for the RUSD Service Learning, Outreach, Education, and Participation Project Tracking spreadsheet along with some documentation of some of the projects undertaken by the students and teachers.

Goal for 2009-2010: California Department of Conservation grant funding has been severely reduced and the City will be unable to assist the ReCreate program as during the 2008-2009 school year (see BMP item 3.d. below). Staff will contact Rocklin Unified School District (RUSD) to determine whether the school district would have an interest in a partnership and, if so, work together to develop a program and the necessary materials. Achieved.

Goal for 2010-2011: Continue successful initial implementation of stormwater education in the RUSD. Achieved. Expand program to middle and high school levels. Achieved: first Adopt-an-Inlet program introduced at Spring View Middle School. Evaluate this BMP for appropriateness and effectiveness and consider whether this BMP can be combined with 3.d below. Achieved.

Goal for 2011-2012: Continue successful initial implementation of stormwater education in the RUSD. Attempt to expand middle and high school participation.

Measurable Goal: Number of children participating and number of handouts/packets of material distributed during school year.

Appropriateness: Partnering with agencies outside the City allows for pooling and increased effectiveness of resources. Providing school-aged children with stormwater education helps to ensure that the next generation of real estate, land use, and design professionals (e.g., developers, urban planners, traffic engineers, civil engineers, landscape architects, site designers, etc.) and homeowners are knowledgeable about the impacts of urban runoff on local waterways and the world's oceans.

Effectiveness: As resources allow, conduct surveys of teachers and possibly students to obtain feedback about the program/materials and whether awareness has been raised and/or behavior changed (outside of the classroom activities). The goal is to achieve an Outcome Level 3 - Changing Behavior.

2.d. Conduct two workshops/training seminars per year targeting homeowner associations and residential maintenance activities that impact creeks, wetlands, and open space areas.

Status: Not yet implemented.

In spring of 2009, interest was expressed by a president of a homeowners association (HOA) to have the City present these topics to his HOA. This task is a priority for 2009-2010, due to additional interest expressed from residents. However, due to scheduling conflicts this task was not implemented. Additional feedback from Code Enforcement and Public Works Inspectors indicates this task should be a higher priority because it would provide direct education and outreach to HOAs and residents.

Continued competing priorities and staff turnover precluded staff from working further on this BMP during the 2010-2011 reporting year.

Goal for 2009-2010: Research presentation topics; obtain department head approval for workshop topics, staffing, etc.; prepare workshop agenda and materials; contact HOAs for interest and scheduling; hold at least one workshop before close of reporting year. Not achieved due to staff and scheduling constraints.

Goal for 2010-2011: Research presentation topics; obtain department head approval for workshop topics, staffing, etc.; prepare workshop agenda and materials; contact HOAs for interest and scheduling. Not achieved due to staff and scheduling constraints. Hold at least one workshop before close of reporting year. Not achieved due to staff and scheduling constraints.

Measurable Goal: Number of HOAs contacted and scheduled for workshops.

Appropriateness: Outreach and education through HOAs will allow the City to target specific topics, good housekeeping practices, and regulatory requirements geared specifically to individual subdivisions and the distinct natural features within the development that may have unique maintenance requirements.

Effectiveness: A survey or other method will be developed in conjunction with the workshop program and materials so that residents and/or HOA boards can provide feedback to City staff regarding the usefulness and appropriateness of the workshop. The goal is to achieve Outcome Level 2 - Raising Awareness.

3.c. Develop partnership program with local lawn care businesses that pledge and act to support "The Basic Message."

Status: Not implemented.

Continued competing priorities and staff turnover and reorganization precluded staff from working further on this BMP during the 2010-2011 reporting year.

Goal for 2009-2010: Staff will explore potential effectiveness of this task relative to other activities that may provide more effective outreach. Not achieved. Additionally, staff will audit City landscape maintenance contracts for Integrated Pest Management (IPM) practices and requirements and may propose to modify the task to place IPM requirements on City contracted landscape maintenance activities in lieu of pursuing the program as originally tasked. Not achieved.

Goal for 2010-2011: Staff will analyze potential effectiveness of this task relative to other activities that may provide more effective outreach. Not achieved. Additionally, Parks and Facilities and Stormwater staff will audit City landscape maintenance contracts for IPM practices and requirements for compliance. The audit results will be used to modify existing and future contracts as necessary. Not achieved.

Goal for 2011-2012: Staff will analyze potential effectiveness of this task relative to other activities that may provide more effective outreach.

Measurable Goal: Number of business contacted; number of business that take the pledge; number of City landscape contracts that utilize IPM practices.

Appropriateness: IPM outreach is an important component of stormwater management because education and outreach that works to reduce sources of urban (residential, commercial/industrial, and institutional) runoff and pollutants improves the health of urban open spaces, creeks, and streams.

Effectiveness: Number of businesses that take and actively uphold the pledge. The goal is to achieve an Outcome Level 3 - Changing Behavior.

3.d. School curricula developed and distributed to area schools by December 31, 2006.

Status: Ongoing modified implementation.

In reporting year 2008-2009 a modified version on this task was implemented. Funded through a California Department of Conservation grant the City receives annually and uses to support recycling and pollution prevention programs, the City underwrote the cost to bring the ReCreate, waste reduction education program to all third graders in RUSD. The ReCreate curriculum is based on the California Integrated Waste Management Board educational lessons and covers both environmental science and art at State educational standards for the appropriate grade level. The ReCreate curriculum was integrated into the RUSD's existing Service Learning program. (See Appendix 1-3 in the 2008-2009 Annual Report for a description of the ReCreate program and curriculum.)

With the anticipated reduced and delayed, or even discontinued, funding from the California Department of Conservation grant for fiscal year 2009-2010, the City endeavored to replace some of the ReCreate programming and still provide Service Learning opportunities that benefited the community and provided for pollution prevention and watershed health education in the schools. Projects that RUSD teachers used as part of their Service Learning curriculum included Adopt-an-Acorn, Adopt-an-Inlet, creek litter clean ups, as well as a classroom art contest and public service announcement in the local paper, Placer Herald. In conjunction with Adopt-an-Inlet and stormwater publicity, staff developed a watershed health presentation. The interactive (Q & A) presentation included discussion about how Rocklin's stormwater conveyance system operates as part of a watershed or basin.

During the 2010-2011 reporting year, the City used Department of Conservation/CalRecyle grant money to provide matching funds to RUSD's Service Learning grant funding to underwrite ReCreate programming once again for all third graders in the school district. At the City's request, ReCreate customized their curricula to include a water conservation and stormwater component.

See Appendix 1-4 of the 2009-2010 Annual Report for the RUSD Service Learning, Outreach, Education, and Participation Project Tracking.

Goal for 2009-2010: The California Department of Conservation grant money has been reduced or eliminated for fiscal year 2009-2010 due to the State of California's budget situation. As of the preparation of this report, the certainty of receiving a reduced level of funding was still unclear. Please see BMP item 2.c. above.

Goal for 2010-2011: Continue to develop and refine a Service Learning Watershed Health classroom project list and work with the RUSD to promote the City's SWMP in elementary, middle, and high schools. Achieved. Use some of the Department of Conservation grant money to again fund ReCreate in the RUSD classrooms, with a new pollution prevention and watershed health component. Achieved.

Goal for 2011-2012: Continue to develop and refine a Service Learning Watershed Health classroom project list and work with the RUSD to promote the City's SWMP in

elementary, middle, and high schools. Use some of the Department of Conservation grant money to again fund ReCreate in the RUSD classrooms, with a new pollution prevention and watershed health component.

Measurable Goal: Number of children participating.

Appropriateness: Providing school-age children with pollution prevention and scienceand art-based education ensures that they understand the impacts humans have on the environment, delivered in a creative and interpretive way. Anecdotally, reductions in the creation of solid waste translate to reductions in pollution in general, which in turn means watersheds are healthier.

Effectiveness: In the 2008-2009 school year, ReCreate provided programming for 75 classrooms, for a total of 2,000 children within the RUSD. In the 2009-2010 school year, the City's Pollution Prevention and SWMP related programs were utilized in 22 classrooms, for a total of 516 students participating in one or more activities. In the 2010-2011, ReCreate provided programming for 75 classrooms, for a total of 2,000 children within the RUSD and the City's Pollution Prevention and SWMP related programs were utilized in 5 classrooms and one after school club over on three campuses, for a total of over 200 students participating in one or more activities. Outcome Level 2 - Raising Awareness has been achieved.

4.a. Brochures updated to be distributed in Auburn Placer Disposal garbage bills.

Status: Ongoing modified implementation.

By City Ordinance, all residences and commercial properties are required to subscribe to weekly solid waste collection from Auburn Placer Disposal Service. The City's residents and businesses receive in their monthly bill inserts with various messages about the Western Placer Waste Management Authority (WPWMA) and the Materials Recovery Facility (MRF), the Reduce, Reuse, Recycle and related programs. Beginning in June 2009, the One Big Bin program has been promoted in the monthly billing materials (see BMP item 6.b. below).

In 2005-2006 and 2006-2007 *Recycling Rocklin Style* and *Clean & Green* flyers were published and promoted. (Please see Appendix 1-4 from the 2008-2009 Annual Report for copies of the flyers.)

Goal for 2009-2010: Through the Regional Recycling Group, the City will make an effort to work more closely with WPWMA staff and Auburn Placer Disposal Service to establish or document an effectiveness assessment. **Not achieved**.

Goal for 2010-2011: Continue tracking and evaluating for effectiveness. Analyze whether a stormwater/watershed health insert is an effective outreach method and if it is financially feasible. **Not achieved**.

Goal for 2011-2012: Analyze whether a stormwater/watershed health insert is an effective outreach method and if it is financially feasible.

Measurable Goal: Number of inserts and/or flyers distributed and number of promotional messages on billing materials.

Appropriateness: Any outreach that presents a message about recycling and/or solid waste reduction is relevant to stormwater quality management as the message parallels that regarding keeping watersheds clean and healthy by not polluting.

Effectiveness: The goal is to achieve an Outcome Level 2 - Raising Awareness.

6.a. Collaboration with STAR ECO Station for development of a stormwater education exhibit and sponsorship of World Ocean Day event in 2009 and each year thereafter.

Status: Ongoing implementation.

Science Theater Art Recreation (STAR) Education is a 501(c)3 non-profit charitable education company headquartered in Southern California with a second location in Rocklin. STAR partners with local school districts to provide high quality before- and after-school care on campus, as well as enrichment programs through classroom curricula, field trips, and traveling assemblies. STAR Eco Station, a subsidiary of STAR Education, is an environmental science museum and exotic wildlife rescue facility in Rocklin.

In March 2009, STAR approached the City with an invitation to partner on a Storm Drain Exhibit under development and the associated grand opening event. STAR designed and constructed in the museum a full-size mock-up of an urban stormwater pipe, complete with graphic displays and interactive simulated pollution sources. At one end of the pipe are mountains and at the other end is an ocean. The guided tour through the exhibit provides an excellent synopsis of the "Summit to Sea" concept and how everyone, everywhere, lives in a watershed that needs protection. The City's initial contributions to STAR's program included providing a local watershed map and a household battery recycling collection tube with associated pick-up coordination (See Chapter 2 - Public Participation, BMP item 6.d.). Continuing support includes providing brochures and promotion of the exhibit at the Pollution Prevention and Stormwater Education booth.

On June 5, 2010, STAR hosted the second annual Children's World Ocean Day event, complete with life size whale and educational exhibits and hands on activities promoting watershed and ocean stewardship. The City supported the event through the City Council's waiving of the special event permit fee in 2009, promotion of the event on the City's website, and by providing a Stormwater Education booth at the event. (See Appendix 1-5 of the 2009-2010 Annual Report for a copy of the 2010 Children's World Ocean Day event flyer.)

On June 8, 2011, STAR hosted the third annual Children's World Ocean Day event, which headlined an appearance and speaking presentations by a crew member of the Sea Shepherd, as well educational exhibits and hands on activities promoting watershed and ocean stewardship. The City supported the event through the City Council's waiving of the special event permit fee in 2009, promotion of the event on the City's website, and by providing a Stormwater Education booth at the event. (See Appendix 1-4 for a copy of the online publicity for 2011 Children's World Ocean Day event.)

Goal for 2009-2010: Continue collaboration with STAR ECO Station and explore development of a draft memorandum of understanding (MOU) to define and confirm an ongoing partnership in stormwater public education. Achieved. Through early planning, increase the number of attendees at the World Ocean Day event. Despite efforts, attendance was not as high. Promote the Storm Drain Exhibit at the City's Stormwater Education booth. Achieved. Partner to promote Adopt-An-Inlet program (see Chapter 2 - Public Participation, BMP item 3.b.). Achieved.

Goal for 2010-2011: Continue collaboration with STAR ECO Station. Achieved. Continue development of a draft memorandum of understanding (MOU) to define and confirm an ongoing partnership in watershed health and stormwater education. Not achieved. Work to increase the number of attendees at the World Ocean Day event through better publicity. Achieved. Increase promotion visibility of the Storm Drain Exhibit at the City's Stormwater Education booth and online. Not achieved. Continue partnership to promote Adopt-An-Inlet program (see Chapter 2 - Public Participation, BMP item 3.b.). Achieved.

Goal for 2011-2012: Continue collaboration with STAR ECO Station. Continue development of a draft memorandum of understanding (MOU) to define and confirm an ongoing partnership in watershed health and stormwater education. Work to increase the number of attendees at the World Ocean Day event through better publicity. Increase promotion visibility of the Storm Drain Exhibit at the City's Stormwater Education booth and online. Continue partnership to promote Adopt-An-Inlet program (see Chapter 2 - Public Participation, BMP item 3.b.).

Measurable Goal: Increased attendance at World Ocean Day event; track number of museum visitors, classrooms, and after school programs that experience the Storm Drain Exhibit.

Appropriateness: Partnering with STAR is an excellent method to increase and improve the quality of education and outreach opportunities, particularly to school-age children in Rocklin and surrounding jurisdictions, all of whom share the Dry Creek and Pleasant Grove watersheds. STAR has developed a stormwater and watershed education program in their facility and their curricula; they will reach a very large number of children, as well as some teachers and parents. As budget constraints allow, the City will continue to find ways to actively collaborate with STAR's Storm Drain Exhibit as a way to educate the public about stormwater runoff.

Effectiveness: Approximately 350 adults and children attended the third World Ocean Day Event, most of who also went through the Storm Drain Exhibit. Approximately 250

adults and children attended the second World Ocean Day Event, most of who went through the Storm Drain Exhibit. Since the exhibit opened in June 2009, through promotions, presentations, school assemblies, school field trips, summer and day camps, after school programs, and events, approximately 100,000 visitors and STAR participants have heard about or toured the exhibit have toured the exhibit (through August 31, 2010). Outcome Level 2 - Raising Awareness has been achieved.

6.b. Ongoing collaboration with the Placer County Regional Recycle Group (RRG).

Status: Ongoing implementation.

The RRG is comprised of representatives from member agencies within the Western Placer Waste Management Authority (WPWMA) including Rocklin, Placer County, Auburn Placer Disposal, Loomis, Colfax, Lincoln, Auburn, and Roseville. The RRG is a program developed and implemented through funding from the California Integrated Waste Management Board (CIWMB) Used Oil Recycling Block Grant Program and is supported by the member agencies.

Rocklin staff regularly attends the RRG meetings and collaborates within the group to create and promote waste reduction and recycling public outreach opportunities.

As in the 2009-2010 reporting year, staff continued participation and collaboration with the RRG in many ways beyond attending quarterly meetings.

- Medical Waste and Sharps: included message about proper pharmaceutical disposal at Pollution Prevention and Stormwater Education booth; included message about sharps disposal at booth; sharps clips and syringe disposal containers available at booth and at Corporation Yard; assisted with funds from Department of Conservation grant for sharps bill inserts.
- One Big Bin Promotion: used Department of Conservation grant funds to purchase supplies for button badges and Trash Talker t-shirts as give-aways at the City's booth.

(See Appendix 1-6 of the 2009-2010 Annual Report for a sample of the One Big Bin promotional materials.)

Goal for 2009-2010: Continue collaboration within group. Achieved expanded collaboration. Participate in as many joint events as possible (e.g., Mountain Mandarin Festival in November, 2009 and Placer County Recycles Day in Roseville in October, 2009). Achieved. Continue promoting One Big Bin and proper medical waste disposal programs through the Stormwater Education booth at local events such as Hot Chili, Cool Cars in September, 2009. Achieved; both messages are standard at the City's booth.

Goal for 2010-2011: Continue collaboration with the group. Achieved.

Goal for 2011-2012: Continue collaboration with the group.

Measurable Goal: Number of activities group is participating in and/or collaborating on; number of handouts distributed; and number of visits to the One Big Bin website. Increase in the percentage of Rocklin's recycling and solid waste diversion rates.

Appropriateness: The RRG's goal is to reduce regional solid waste and with a uniform message throughout Western Placer County. The RRG is attempting to stretch diminishing resources among all member agencies by pooling and sharing resources and costs and using them as efficiently and effectively as possible.

Effectiveness: The RRG is currently not collecting data relative to assessing effectiveness of individual promotions or for the general One Big Bin program. The goal is to achieve Outcome Level 3 - Changing Behavior. Outcome Level 2 - Raising Awareness has been achieved.

6.c. Establish Stormwater Education booth to provide outreach at City-sponsored and community events in 2009 and each year thereafter.

Status: Ongoing implementation.

In the 2009-2010 reporting year, the booth was at several local and regional events. The material offered at the booth included: Adopt-and-Acorn; Adopt-an-Inlet; One Big Bin; Scoop the Poop (Bags on Board give away); STAR's Storm Drain Exhibit; Our Water, Our World; and the children's Clean Up the Creek game ("fishing" garbage out of a kiddie pool). In addition, students from a 6th grade Cobblestone Elementary class assisting with staffing the booth. Also at the booth, the City began collecting email addresses to create a listserve for stormwater, pollution prevention, and community service outreach.

In the 2010-2011 reporting year, the booth was at several local and regional events. The material offered at the booth included: Adopt-and-Acorn; Adopt-an-Inlet; One Big Bin; Scoop the Poop (Bags on Board give away); STAR's Storm Drain Exhibit; Our Water, Our World; and the children's Clean Up the Creek game ("fishing" garbage out of a kiddie pool). In addition, a local Girl Scout troop assisted with staffing the booth at one event. Also at the booth, the City continued collecting email addresses to create a listserve for stormwater, pollution prevention, and community service outreach.

See Appendix 1-5 for Pollution Prevention and Stormwater Education Booth Tracking spreadsheet.

Goal for 2009-2010: Continue collaboration with STAR, Rocklin Chamber of Commerce (e.g., Hot Chili Cool Cars in September 2009, Trash Bash in the spring of 2010), Placer County Regional Recycle Group (RRG), Placer Regional Stormwater Coordination Group (PRSCG), and other groups as appropriate to plan community events and to participate individually and/or jointly at events. Achieved. Continue collaboration with Department of General Services to increase the scope of City-sponsored events such

as Creek Week to improve community participation and increase stormwater outreach effectiveness. **In progress.**

Goal for 2010-2011: Continue collaboration with appropriate internal groups, stakeholders, and community partners to ensure maximum outreach. Achieved. Train student and public volunteers to assist with staffing the booth. Minimally Achieved, Continue gathering email addresses to build a listserve. Achieved.

Measurable Goal: Number of events; attendance at events; interest at Stormwater Education booth.

Appropriateness: Participation at community events with a consistent message will increase public awareness.

Effectiveness: In the 2009-2010 reporting year, the booth was at nine events with an estimated attendance of 26,550. In the 2010-2011 reporting year, the booth was at nine events with an estimated total attendance of more than 30,000. The booth frequently has a wait for children to play the Creek Clean Up Game and has high interest levels in Scoop the Poop and acorn adoption (seasonally). Outcome Level 2 - Raising Awareness has been achieved.

6.d. Create new and update existing pollution prevention and stormwater brochures in 2009 and as needed in future.

Status: Ongoing implementation.

In May 2009, five brochures were newly created or updated, including *Pollution Prevention for Residents*, *Household Hazardous Waste*, *Managed Grazing*, *Pet Waste Management*, and *Discharging Pool & Spa Water*. All brochures were formatted for continuity within the Department of General Services and for use as stormwater public outreach materials. The initial printing order was for 1,000 of each brochure (2,000 for *Pet Waste Management*). Three of the brochures (*Pollution Prevention for Residents*, *Household Hazardous Waste*, and *Pet Waste Management*) were printed using funds from the Department of Conservation grant. (See Appendix 1-8 of the 2009-2010 Annual Report for copies of pollution prevention brochures.)

Literature display cases are located at the public counters in General Services, , the Police Department, the Community Development Department, the Sunset Community Center, the Chamber of Commerce's office, and as part of STAR's Storm Drain Exhibit. The brochures are also available at the Stormwater Education booth during events. In addition, brochures are distributed in conjunction with school presentations and as give-aways for community partner-sponsored events such as the Chamber of Commerce's Business Walk and Welcome Back Teachers and the Police Department's National Night Out.

Goal for 2009-2010: Develop an Integrated Pest Management (IPM) brochure to complement the stormwater quality "Basic Message." Achieved, but not printed due to

staff and budget constraints. Maintain adequate supply of all brochures (as funding allows). No re-order needed. Distribute brochures through Rocklin's National Night Out block parties (August 4) and Chamber of Commerce activities such as Business Walk (July 1) and Welcome Teachers Luncheon (August 11). **Achieved.** Revise the current process for distributing the *Discharging Pool & Spa Water* brochure to new and remodeled pool owners through the encroachment permit process, which is administered by the Department of General Services, rather than through the building permit process, to ensure the owners who actually use the pools receive the brochure, instead of the contractors, who build them. **Achieved.**

Goal for 2010-2011: Print the IPM brochure and distribute to brochure holders. Achieved, see Appendix 1-6 for a copy of the IPM brochure. Review content of brochures and update and re-print as necessary. Achieved. Keep brochure holders stocked. Achieved. Continue to use community partners to distribute brochures as appropriate and feasible. Achieved. Add PDF versions of brochures to updated City stormwater webpages. Not achieved due to competing priorities.

Goal for 2011-2012: Review content of brochures and update and re-print as necessary. Keep brochure holders stocked. Continue to use community partners to distribute brochures as appropriate and feasible. Add PDF versions of brochures to updated City stormwater webpages.

Measurable Goal: New IPM brochure printed. The number of brochures that are restocked at various displays throughout the City.

Appropriateness: Distribution with a consistent message at public information points and at community events and activities will increase public awareness of stormwater quality management.

Effectiveness: The goal is to achieve an Outcome Level of 2 - Raising Awareness.

7.a (New) Develop and maintain listserve email list and use it for watershed health and pollution prevention related outreach and education.

Status: Ongoing implementation.

During the 2009-2010 reporting year, through Stormwater Education booth outreach at community events, the City began collecting interested citizen email addresses.

During the 2010-2011 reporting year, the City continued to collect email addresses and provided Trash Talker t-shirts as thank you give aways to those who signed up.

Goal for 2010-2011: Continue building list. Achieved. Use email list for "e-blast" type messages regarding community volunteer and clean up events such as Community Service Day and Clean Up Day; watershed health related events such as acorn harvest time and Creek Week; and general outreach such as bi-annual press releases and reminders about stormwater management BMPs. Minimally Achieved. Prepare and

distribute approximately one e-message per month as time and need dictate. **Minimally achieved:** two e-messages were sent.

Measurable Goal: Number of legitimate emails collected. Number of e-messages sent annually.

Appropriateness: Using electronic media to achieve outreach is very cost and staff-time effective with the potential to reach thousands of Rocklin citizens with various watershed health related information.

Effectiveness: To be determined through assessments such as a survey distributed via the listserve itself. The goal is to achieve an Outcome Level 3 - Changing Behavior. Outcome Level 2 - Raising Awareness has been achieved.

BMP 2 – PET WASTE MANAGEMENT

"Develop pet waste management brochures to be handed out at the City's dog license counter, and install pet waste management signs in parks and neighborhoods."

1.d. Prepare Pet Waste Management brochures to be handed out at the City's dog license counter (currently Police Department) and by Animal Control Officers by September 1, 2004, and each year thereafter.

Status: Ongoing implementation.

The Pet Waste Management brochure was updated in May 2009, together with the other updated brochures on stormwater quality. Two thousand were printed for distribution with dog licenses through Animal Control and at public outreach outlets (see BMP item 6.d. above).

Goal for 2009-2010: Monitor distribution points for replenishing, re-print as necessary and as funding allows. Achieved. Expand distribution points to include local pet stores, veterinarian offices, and other pet related service outlets. Not achieved due to limited staff resources.

Goal for 2010-2011: Monitor distribution points for replenishing, re-print as necessary and as funding allows. **Achieved**. Expand distribution points to include local pet stores, veterinarian offices, and other pet related service outlets. **Not achieved** due to limited staff resources.

Goal for 2011-2012: Monitor distribution points for replenishing, re-print as necessary and as funding allows. As staff resources allow, consider expanding distribution points to include local pet stores, veterinarian offices, and other pet related service outlets.

Measurable Goal: Annually, the number of brochures printed and the number of brochures distributed and replenished at the various displays.

Appropriateness: Consistently repeating the pet waste management message reminds pet owners to be responsible for their pets and that they make a direct difference in the City's stormwater quality and the health of the City's watersheds every time they Scoop the Poop.

Effectiveness: Two thousand brochures were printed in May 2009. In reporting year 2009-2010, approximately 800 were distributed. In reporting year, approximately 1,000 were distributed Outcome Level 2 - Raising Awareness has been achieved.

1.e. / Install Pet Waste Management signs in Parks, Class III bikeways, and Landscape

3.f. Parkways by December 31, 2006.

Status: Ongoing implementation.

In previous reporting years, pet waste signs have been installed in highly visible areas of heavily used trails and parks.

Future Goal: As funding allows in the future, more signs may be purchased and installed throughout the City's parks and trails.

Measurable Goal: Number of signs installed.

Appropriateness: Reducing and hopefully eliminating dog waste contamination from City-owned facilities not only benefits the health of the City's watersheds, it also provides a model for behavior of dog owners when they are not on City-owned property.

Effectiveness: Six signs have been installed. Six more are in storage for future placement. Due to limited staffing, staff has not tracked whether there has been a discernible reduction in pet waste left on or near the trails in the vicinity of the signs. The goal is to achieve an Outcome Level 3 - Changing Behavior.

6.e. Develop and launch Scoop the Poop campaign, utilizing "Bags on Board" Pet Waste Management Promotional Materials.

Status: Initial implementation.

The Scoop the Poop promotion was launched in June 2009. Using Department of Conservation grant funds, 2,400 Bags on Board pet waste disposal canisters were purchased with grant funding from the California Department of Conservation. A local business, Rocklin Family Pet Shop, initially partnered with the City to provide refills for the canisters and fulfilled that commitment for approximately half of the reporting year. The Bags on Board canisters are given to every dog owner in the City who licenses (new or renewal) their dog. In addition, Animal Control Officers, Parks Maintenance, and other General Services staff have supplies to distribute at their discretion to dog owners they encounter in the field. Bags on Board are also available at the Corporation Yard public counter and are one of the most popular give-aways at the Stormwater Education booth.

(See Appendix 1-9 of the 2009-2010 Annual Report for copies of the Scoop the Poop promotional materials.)

Goal for 2009-2010: Through feedback from Animal Control officers and the Police Department licensing data, determine dog owners' response to the promotion and determine whether to continue it in the 2010-2011 fiscal/reporting year as funding allows. Achieved, with very positive feedback. In addition, the Bags on Board are very popular giveaways at the Stormwater Education booth.

Goal for 2010-2011: Continue Scoop the Poop promotion. **Achieved.** As needed, and Department of Conservation funding allows, continue to purchase Bags on Board labeled with City stormwater management message. **Not Achieved**: Inventory did not require replenishing.

Measurable Goal: Number of canisters purchased and distributed.

Appropriateness: This promotion provides dog owners with a way to collect and dispose of their dog's waste and is a tangible reminder that they make a direct difference in the City's stormwater quality and the health of the City's creeks and streams when they Scoop the Poop.

Effectiveness: Two additional shipments of 2,400 Bags on Board were ordered during the 2009-2010 reporting year due to dwindling supplies and popularity of the promotion. The Police Department reports that dog licensing increased approximately 20 percent over 2008-2009 during the current reporting/fiscal year (1,238 in 2008-2009 and 1,535 in 2009-2010) and reports a slight increase in licensing for the 2010-2011 reporting year of 1,556 licenses. Since the Police Department does not track the origin or motivation of licensees, they are unable to attribute this increase in licensing to the Bags on Board campaigning. Nonetheless, anecdotally, the Bags on Board are popular and requested often at the Police counter and at the Stormwater Education booth at events. As staff resources allow, may be determined with online poll, City Survey, or other interactive response method on the website to gauge any increase in stormwater awareness/pet waste awareness. Anecdotally, Outcome Level 3 - Changing Behavior has been achieved.

BMP 3 – VOLUNTEERS

"Identify, recruit, and train volunteers to help implement the educational outreach efforts. Volunteer educators can be used to present educational materials to local businesses, school groups, and neighborhoods. Volunteers can also be used to hand out educational materials at festivals, farmer's markets, and other public events."

3.b. Train volunteer educators by December 31, 2006.

Status: Initial implementation.

In April 2010, at the Placer County Celebrate the Earth Festival in Roseville, several sixth grade students from Cobblestone Elementary assisted with staffing the Stormwater

Education booth. The students provided a total of seven volunteer hours. The class also had their own booth with several watershed related activities including a working watershed/water cycle model. See Appendix 1-10 of the 2009-2010 Annual Report for a flyer of the Cobblestone Celebrate the Earth booth.

At one of the summer 2011 Evening in the Park community concert events, four Girl Scouts volunteered and assisted with the Booth by roaming the event passing out brochures, temporary tattoos, and button badges. The Scouts provided eight volunteer hours.

Goal for 2009-2010: Staff will evaluate whether a formal volunteer program is a cost effective way to increase public outreach and education effectiveness and compliance. Achieved. Rocklin currently does not have a formal volunteer program and for the foreseeable future, will not have resources (funding and staff) to create and coordinate one.

Goal for 2010-2011: Continue to recruit students and expand to scout organizations and other appropriate groups for assistance with the City's education and outreach efforts. Achieved. Include booth staffing, watershed health presentations, and watershed/habitat tours in the Service Learning Watershed Health project list. Achieved.

Goal for 2011-2012: Continue to recruit students and expand to scout organizations and other appropriate groups for assistance with the City's education and outreach efforts.

Measurable Goal: Number of volunteers recruited. Number of volunteer hours.

Appropriateness: Using the public to outreach and educate the public is an effective method to improve the City's ability to reach increasing numbers of the public. In addition, when the watershed health and stormwater quality information comes from peers, the message is more likely to be received and considered. Also, using volunteers has the potential to reduce paid staff time required at community events and the like.

Effectiveness: Outcome Level 2 – Raising Awareness has been achieved.

BMP 4 – STORM DRAIN INLET MARKING

"Establish a program to mark all catch basins and drainage inlets in the City, with appropriate notification that the drain leads directly to the local receiving waters, not a treatment plant. Typical stencils say: 'No Dumping - Flows to Creek'."

2.a. All unmarked storm drain inlets in the City's rights-of-way shall be stenciled or labeled by the end of the permit term.

Status: Ongoing implementation.

In 2007, a Boy Scout den mother approached the Public Works' Inspector about volunteering with the City and began placing storm drain markers in neighborhoods in which drains were not marked. The first year (2007) the troop marked inlets on fifteen

streets, as well as a school parking lot and a bus stop. In May 2009, the troop marked a total of twenty-eight inlets on seven streets.

Since 2007, Public Works has marked inlets in City's rights-of-way and City facilities using the fish and water design marker and kept track of the locations, but not quantity, of inlets marked.



In the 2009-2010 reporting year, a total of 139 inlets were marked by the same Boy Scout den and community volunteers and approximately twenty by Adopt-an-Inlet program participants in several Rocklin neighborhoods. Also, a total of 72 inlets were marked on three RUSD campuses through Service Learning Adopt-an-Inlet projects.

In the 2010-2011 reporting year, a total of 95 inlets were marked by staff and by the Spring View Middle School Cornell Academy students. (See Chapter 2 Public Participation BMP items 3.b and 4.a for additional information.)

Goal for 2009-2010: Promote inlet marking as part of the Adopt-An-Inlet program. **Achieved.** Continue to recruit service groups to mark un-adopted inlets. **Achieved.** Use new storm drain system map to track marked inlets (as constructed or by volunteers) and adopted inlets. **Not achieved.** Set a goal to mark a reasonable number of unmarked inlets during the reporting year. **Achieved** greater than 150 inlets.

Goal for 2010-2011: Continue to promote inlet marking as a stand-alone activity and as part of the Adopt-an-Inlet program. Achieved. Specifically recruit volunteers for inlet marking at annual watershed health and community volunteer events such as Community Service Day and Creek Week. Achieved. Use new storm drain system map to track marked inlets (as constructed or by volunteers) and adopted inlets. Not Achieved: due to lack of staff resources. Set goal to mark 300 unmarked inlets during the reporting year. Not Achieved: due to lack of staff resources.

Goal for 2011-2012: Continue to promote inlet marking as a stand-alone activity and as part of the Adopt-an-Inlet program. Specifically recruit volunteers for inlet marking at annual watershed health and community volunteer events such as Community Service Day and Creek Week. Use new storm drain system map to track marked inlets (as constructed or by volunteers) and adopted inlets. Set goal to mark 150 unmarked inlets during the reporting year.

Measurable Goal: Number of inlets marked in reporting year.

Appropriateness: Prominently marking the inlet itself provides a clear message about pollution and how waterways become polluted by urban runoff and illicit discharges.

Effectiveness: The goal is to achieve an Outcome Level 3 – Changing Behavior. To date, the City has not compared data between locations of marked inlets and locations of illicit discharges to see if there is any correlation between inlet marking and either public awareness or modified behavior (reduction in illicit discharges at marked inlets).

BMP 5 – CREEK IDENTIFICATION PROGRAM

"Develop and implement a creek and creek tributary identification sign program."

3.a./ Develop a creek and creek tributary sign program by December 31, 2006 and install

4.b. signs at each creek, roadway, and bike trail crossing by December 31, 2007.

Status: Ongoing preliminary implementation.

In the 2009-2010 reporting year, Staff continued to research the feasibility of this BMP over the permit term, including the cost to design and purchase signs and sign placement locations. Late in the reporting year, Dry Creek Conservancy (DCC) and the City of Roseville who indicated interest in establishing a regional creek identification program approached staff.

In the 2010-2011 reporting year, Staff completed research and received approval to order and install creek signs for the major creek and tributary crossings at arterial roads throughout the City.

Goal for 2009-2010: Complete research, including developing a design/logo/motif either particular to the City's stormwater program (consistent with other materials) or consistent with regional signage on the same waterways (Placer County and/or Roseville). Not achieved due to staff and budget constraints. Determine if program is feasible given the current City budget situation. Achieved; not possible in the near term.

Goal for 2010-2011: Collaborate with DCC and Roseville to continue explorations into developing a watershed/regional program. Not achieved due to staff and budget constraints; however signs were approved to be ordered with the new fiscal year.

Goal for 2011-2012: Install some or all of the signs. Publish a press release and a City News Item to publicize the installation of the signs.

Measurable Goal: Number of sites identified; number of signs purchased.

Appropriateness: Identifying local waterways and habitats brings attention to Rocklin's watersheds and their health.

Effectiveness: Number of signs installed in reporting year. To be determined with online poll, City Survey, or other interactive response method on the website to gauge any increase in stormwater awareness. The goal is to achieve an Outcome Level 2 - Raising Awareness.

(NEW) BMP 6 – FOSTER REGIONAL COLLABORATION

"Develop relationships and work collaboratively whenever feasible with local and regional stakeholders and other jurisdictions and agencies to increase opportunities for public education and outreach."

For a complete list of Local Partner Outreach activities for the 2009-2010 reporting year, please see Appendix 1-11 of the 2009-2010 Annual Report.

7.b. Develop a collaborative LID grant project under the sponsorship of the American Basin Council of Watersheds (ABCW) to construct LID demonstration projects in Rocklin, Roseville, and Loomis.

Status: Implementation on hold.

Staff worked with the City of Roseville, the Town of Loomis, Dry Creek Conservancy, Rocklin Unified School District, STAR Education, United Natural Foods, Inc, (UNFI) and other stakeholders and contributors to create a LID demonstration and education project for which to apply for several grants. Over just six weeks, the participants developed a project that included the construction of four LID demonstration projects as well as various public education and outreach curriculum, student field trips and public self-guided tours to name a few.

Goal for 2009-2010: Submit grant requests on time in acceptable format. Achieved, but no funding received.

Goal for 2010-2011: Continue to explore other potential funding sources for which the LID demonstration project or a very similar one would fit grant guidelines. Achieved: some of the original staff did have one follow-up meeting and began to re-vamp the project with the aim to find alternate funding.

Goal for 2011-2012: If City and other agency's resources allow, continue to pursue modifying the project and seeking funding sources. It is anticipated that the new general permit requirements will preclude the partners from having any resources to address this BMP.

Measurable Goal: Implementation of Phase I of the grant project including construction of all four sites and implementation of associated public outreach and education.

Appropriateness: Regional and watershed-based collaboration ensures a sharing of very limited resources and a consistent message throughout the watershed. Having LID demonstration projects with associated education and outreach will be a critical method for providing "real-life" feasibility information to homeowners, developers, and consultants.

Effectiveness: To be determined with assessments given through the education component of the project. The goal is to achieve an Outcome Level 3 – Changing Behavior.

7.c. Participate with regional stakeholders to create a Placer Sustainable Business certificate and recognition program.

Status: Ongoing implementation.

During the 2009-2010 reporting year, Staff participated on the Placer Sustainable Business Program task force to develop a program in conjunction with Sacramento Business Environmental Resource Center's (BERC) existing sustainable business certification and recognition program. The task force is lead by the City of Roseville and includes members of Loomis, Auburn, Lincoln staff and representatives of other stakeholders including United Natural Foods, Inc., PG&E, Roseville Chamber of Commerce, Rocklin Area Chamber of Commerce, Loomis Chamber of Commerce, to name a few. Through collaboration with BERC staff the task force created a program that complements and integrates with the existing BERC program. The program includes a list of pollution prevention, stormwater quality, and watershed health actions that businesses may implement to be a better environmental steward and receive recognition through the program. At the time of this report writing, program materials were not finalized and task force members were actively working on obtaining sponsorship support from regional businesses to raise the needed funds to launch the program in the fall of 2010.

The program was launched in early 2011. The City obtained major sponsorship from UNFI. The City actively promoted the program on its website, with a press release, and in flyers at public counters. Two Rocklin businesses were the first in Placer County to participate in the newly launched Placer Green Business Program and the City provided additional promotion publicizing participation of Brower Mechanical, Inc. and ReNwl Systems, Inc.

Goal for 2009-2010: Participate as resources allow to help create the Program. Achieved.

Goal for 2010-2011: Continue to participate as resources allow. Achieved.

Goal for 2011-2012: Continue to participate as resources allow.

Measurable Goal: Implementation of the Program. Increased regional participation over the life of the Program.

Appropriateness: Regional and watershed-based collaboration ensures a sharing of very limited resources and a consistent message throughout the watershed. The business recognition program will provide stakeholders additional outreach and education opportunities on an ongoing basis to promote the program. In addition, the program creates a reward system for behavioral changes of the actions taken by participating businesses to receive the recognition.

Effectiveness: Outcome Level 3 – Changing Behavior has been achieved with two businesses in Rocklin.



Chapter 2. MCM II - Public Participation

NARRATIVE OVERVIEW

The City of Rocklin's public involvement and public participation program meets the requirements of the permit through legally required, formal, and more informal opportunities for citizens and businesses to be involved in matters and activities related to watershed health. As a matter of policy, the City provides ongoing formal opportunities for public participation in land use and development decisions. The City provides written legal notice beyond what is legally required and publishes legal notices for public hearings in the local newspaper for all entitlements, including design reviews and subdivisions, as well as other important actions taken by the City such as General Plan updates. The City provides opportunities for public comment at Council, Planning Commission, Committee, and neighborhood/project workshop meetings. In addition, the City has worked to increase its existing community volunteer program for both organized events and individual work projects.

Policies the City intends to adopt and has adopted in the course of the permit term all allowed for public input. The General Plan Update, for which the City held public workshops, contains policies and action steps that ensure compliance with the provisions of the permit, including Attachment 4. (For information regarding the General Plan Update please see Chapter 5, BMP item 1.a.) The City Council's review of all stormwater management related ordinances were noticed so the public had opportunities to review and comment on them. Ordinance 901, Ordinance of the City Council of the City of Rocklin Adding Chapter 8.30 to the Rocklin Municipal Code Relating to Stormwater Runoff Pollution Control, became effective on November 25, 2005. Ordinance 904, Ordinance of the City Council of the City of Rocklin Adding Chapter 15.28 to the Rocklin Municipal Code Relating to Grading and the Control of Erosion and Sediment in the City of Rocklin, became effective February 10, 2006.

BEST MANAGEMENT PRACTICE (BMP) STATUS

This chapter discusses the BMPs identified in the City's Storm Water Management Plan (SWMP) along with their associated measurable goals.

During the 2008-2009 fiscal/reporting year, the City added several new BMPs not originally included in the SWMP and expanded on BMPs that were included. No new BMPs were added during the 2009-2010 and 2010-2011 reporting years.

The numbering of the individual BMP tasks correspond with their initial year of implementation as they are listed on Table 2-A of the City's SWMP. New BMP tasks added to the City's Stormwater Management Program in permit year 2008-2009 use the same nomenclature, thus are numbered with year six (6).

The status of implementation for each BMP and a summary of how the City complied with each BMP are provided. In addition, the next year's reporting period goal is included here rather than formally updating the City's SWMP. Appendix 2 includes supporting materials for Public Participation BMPs.

This reporting year, the City continued to focus on expanding our Public Participation programs to fully comply with this MCM and to identify and report on activities not reported in previous years' Annual Reports.

BMP 1 – PUBLIC MEETINGS

"Conduct regular annual public meetings with the City Council to report on implementation of the Storm Water Management Plan. Hold public meetings with regulatory agencies and interested stakeholders on the progress of the Storm Water Management Program, the evaluation of existing and development of new BMPs, and activities for the ensuing year. Conduct residential neighborhood meetings to specifically focus on the development of the illicit discharge detection and elimination portion of the Storm Water Management Program."

1.a Update the City Council on SWMP progress at the end of each year during the permit term.

Status: Ongoing modified implementation.

Staff reported to City Council at the Annual Retreat in February 2005.

Goal for 2009-2010: Provide a bi-annual report to the Council for the first and second halves of the reporting/fiscal year on the status of the City's SWMP implementation and compliance. Achieved through staff reports and requests for support of SWMP related programs (Creek Week and RUSD Commendation).

Goal for 2010-2011: Update City Council on progress of the City's Stormwater Management Program based on comments received from the Regional Water Quality Control Board on the Annual Report. **Not achieved** since there were no opportunities to bring SWMP related staff reports to the Council.

Goal for 2011-2012: Create or seize more opportunities to provide Council and Planning Commission reports, especially regarding the new draft permit.

Measurable Goal: New: The number of public meetings where City officials are updated on Stormwater Management Plan progress. (Old: Dates of meetings reports are given.)

Appropriateness: Providing information to the City's elected officials either at a Retreat or in a public meeting regarding ongoing and updated SWMP objectives, compliance with the General Permit, status of the new General Permit, etc. ensures that the Council is educated about the City's stormwater permit, the periodic regulatory changes, and the City's compliance program. Also, any information presented at a Council Meeting is public record and retrievable through the City's online document archive, thus the information would be searchable on the City's website and through outside search engines and available to Rocklin residents online (or through a public records request).

Effectiveness: To be determined. The goal is to achieve an Outcome Level 2 - Raising Awareness.

1.b. Hold at least three public meetings to involve stakeholders in the BMP development process within twelve months of the permit approval date (March 10, 2003). Include City staff, City Council, and Chamber of Commerce officials.

Status: Ongoing modified implementation.

One meeting with the Rocklin Chamber of Commerce was held November 12, 2004, during the development of the BMPs. Currently, stakeholders such as the Chamber of Commerce, Rocklin Unified School District (RUSD), homeowner associations, local businesses (e.g., STAR ECO Station and United Natural Foods, Inc.), as well as local advocacy groups (e.g. Dry Creek Conservancy and Sacramento Tree Foundation) are involved in the ongoing development, modification, and implementation of several Public Education and Outreach and Public Participation BMPs as the City's SWMP evolves.

Goal for 2009-2010: Ongoing collaboration with stakeholders through individual BMP implementation. **Achieved.**

Goal for 2010-2011: Ongoing collaboration with stakeholders through individual BMP implementation. **Achieved**

Goal for 2011-2012: Ongoing collaboration with stakeholders through individual BMP implementation

Measurable Goal: Completion of this activity; number of stakeholder groups involved in collaborative activities that support the City's SWMP.

Appropriateness: Involving stakeholders ensures a broader perspective, more appropriate measures and tasks, and, most importantly, buy-in and support from the stakeholders themselves.

Effectiveness: To be determined. In the current reporting year, staff began tracking community partner collaboration in an effort to quantify and quality these efforts. The goal is to achieve an Outcome Level 2 - Raising Awareness.

1c. Attend at least three neighborhood meetings to involve the residential community in the development of the illicit discharge detection and elimination program within the first two years of the permit approval date (March 10, 2003).

Status: Not implemented.

No neighborhood meetings were scheduled. Residents have had an opportunity to participate in the public discussion and development of the General Plan Update and the Urban Forest Plan. Residents have also had the opportunity to participate in the modifications of projects to achieve water quality goals through the public hearing process for discretionary permitting of development projects.

Goal for 2009-2010: Not applicable.

Goal for 2010-2011: Not applicable.

Goal for 2011-2012: Not applicable.

Measurable Goal: Completion of this BMP and how many of the measurable parameters are formally incorporated into the SWMP.

Appropriateness: Involving residential property owners (i.e. citizens) ensures a broader perspective, more appropriate measures and tasks, and, most importantly, buy-in and support from the citizens themselves.

Effectiveness: Not applicable.

2.a. Prepare public announcements promoting program and public participation beginning January and continuing until the end of the permit term.

Status: Ongoing implementation.

Since the beginning of the permit term, the City's website has been used to publish announcements about volunteer opportunities and citizen participation activities (e.g., Creek Week, Acorn Collecting, Rocklin Clean Up Day, Community Service Day, Universal Waste collection events, etc.).

For details of SWMP publicity on the City's website for the current reporting year, please see individual BMP activities under Chapter 1 Public Outreach and Education and in this chapter and refer to Appendix 1-1 for information on watershed health-related web content for the reporting year.

For details about the watershed health-related volunteer activities that took place this reporting year, see Appendix 2-1.

Goal for 2009-2010: Continue to use website as the most efficient and effective tool to publicize the City's SWMP. **Achieved**.

Goal for 2010-2011: Continue to use website as the most efficient and effective tool to publicize the City's SWMP. **Achieved**.

Goal for 2011-2012: Continue to use website as the most efficient and effective tool to publicize the City's SWMP.

Measurable Goal: Number of articles and news releases published each year of the permit term.

Appropriateness: Public announcements on the City's website are the most efficient and effective method to reach the largest number of Rocklin citizens and businesses.

Effectiveness: See respective BMP activities for documented or desired individual Outcome Levels.

2.b. The City will hold an annual coordination meeting involving co-permittees, regulatory agencies, and interested stakeholders to discuss progress of the stormwater management program and the next year's activities.

Status: Modified ongoing implementation.

Since 2002, the Placer Regional Stormwater Coordination Group (PRSCG) has met quarterly to facilitate communication and coordination between neighboring jurisdictions' stormwater programs, including Lincoln, Loomis, Placer County, Roseville, and Rocklin. Coordination among the group provides for sharing of regulatory updates and other information, as well as pooling resources such as advertising for and participating in training workshops put on by member jurisdictions. In addition, the group is currently reviewing a memorandum of understanding (MOU) that would allow for cost sharing of various types of BMPs and collaboration on related activities.

In October 2009, PRSCG sponsored a regional industry workshop on the new Construction General Permit. Rocklin hosted the workshop and assisted with registration, design of marketing materials, promotion on the City website, and event follow-up. For additional discussion see Chapter 4 Construction Site Stormwater Runoff Control BMP item 1.e and related web content at Appendix 4-3 of the 2009-2010 Annual Report.

Goal for 2009-2010: Continue active participation at meetings and collaboration for sharing of resources. Achieved. Work with the group to prepare the MOU for final review by member jurisdictions during the reporting year. Achieved; MOU not adopted yet.

Goal for 2010-2011: Continue active participation at meetings and collaboration for sharing of resources. Achieved. Work with the group to continue MOU preparation for final review and adoption by member jurisdictions during the reporting year. Not achieved; some progress was made, however the group turned its attention to the new draft permit and the MOU discussion was tabled for the near term.

Goal for 2011-2012: Continue active participation at meetings and collaboration for sharing of resources. Work with the group to continue MOU preparation for final review and adoption by member jurisdictions during the reporting year.

Measurable Goal: Current: Number of meetings Rocklin has participated in; number of regional workshops and other programs the group collaborates on. (Previous: Completion of this BMP, how many stakeholders attend the meeting, and how many of the measurable parameters are formally adopted for the following year.)

Appropriateness: Regional coordination of jurisdictions' efforts for Public Education and Outreach and Public Participation BMPs, along with mandated industry and staff

training is an effective method to maximize resources and provide a regional perspective on stormwater quality management.

Effectiveness: The goal is to achieve an Outcome Level 2 - Raising Awareness.

BMP 2 – WATER QUALITY MAINTENANCE AND MONITORING

"Establish a Water Quality Maintenance and Monitoring Program involving the public. This program may include sponsoring an annual Creek Week, during which time the public would be involved in creek cleanup activities and tree plantings, and establishment of an 'Adopt A Stream' and an 'Adopt An Inlet' program to involve citizens in monitoring discharges into the inlets and creeks, and in measuring the quantity of trash and debris removed."

3.a. Train citizen volunteer watch group(s) to monitor and report water quality data.

Status: Partial implementation - discontinued.

Initial attempts to train volunteers were not very successful. The process is time consuming and expensive while the commitments from volunteers and the reporting consistency are not reliable.

The City does not intend to pursue this BMP for the foreseeable future.

See BMP item 3.b. below for a similar volunteer activity that shows early signs of being successful.

Goal for 2009-2010: Not applicable.

Goal for 2010-2011: Not applicable.

Goal for 2011-2012: Not applicable.

Measurable Goal: Number of volunteers that complete monitor training.

Appropriateness: In theory, a good way to create more community involvement in the principles and practices of the SWMP and gain manpower for implementation of the SWMP. However, the City determined that this task was not an effective BMP.

Effectiveness: Not effective.

3.c. Establish volunteer monitoring stations and monitoring protocol.

Status: Modified ongoing implementation.

The monitoring stations have been established but City staff collects the samples and processes them for analysis and tracking. Staff control over the sampling and processing maintains the chain of custody and ensures the accuracy and consistency of the testing.

Monitoring protocols have been established by the Dry Creek Conservancy. Protocols fall under one of the three categories:

- a. Chemical Analysis
- b. Benthic Macro Invertebrate Diversity
- c. Site Condition Analysis

Please see Chapter 3 – Illicit Discharge Detection and Elimination, BMP item 3.a. for a more detailed discussion of the City's water quality monitoring activities.

In the 2009-2010 reporting year, staff began working with RUSD Service Learning staff to explore the feasibility of a student water quality testing project or ongoing program. The goal was to determine feasibility and possibly establish a pilot program for First Flush 2010.

In May of current reporting year, David Baker, a volunteer with Dry Creek Conservancy, provided water quality testing presentations and hands-on activities to a total of 275 sixth grade students (eleven classes) at four Rocklin elementary schools.

Goal for 2009-2010: Not applicable.

Goal for 2010-2011: Explore and determine feasibility of pilot student water quality testing project for First Flush 2010 and possibly throughout the school year in coordination with RUSD. **Achieved**, but not First Flush. Presentations began in spring 2011.

Goal for 201-2012: Continue to support (e.g. advertise to teachers, provide water samples, participate in presentations) water quality testing programs in Rocklin schools. Explore expansion of program into private schools and public charter schools in Rocklin. Include a survey or other effectiveness assessment tool with the program.

Measurable Goal: (Previous) Number of water quality monitoring stations that are established and the number of citizens that participate in water quality data collection. (New) Number of water quality monitoring stations established. Number of students that participate in the classroom program.

Appropriateness: (Previous) In theory, a good way to create more community involvement in the principles and practices of the SWMP and gain manpower for implementation of the SWMP. However, the City determined that this task was not an effective BMP. (New) Providing school age students with the hands on experience in conjunction with the presentation about the activity they are doing is a good way to create awareness and promote stewardship.

Effectiveness: (Original) Not effective. (Previous) To be determined if modified student pilot project is implemented. (New) To be determined from surveys or other means of collecting feedback. Goal is to achieve Outcome Level 3 - Changing Behavior.

BMP 3 – VOLUNTEERS

"Through public announcements promoting public participation in the SWMP, identify, recruit, and train in proper protocol citizen volunteers to monitor water quality and participate in Creek Week, Adopt a Stream, and Adopt an Inlet programs."

1d. Sponsor a Creek Week event including clean up activities and tree plantings within the City of Rocklin at least once each year of the permit term.

Status: Ongoing implementation.

Since 2003, the City has financially supported and participated in Creek Week, a community-driven public education and volunteer work event organized by the Dry Creek Conservancy (DCC). The surrounding jurisdictions of Roseville, Placer County, Lincoln, and Loomis participate as well, making the week-long event a regional watershed-supporting collection of local public outreach and community events. Recent years' activities in Rocklin include:

- In April 2008, City staff and a total 150 volunteers planted eighty trees at Twin Oaks Community Park and worked in Johnson Springview Park to build a native plant nursery with five raised beds and work bench within a tubular steel enclosure, planted 400-500 native plants, planted six trees, and cleared out a natural spring areas to create the Huff Springs interpretive exhibit.
- On April 18, 2009, City staff and 25 volunteers planted eighteen (18) trees at Lone Tree Neighborhood Park in the Sunset West area of Rocklin.
- In 2010, the City participated with a monetary contribution towards Creek Week and staff time to help the planning committee put together the overall event, but due to budget and staff constraints, was unable to plan or host any volunteer events or other activities. Focus was instead placed on the City's own Community Service Day, scheduled for October 2010.
- In October 2010, Rocklin's Community Service Day was held in conjunction with other Fall Festival events. Joint publicity was provided. See BMP 6.a. for more information.

In 2010 the Creek Week committee decided to begin holding Creek Week in the Fall starting in 2010, since Fall is a better time for volunteer projects due to lower water levels in creeks and successful Autumn planting. The new Fall Festival dates coincided with Rocklin's Community Service Day on October 23, 2010, which allowed for joint publicity and volunteer recruiting.

(See Appendix 1-1 for City web content related to Creek Week/Fall Festival 2010.)

Goal for 2009-2010: Have a more central, organized event "hub" near a Rocklin clean up site that may include festival-like vendors and booths from the community. Not achieved due to budget constraints. Actively promote volunteer participation with information on the City's website and through partnerships with the Chamber, STAR,

RUSD, and local service organizations. **Not achieved** since there were no Rocklin events to promote.

Goal for 2010-2011: Assist DCC and other stakeholders as much as feasible to plan future Creek Week and/or other watershed health and community education and volunteer events (e.g., moving Creek Week to Fall, American Basin Council of Watersheds-sponsored LID Conference, etc.). **Achieved**.

Goal for 2011-2012: Continue to partner with Dry Creek Conservancy and the Fall Festival committee, and other stakeholders to maximize sharing of resources such as publicity, volunteer recruiting, and reciprocal financial and in-kind support.

Measurable Goal: Number of volunteers that attend a Creek Week event and the number of creek miles cleaned up. Number of sites worked on and/or cleaned up; number of trees planted; square yards of mulch spread;

Appropriateness: Creek Week has been the most promoted and most attended volunteer opportunity related to watershed health in the City. The intent is to harness that recognition and the momentum and expand the City's regional participation as well as increase the number of Rocklin participants.

Effectiveness: The City considers that the level of previous years' participation was acceptable. No qualitative or quantitative analysis has been done, other than to track the activities and the number of volunteers. As Staff time allows, future assessments will attempt to qualify the effectiveness of any events. The goal is to achieve an Outcome Level 3 - Changing Behavior.

2.c. Begin measuring the quantity of trash and debris removed by Adopt-A-Stream and/or Adopt-A-Watershed volunteers.

Status: Modified implementation through new BMP item 5.a. (see below).

Because the City has not yet implemented an Adopt-A-Stream or Adopt-A-Watershed program, this BMP has been modified to report the solid waste amounts that Western Placer Waste Management Authority (WPWMA) tracks for their reporting requirements to the Integrated Waste Management Board.

Measurable Goal: Number of volunteers that attend a Creek Week (clean up) event, the number of creek miles that are cleaned up, and the quantity of trash and debris removed by volunteers.

Appropriateness: Not applicable. See 5.a below.

Effectiveness: Not applicable. See 5.a below.

3.b. Develop an "Adopt A Storm Drain Inlet" program by December 31, 2006.

Status: Ongoing implementation.

In June 2009, the Adopt-An-Inlet program had a "soft launch" with sign up sheets available at the Stormwater Education booth at two events. By the close of that reporting year, forms and flyers for the program were ready. (See Appendix 2-1 of the 2009-2010 Annual Report for copies of the Adopt-An-Inlet program materials.)

During the 2009-2010 reporting year, inlets were adopted by one Boy Scout doing an individual badge project and a Scout Troop of four 6^{th} graders.

A total of 82 inlets were adopted by RUSD elementary classrooms on three campuses beginning mid-mark through the 2009-2010 school year. See Appendix 1-4 of the 2009-2010 Annual Report for details about volunteer projects that were undertaken through the RUSD's Service Learning program.

In the current reporting year, the adoption of inlets on the Cobblestone Elementary campus was continued by the new group of sixth graders for the 2010-2011 school year. In addition, Springview Middle School was the first middle school to participate in the City's SWMP. The seventh and eight graders not only adopted all of the campus inlets (approximately 30), they also marked 30 inlets off campus in the neighborhood. See Appendix 2-2 for a photograph of the Spring View students.

Goal for 2009-2010: Recruit "adoptees" (participants in the program) by partnering with STAR Education, the Chamber of Commerce, and RUSD. Achieved. Target potential adoptive groups such as Boy Scouts and Girl Scouts, community service groups, local businesses, local religious groups, and public and private school classrooms. Achieved. Promote program on City website on enhanced stormwater pages, through a City News item, and through a Wet Season Survey on the home page. Not achieved due to staff constraints. Promote program at City's Stormwater Education booth. Achieved. Have 50 storm drain inlets adopted by June 30, 2010. Achieved; a total of 90 inlets adopted during the first year of the program.

Goal for 2010-2011: Recruit "adoptees" (participants in the program) by partnering with STAR Education, the Chamber of Commerce, and RUSD. Achieved. Target potential adoptive groups such as Boy Scouts and Girl Scouts, community service groups, local businesses, local religious groups, and public and private school classrooms. Achieved. Increase promotion of program on City website on enhanced stormwater pages, through a City News item, and through a Survey on the home page. Not achieved due to staff constraints. Promote program at City's Stormwater Education booth. Achieved Have 100 storm drain inlets adopted by June 30, 2011. Not achieved due to lack of staff time to aggressively promote the program.

Goal for 2011-2012: Continue to publicize the program on the website, at the Stormwater Education Booth, and to teachers.

Measurable Goal: Number of inlets adopted in reporting year; number of inlets actively supervised (e.g., cleaned and/or monitored by adopters).

Appropriateness: Garnering Rocklin residents' and businesses knowledge and hands-on support of storm drain operations and maintenance directly affects public awareness and the actual cleanliness of the system.

Effectiveness: Through volunteer reporting and staff monitoring and tracking, over time a trend toward reduced amounts of (and cleaner) runoff is expected. The goal is to achieve an Outcome Level 3 - Changing Behavior.

4.a. Establish and administer a volunteer program for marking storm drain inlets until all inlets in the City are marked.

Status: Ongoing implementation (first reported 2008-2009).

In 2007, a Boy Scout den mother approached the Public Works' Inspector about volunteering with the City and began placing storm drain markers in neighborhoods in which drains were not marked. The first year (2007) the troop marked inlets on fifteen streets, as well as a school parking lot and a bus stop. In May 2009, the troop marked a total of twenty eight inlets on seven streets. In Spring 2009, the troop marked a total of 99 inlets in one neighborhood.

Also in Spring 2009, a local family volunteered and marked 21 inlets, for a grand total of 120 inlets marked in two areas of the City this reporting year. See Appendix 2-1 of the 2009-2010 Annual Report for a spreadsheet of Volunteer Tracking for the 2009-2010 reporting year. In addition, the 90 inlets that were adopted through the Adopt-an-Inlet program (see BMP item 3.b above) were marked if they were not already.

During the current reporting year, a total of 95 City storm drain inlets were marked throughout the City. Staff marked 65 in various neighborhoods and eighteen Spring View Middle School Cornell Academy students marked 30 in a downtown neighborhood adjacent to the school. See Appendix 2-1 for a spreadsheet of Volunteer Tracking for the reporting year. See Appendix 2-2 for a photograph of the Spring View students.

Goal for 2009-2010: For groups and individuals who do not wish to commit to Adopting-An-Inlet (see BMP item 3.d. above), continue to offer the inlet marking project as a less intense volunteer opportunity. **Achieved**.

Goal for 2010-2011: Continue to offer and promote the inlet marking project as a less intense volunteer opportunity as individual and group projects and as part of community volunteer events (e.g., Creek Week and Community Service Day). Achieved.

Goal for 2011-2012: Continue to offer and promote the inlet marking project as a less intense volunteer opportunity as individual and group projects and as part of community volunteer events (e.g., Creek Week and Community Service Day).

Measurable Goal: Number of inlets marked in reporting year.

Appropriateness: Garnering Rocklin residents' knowledge and hands-on support of storm drain maintenance and watershed knowledge directly affects public awareness and the actual cleanliness of the storm drain system. Inlet marking is a lesser commitment than adopting an inlet (see BMP item 3.b. above) and is still an excellent way to achieve both the outreach and education and participation BMPs.

Effectiveness: Outcome Level 2 - Raising Awareness has been achieved.

4.b. (New) Native Oak Woodland Stewardship. (Old) Acorn Gathering and Planting.

Status: Ongoing implementation (first reported 2008-2009).

Since 2006, the Public Works and Parks Departments (reorganized in 2010 to the Department of General Services) have collaborated to conduct volunteer acorn gathering and planting events. Volunteers have planted propagated acorns in open space parcels along Pleasant Grove Creek, Breen Park, Lonetree Park and Johnson Springview Park. There are three native plant nurseries with automatic irrigation and stands or beds where more than 100 saplings and trees are growing. There is room for approximately 3,000 acorns/seedlings between the three nurseries.

During the 2009-2010 reporting year, four RUSD elementary classrooms participated in the new Adopt-an-Acorn program by adopting approximately 100 acorns. The program was rolled out to the RUSD in conjunction with Service Learning and with support from the Sacramento Tree Foundation, who provided literature and support. Approximately 20 acorns sprouted. Due to a fortuitous location, staff was able to work with one teacher to plant her class' three seedlings in a park adjacent to the school to replace mitigation oaks that had died. During the 2010-2011 school year, the City collaborated with two RUSD teachers who had already collected and sprouted acorns in their classrooms. The City provided deep pots and soil for the seedling to be transplanted and donated back to the City's nursery. In addition, acorns were adopted, cared for and then returned to the City's nursery by a local Montessori preschool.

Also during the 2009-2010 permit year, the Parks Department continued an ongoing project to have 4th graders transplant seedlings into 1-, 5-, and 15-gallon pots and plant sprouted acorns in the newly vacated deep pots, thus providing more than 100 volunteer hours in one morning to support the City's oak nursery. The students transplanted more than 100 seedlings and planted more than 300 sprouted acorns. The saplings transplanted by the students replaced inventory that was used to replace mitigation oak trees that had been damaged in open space areas. During the 2010-2011 permit year, this event was rained out twice in March and April, but on the third May date the students were able plant approximately 100 sprouted acorns into deep pots. Also, ten oak seedlings were planted in experimental proprietary, self watering pots.

The remainder of the wintered over sprouted acorns were planted in deep pots and placed in the REI Native Plant Nursery at Johnson-Springview Park by UNFI employees during their Volunteer Work Day in June 2011. See Appendix 2-1 for the Volunteer Tracking Spreadsheet.

Finally, the City continued collaboration with the Sacramento Tree Foundation (STF) and began taking steps to fulfill its Greenprint Initiative commitment. The STF provides educational materials in support of the City's Adopt-an-Acorn program which is distributed to the adopting classrooms. The STF also provided significant support for Community Service Day in October.

Increased oak woodland stewardship is an important component of watershed health. For additional discussion about the City's efforts to preserve native oak trees, please see Appendix 2-3 of the 2009-2010 Annual Report for a description of Rocklin's Urban Forest Plan.

Goal for 2009-2010: Continue collaboration with Parks Department for collection, sharing of nursery space and saplings, and outreach and volunteer opportunities. Achieved. Hold acorn gathering and planting events in late summer and early fall to collect and plant acorns in grow tubes. Achieved without a formal event. Care for saplings and prepare them for planting in City sponsored events such as Creek Week and Community Service Day and in the City's Parks, Facilities, and Public Works projects. Achieved. Actively publicize annual event on Public Works' Events webpage and through partnerships with STAR Education, RUSD, and the Chamber of Commerce. Achieved.

Goal for 2010-2011: Actively promote acorn gathering and acorn adoptions in late Summer and early Fall at the City's Stormwater Education booth, on General Services' Events webpage, and through partnerships with STAR Education, RUSD, and the Chamber of Commerce. Achieved. Target other education and care facilities such as the City's Kids Junction before and after school program, private and charter schools, and local preschools. Achieved. Maintain and prepare seedlings and saplings for planting in City sponsored events such as Creek Week and Community Service Day and in the City's Parks, Facilities, and Public Works projects. Achieved.

Goal for 2011-2012: Actively promote acorn gathering and acorn adoptions in late Summer and early Fall at the City's Stormwater Education booth, on Public Services' webpages, and through partnerships with STAR Education, RUSD, and the Chamber of Commerce. Target other education and care facilities such as the City's Kids Junction before and after school program, private and charter schools, and local preschools. Maintain and prepare seedlings and saplings for planting in City sponsored events such as Community Service Day and in the City's Parks, Facilities, and Public Works projects.

Measurable Goal: Number of acorns collected; number of citizen volunteers participating; number of saplings eventually planted.

Appropriateness: Helping nature re-propagate native oaks from their own acorns helps to ensure the long-term viability of the urban stands of native oaks within the City. Oak trees provide shade, habitat, and relative to stormwater, stabilize soil and improve permeability in Rocklin's rocky soil, which improves ground water filtration and in turn

improves the health of the watershed. From the 2010 acorn harvest well over 500 acorns were collected. Approximately half sprouted and are in the City's nursery.

Effectiveness: Outcome Level 2 - Raising Awareness has been achieved through the breadth of public outreach accompanying harvesting, adoptions, and plantings.

5.a. Implement a pollution prevention/solid waste reduction program. Begin tracking the quantity of solid waste collected and diverted from the landfill through sorting at the Materials Recovery Facility and through resident volunteer collection activities.

Status: Ongoing implementation (first reported 2008-2009).

Since 2007, the City has conducted Universal Waste Collection events and provided Christmas tree pick up and drop off sites to residents and businesses. The universal and E-waste is redirected from the landfill to recyclers who salvage and dispose of the waste properly. Christmas trees are diverted from the landfill and used in the MRF's composting operation.

In the 2008-2009 reporting year, the City sponsored three Universal Waste Collection events on July 19, 2008, October 18, 2008, and January 17, 2009.

The City provides two annual holiday season Christmas tree drop off locations so residents have an easy method to properly discard old trees.

In the 2009-2010 reporting year, the City discontinued sponsoring periodic Universal Waste Collection events due to budget constraints and because Recology Auburn Placer (formerly Auburn Placer Disposal) began offering ongoing curbside universal waste pickup to Rocklin residents free of charge. (See Appendix 2-4 of the 2009-2010 Annual Report for copies of the News Item webpage publicizing Recology's curbside pick up service.) Also, the City publicized three free e-waste and paper shredding events for Placer County residents (see Appendix 1-1 of the 2009-2010 Annual Report for copies of the News Item webpage publicizing the e-waste events.)

In the 2010-2011 reporting year, the City continued to hold Rocklin Clean Up Day, an annual city-wide solid and e-waste collection event in which three locations are provided for residents to drop off large items, appliances and universal waste free of charge. Recology is on site to haul the items to the MRF. A total of 159 tons was collected in 2008; 86 tons in 2009; and 84 tons in 2010. As additional outreach, 300 stormwater information flyers were distributed to the citizens who dropped off waste at one of the three locations to promote other watershed health related events. (See Appendix 2-3 for a copy of the Clean Up Day Watershed flyer.)

WPWMA tracks solid waste amounts diverted from the landfill for their reporting requirements to the Integrated Waste Management Board. See Appendix 2-4 for a spreadsheet of the City's 2010 solid waste collection. One section of the spreadsheet specifically tracks the amounts of waste collected during the City's annual Clean Up Day. The amounts collected for two major community events, Hot Chili Cool Cars and the

Rocklin Jubilee (replaced in 2009 with a privately sponsored event called Celebrate America), are also tracked independently.

Household batteries were collected for the first time in 2008 and collection rates and numbers of tubes continue to increase (please see BMP item 6.d. below).

Measurable Goal: Number of collection dates. Steady or increasing annual amounts of Christmas trees, tires, e-waste, batteries, etc., collected and diverted from the landfill.

Appropriateness: Any activity that raises awareness of and increases public participation in pollution prevention and solid waste reduction would impact stormwater quality if the increased awareness or activity itself serves to reduce or eliminate illegal dumping, or to divert solid waste either from the watershed or from the landfill where it can damage the environment. The City's efforts to encourage residents to voluntarily participate in the collection of e-waste ensures that pollutants do not enter the waterways.

Effectiveness: The City will continue to monitor and analyze the annual collection data from the WPWMA. The City continues to consistently exceed the State mandated minimum diversion rates for the past several years. Outcome Level 4 - Reducing Loads from Sources has been achieved.

6.a. Develop an Adopt-A-Creek/Open Space/Trail program during reporting year 2009-2010. Fold in newly launched Adopt-an-Inlet program. Develop program in coordination with General Service's not-yet-launched Adopt-A-Park program.

Status: Ongoing implementation.

In reporting year 2008-2009, staff conducted preliminary research into other jurisdictions' similar programs (e.g., City of Oakland's Adopt-A-Spot program) and had preliminary discussions with the Parks and Facilities Division to combine/coordinate programs.

In the 2009-2010 reporting year, staff had preliminary discussions with Dry Creek Conservancy and City of Roseville representatives to explore the development of a watershed/regional Adopt-a-Creek program.

Goal for 2009-2010: Continue working with City maintenance divisions to create a combined program and launch it. Recruit "adoptees" (participants in the program) by partnering with STAR ECO Station, the Chamber of Commerce, and RUSD. Target potential adoptive groups such as Boy Scout and Girl Scout troops, community service groups, local businesses, local religious groups, and public and private school classrooms. Promote program on City Website through enhanced stormwater pages and on City webpages, through a City News item, and through a Wet Season Survey on the home page. Promote program at City's Stormwater Education booth. Have five facilities adopted by June 30, 2010. Not achieved due to budget constraints and competing staff priorities.

Goal for 2010-2011: Continue discussions with internal and external partners and stakeholders to explore development of a regional program. Achieved.

Goal for 2011-2012: Continue discussions with internal and external partners and stakeholders to explore development of a regional program, as resources allow.

Measurable Goal: Complete development of program; launch of program; number of facilities adopted.

Appropriateness: Partnerships across jurisdictions and watersheds harness greater resources and ensure consistency in programs across the watershed. Garnering Rocklin and other Placer County residents' knowledge and hands-on or financial support of watershed-related facilities maintenance and watershed knowledge directly affects public awareness and the actual cleanliness of the watershed.

Effectiveness: To be determined. The goal is to achieve an Outcome Level 2 - Raising Awareness.

6.b. Install Wetland Preserve Informational Signs in City-owned open space.

Status: Initial implementation in 2008-2009.

In late 2008, Eagle Scout candidate James Whistler contacted Public Works staff to determine if he could place wildlife wetland habitat signs in City-owned open space to alert and educate the public about local wildlife as an Eagle Scout project. City staff worked with James to identify three locations within the Pleasant Grove watershed to place three Rocklin Wetland Preserve Area signs. The signs include information about how suburban wetlands help with drainage, flood control, and water quality.

In classroom presentations given in association with inlet adoptions and public service announcement projects students have indicated their familiarity with the signs in nearby open space areas.

See Appendix 2-5 of the 2008-2009 Annual Report for photographs of the signs and an aerial map of the sign locations.

Goal for 2009-2010: Facilitate the signs being placed in the approved locations and complete the project. Achieved. The City does not have the funds to continue this project, though it will remain an option for volunteer citizen participation to provide labor and materials for a similar project.

Goal for 2010-2011: Offer this type of project only to very motivated volunteers who will uphold the high production standards of the original project and signs. Achieved.

Goal for 2011-2012: Offer this type of project only to very motivated volunteers who will uphold the high production standards of the original project and signs.

Measurable Goal: Number of signs placed per year.

Appropriateness: This project is aimed at educating residents who use the trails through public open space about the animals and their wetland habitats located within the City. A more intimate awareness of the ecosystem existing "right in their backyard" would hopefully increase residents' desire to care for that ecosystem.

Effectiveness: Outcome Level 2 - Raising Awareness, has been achieved.

6.c. Sponsor an annual Community Service Day.

Status: Ongoing implementation (first reported 2008-2009).

The First Annual Rocklin Community Service Day was held on Saturday, October 11, 2008. More than two hundred oak trees were planted in five Rocklin parks (Johnson-Springview Community Park, Lone Tree Community Park, Mansion Oaks Neighborhood Park, Sonora Neighborhood Park, and Twin Oaks Community Park). These trees will benefit the environment by helping to improve the health of the City's watersheds and air quality, as well as benefit the community by providing shade and adding to the character of the parks. Also, existing native oak trees received new applications of mulch to abate weeds and keep the soil cool.

The Second Annual Rocklin Community Service Day was held on Saturday, October 17, 2009. Approximately 60 volunteers assisted with planting projects. Maple trees were planted at two regional parks - Johnson-Springview and Twin Oaks - to provide additional shade near playing fields. Native plants were planted on a large embankment overlooking Pleasant Grove Creek at Whitney Park to replace non-native landscaping that had been eaten by wildlife.

The Third Annual Community Service Day was held on Saturday, October 23, 2010. Approximately 175 volunteers braved cool, cloudy weather to assist with acorn harvesting, bark spreading, oak tree planting, and Library grounds landscaping.

Official sponsors for Community Service Day 2008 included Auburn Placer Disposal Service, Omni-Means, PG&E, and UNFI (United Natural Foods, Inc.). Official sponsors of Community Service Day 2009 included Psomas, Omni-Means, PG&E, and Teichert. Official sponsors of Community Service Day 2010 included Recology Auburn Placer, Omni-Means, PG&E, and Teichert. See Appendix 2-5 for a copy of the flyer advertising the event. Also see BMP item 1.d., above.

Goal for 2009-2010: Schedule a Second Annual Rocklin Community Service Day. **Achieved.** Include wet season preparation activities and other watershed-related clean up activities in addition to tree planting. Plant other native species; double the number of volunteers; partner with Chamber of Commerce to promote business sponsorship and volunteerism; partner with STAR and RUSD to promote volunteerism. **Not achieved** due to staff constraints to plan and supervise additional activities. Create database of

volunteer contact information for possible future use such as surveys, promotion of volunteer events, etc. **Not achieved** due to staff constraints and competing priorities.

Goal for 2010-2011: Hold Third Annual Rocklin Community Service Day and include watershed-related activities such as storm drain marking, acorn collecting and planting, and creek and open space litter pick up. Achieved. Recruit double the number of volunteers through partnerships with Chamber of Commerce to promote business sponsorship and volunteerism and STAR and RUSD to promote student and family volunteerism. Achieved. From online registration, create database of volunteer contact information for possible future use such as surveys, promotion of volunteer events, etc. Not achieved because the City's web software does not support this programming.

Goal for 2011-2012: Hold Fourth Annual Rocklin Community Service Day and include watershed-related activities such as storm drain marking, acorn harvesting, an oak restoration project, and open space maintenance activities. Recruit the same number of volunteers through partnerships with Dry Creek Conservancy and Sacramento Tree Foundation to promote volunteerism and STAR, RUSD, and Kids' Junction to promote student and family volunteerism. Work with Information Technology Division to explore possibility of creating a database of volunteer contact information from online registrations for possible future use such as surveys, promotion of volunteer events, etc.

Measurable Goal: Number of trees planted; number of volunteers; number of and level of support from local businesses.

Appropriateness: The promotion of volunteer events provides a public education opportunity, even if only a fraction of the target audience actually volunteer. Volunteers will be given some training.

Effectiveness: To be determined. Staff will continue to track participation, types and success of various activities, and amount of corporate sponsorship in 2010 and 2009 for comparison with the first event in 2008. The goal is to achieve an Outcome Level 3 - Changing Behavior.

6.d. Implement a household battery collection recycling program.

Status: Ongoing implementation.

In late September 2008, through a grant from the Saxton Family Foundation, the City launched its consumer battery collection program. Other communities participating in the program include Roseville, Auburn, Loomis, and Granite Bay. The Saxton Foundation provides battery collection tubes and City staff have arranged for the tubes to be prominently placed in high traffic areas throughout Rocklin such as grocery stores, drug stores, K-mart, Radio Shack, and RC Willey. In addition, the City has placed tubes at its own facilities including City Hall, the Administration Building, Sunset Community Center, and the City Corporation Yard office. As part of the City's partnership with STAR ECO Station's stormwater education efforts, a collection tube was placed in the Museum concurrent with the opening of their Storm Drain Exhibit in June 2009. Rocklin

citizens and businesses may simply drop their used batteries in the collection tubes when running other errands. The City has partnered with Recology Auburn Placer, the City's solid waste hauler, who collects the batteries from the tubes and transports them to the Western Placer Waste Management Authority's (WPWMA) Materials Recovery Facility (MRF). See Appendix 2-9 of the 2009-2010 Annual Report for a copy of the City News Item promoting the program and the City's webpage with battery collection information.

During the 2009-2010 reporting year, the City received approval from RUSD to place an additional 19 collection tubes on campuses and at operational facilities and from Recology to pick up from these additional locations. Staff was unable to complete research and obtain funding for the additional tubes. In addition, two RUSD teachers expressed interest in a program to augment their Service Learning curriculum.

During the current reporting year, Recology agreed to underwrite the expanded collection program by providing an in-kind donation of collection containers. The expanded collection program is set to launch during the first half of the 2011-2012 school year with seven teachers already committed to being the campus sponsors for the program.

Goal for 2009-2010: Maintain successful program. Achieved. Do additional (annual or more frequent) promotions to remind residents and businesses. Achieved. Explore adding tubes at middle and high schools for kids and the campus to collect batteries used in personal electronic devices and school equipment. Achieved.

Goal for 2010-2011: Maintain successful program. Achieved.

Goal for 2011-2012: Maintain successful program through periodic outreach. Launch expanded RUSD program. Target for inclusion in the expanded program private and public charter schools that may also wish to participate.

Measurable Goal: Weight of batteries collected.

Appropriateness: The removal of household batteries as litter and from the solid waste stream ensures a healthier watershed. Including school children in the collection and education process ensures a greater number of households participate in battery recycling.

Effectiveness: WPWMA reported that the City collected 0.81 tons (approximately 1,620 pounds) of batteries for calendar year 2008. That averages out to over 506 pounds of batteries per month collected in the first three months of the program.

As of June 30, 2009, the City had collected 0.862 tons (approximately 1,724 pounds) of batteries. That averages out to over 287 pounds of batteries per month collected in the first half of the calendar year.

During reporting year 2009-2010, the City was credited with collecting 2.43 tons (4,856 pounds) of batteries. That averages out to over 404.6 pounds of batteries per month collected. (See Appendix 2-9 of the 2009-2010 Annual Report for the battery collection spreadsheet excerpted from Recology's data documenting Rocklin collection data for the reporting year.)

During reporting year 2010-2011, the City was credited with collecting 2.50 tons (5,000 pounds) of batteries. That averages out to over 417 pounds of batteries per month collected. Current reporting year spreadsheet is available upon request.

Based on the number of batteries collected, and thus not polluting, going into the landfill or dumped illegally, it appears that an Outcome Level 3 - Changing Behavior continues to have been achieved with a growing portion of the Rocklin population.

6.e. Inclusion of litter pick up requirement in all organized sports park facilities use contracts.

Status: Ongoing implementation (first reported 2008-2009).

For the past several years, the Recreation Division has included a requirement for litter pick up in all of its "Use" contracts for organized sports. The organizations include Tri-City Softball at Johnson-Springview Park, Little League at Twin Oaks, Girls Fast Pitch Softball at Lonetree Park, Pony Baseball at Whitney Park, a soccer club at eight parks throughout the City, and the disc golf club at Johnson-Springview Park. All together, these organizations encompass several thousand players, coaches, supporters, and family members, all of whom are responsible through the "Use" contracts for picking up after each event.

Goal for 2009-2010: Maintain successful program. Achieved. Consider preparing a thank you and "did you know" flyer to further educate the sports participants about the role they are playing in helping to keep Rocklin's watershed healthy. Not achieved due to staff constraints and competing priorities.

Goal for 2010-2011: Maintain successful program. Achieved. Consider preparing a thank you and "did you know" web-based information to educate sports participants about the role they are playing in helping to keep Rocklin's watershed healthy. Not achieved due to staff constraints and competing priorities.

Goal for 2011-2012: Maintain successful program. Consider preparing a thank you and "did you know" web-based information to educate sports participants about the role they are playing in helping to keep Rocklin's watershed healthy.

Measurable Goal: Every park facility "Use" contract will have the litter pick-up requirement.

Appropriateness: The responsibility for self-policing litter pick up ensures that litter does not end up in City creeks as pollution. Making the participants accountable for litter pick up teaches good habits to not litter and to pick it up no matter who may have dropped it. Over many years, successive groups of youth will be taught these good habits which will hopefully stay with them throughout their lifetime.

Effectiveness: The organizations are self-policing and are responsible for clean up which City staff no longer has to perform. Parks facilities are kept virtually litter free by the organizations using them. Outcome Level 3 - Changing Behavior, has been achieved.

6.f. Provide Rocklin Unified School District teachers with Service Learning opportunities for their classes.

Status: Ongoing implementation.

In Spring of 2009, City staff was contacted by a Rocklin Elementary teacher who wished to do a creek clean up project as part of a watershed protection curriculum and as a Service Learning project. The fourth grade Rocklin Elementary class spent a morning identifying native and non-native plants and animals, journaling their observations, and cleaning a section of Sucker Ravine Creek, a tributary of Secret Ravine Creek in the Dry Creek watershed. The class filled approximately six large garbage bags with litter and debris including cigarette butts, wood construction debris, glass and plastic bottles, paper wrappers, and plastic bottle tops.

With Department of Conservation grant funding uncertain, the City was unable to subsidize the Re-Create program for RUSD as was done in 2008-2009. City staff endeavored to "fill the gap" with other opportunities for environmental stewardship and education. In the current reporting year, Service Learning projects included Adopt-an-Inlet, Adopt-an-Acorn, oak nursery support with seedling transplanting, creek clean-ups, student newspaper articles, and an art contest/public service advertisement project. As a thank you to the Service Learning Coordinator and teachers that supported the City's programs, the City Council officially commended them at a Council meeting in June. Each of the five participating campuses will receive commemorative frames and copies of the City Council's Resolution of Commendation (Appendix 2-10 of the 2009-2010 Annual Report). For details about the Service Learning projects, see Appendix 1-4 of the 2009-2010 Annual Report.

During the 2010-2011 reporting year, the City was again able to use Department of Conservation/ CalRecycle grant funds to provide ReCreate curricula to all third graders in the RUSD. The City matched funds from the RUSD's Service Learning grant. Also, see Chapter 1 - Public Outreach and Education, BMP 3.d.

In June of the current reporting year, the State discontinued the CalServe program which underwrote the Service Learning programs state-wide. Therefore, Service Learning funding was eliminated, as was the District's Coordinator position. The Coordinator was the City's primary conduit for collaboration and contact with teachers for programming.

Goal for 2009-2010: Collaborate further with RUSD's Service Learning coordinator to provide an expanded program and reach greater number of students. **Achieved.** Also, see Chapter 1 - Public Outreach and Education, BMP 3.d.

Goal for 2010-2011: Continue to collaborate with RUSD's Service Learning coordinator to provide an expanded program and reach a greater number of students. Achieved.

Goal for 201-2012: Continue to collaborate with individual teachers to provide ongoing support and programs to reach as many or more students as were reached through Service Learning.

Measurable Goal: Number of activities and projects coordinated through Service Learning for RUSD students.

Appropriateness: Service Learning is a teaching strategy that combines meaningful service with curriculum-based or program-based learning. Students learn and develop through active participation in thoughtfully organized service to the community. Service Learning's goals align with the City's public education and public participation outreach efforts and a partnership will be mutually beneficial to both programs - and more importantly - to the students and the community.

Effectiveness: To be determined as the collaboration continues and as staff resources allow. Teachers or the Service Learning Coordinator will be surveyed after every project to ascertain the effectiveness (and enjoyment!) of the activity, as resources allow. However, unsolicited feedback to date has been positive. The goal is to achieve an Outcome Level 3 - Changing Behavior.



Chapter 3. MCM III - Illicit Discharge Detection and Elimination

NARRATIVE OVERVIEW

The City of Rocklin's illicit discharge detection and elimination program continues to meet the requirements of the permit. "Illicit discharge" refers to discharges to a municipal separate storm sewer that is not composed entirely of stormwater. Examples of direct illicit discharges include a home's sanitary sewer pipe that has been mistakenly connected to the storm sewer system, or a shop floor drain that is connected to the storm sewer, and improper disposal of automobile and household toxics. Examples of indirect illicit discharges would be an old and damaged sanitary sewer line or a failing septic system that are leaking fluids into a cracked storm sewer line.

The City will continue efforts to map the entire city, with the goal of creating a complete GIS database and map of all outfalls and receiving waters that is updated regularly. The updated data is entered into an electronic map using GIS software, and when complete, will be used by City maintenance staff and first responders. This information will help City staff during outfall inspections and first responders in the event of a hazardous material spill.

The ordinance to prohibit illicit discharges and connections to the city storm drain system was passed by the City Council and made effective November 25, 2005. The City continues in its development of outreach materials for the public and of educational/training materials for staff that will enable field crews to identify illicit discharges. Much of the criteria and information can be found on the City's website.

BEST MANAGEMENT PRACTICE (BMP) STATUS

This chapter discusses the BMPs identified in the City's SWMP along with their associated measurable goals. The status of implementation for each BMP and a summary of how the City complied with each BMP are provided. This reporting year, no Appendices are included for Chapter 3.

The numbering of the individual BMP tasks correspond with their initial year of implementation as they are listed on Table 3-A of the City's SWMP.

BMP 1 – STORM SEWER LOCATION MAP

"Develop a storm sewer location map showing the number, location, and relationship of the major components of the City's storm drain system, including all out falls and the names of all receiving waters. This map is an analytical tool for identifying pollutant sources and prioritizing opportunities for water quality improvements (both structural and non-structural measures) in a geographical manner."

1.a. Complete a citywide storm sewer map of all outfalls and the names of all receiving waters by December 31, 2003, and update each year thereafter.

Status: Ongoing modified implementation.

Since March 2008, staff and a volunteer from the community have been working to create an accurate, scaled GIS/aerial based mapping system of the City's stormwater system. The base map is justified to the state-wide California Coordinated System which is based on the NAD83 geographical coordinate system so that other agencies such as Placer County Water Agency (PCWA) and South Placer Municipal Utility District (SPMUD) can coordinate the maps of their respective infrastructure and vice versa. The mapping includes locations of all manholes, drain inlets, outfalls, and receiving waters. Each facility will be numbered to correspond with a record in the accompanying database. The database is comprised of an inventory of the infrastructure to document the size and type of pipe (plastic, metal, terra cotta, etc.) used throughout the system, and will log the construction date, maintenance, and inspections performed on the various components (inlets, outfalls, pipes, manholes, etc.) of the system. In addition, the database will include the elevations, slopes, and distances of the system's components.

Ongoing work to the stormwater system map last reporting year included the location of manholes as well as the locations of oil and sand traps on private property. The mapping also included locating bridges (i.e. culverts and other types of waterway crossings) greater than twenty feet wide.

The map is also based on the county-wide fire grid system, so that it correlates with the fire hydrant locator map and makes it easy for hazardous materials responders to locate inlets and manholes.

Goal for 2009-2010: Continue to update the map and database to keep information current. Achieved.

Goal for 2010-2011: Continue to update the map and database to keep information current. Achieved.

Goal for 2011-2012: Continue to update the map and database to keep information current.

Measurable Goal: Ongoing maintenance of the storm drain system map.

Appropriateness: Having an accurate map and database of the City's entire stormwater conveyance system will allow maintenance staff to better track maintenance and repair.

Effectiveness: The goal is to achieve an Outcome Level 4 - Reducing Loads from Sources.

1.b. Distribute storm sewer map to emergency responders by December 31, 2003 and updates every year thereafter.

Status: Ongoing implementation.

Since December 2003, emergency responders (e.g., Battalion Chiefs) have carried the outfall map in case of a Hazmat spill. This BMP is still being implemented due to the

ongoing construction in the City. All outfalls have been identified. Sub-drainage areas are now being identified to determine the surface to storm drain inlet to receiving water path.

Goal for 2009-2010: Continue to provide the Fire and Police Departments with the enhanced storm drain system map and database as they are updated (see BMP item 1.a. above). **Achieved.**

Goal for 2010-2011: Continue to provide the Fire and Police Departments with the enhanced storm drain system map and database as they are updated (see BMP item 1.a. above). **Achieved.**

Goal for 2011-2012: Continue to provide the Fire and Police Departments with the enhanced storm drain system map and database as they are updated (see BMP item 1.a. above).

Measurable Goal: Continued updates and distribution of the storm drain map to first responders in the City.

Appropriateness: The ability for emergency responders to know where inlets, man holes, and outfalls are and respond appropriately is crucial during incidents involving hazardous materials so that illicit discharges can be prevented.

Effectiveness: The goal is to achieve an Outcome Level 4 - Reducing Loads from Sources. Reports from staff indicate that the map is an effective resource for first responders. In 2010, only two hazardous materials spills occurred. Both were in parking lots on private property and were handled appropriately and did not result in illicit discharges.

BMP 2 - PUBLIC INVOLVEMENT - STORMWATER HOTLINE

"Establish a Rocklin Stormwater Hotline number that residents can call to receive information about recycling, garden and pesticide waste disposal alternatives, swimming pool draining tips, car washing tips, and other good housekeeping practices, as well as to report illegal discharges and dumping incidents. Information obtained from the hotline may be entered into a database to identify incidents of illicit discharges. In conjunction with this program, brochures may be developed and distributed each year at the annual Rocklin Cleanup Day further informing the public of the hazards associated with illegal discharges and improper disposal, and of the availability of the hotline."

1.c. Stormwater Hotline in place by December 31, 2004. Develop procedures to respond to 100% of the calls received by December 31, 2003, and each year thereafter.

Status: Modified ongoing implementation.

Since March 2005, the online reporting process, known as Access Rocklin, allows residents to send an electronic mail message to staff. The link to Access Rocklin is included throughout the City's website and is at the bottom of all relevant Public Works web pages (approximately twenty). There is also an Environmental FAQ webpage that

provides information about reporting polluters, flooding, and illegal dumping. (See Appendix 3-1 of the 2009-2010 Annual Report for a copy of this webpage.) Also, reports can be called in at the main Public Works number, 916-625-5500.

Staff is trained to respond appropriately to any report, regardless of the reporting method. In the 2008-2009 reporting year, a total of eight reports were received for illegal dumping (five for dumping and three for illicit discharges). In the 2009-2010 reporting year, a total of twelve citizen reports were received and responded to (eight for illegal dumping and four for illegal discharges).

In the current reporting year, a total of seven citizen reports were received and responded to (six for illegal dumping and general trash and debris clean up and one for an illegal discharge).

Goal for 2009-2010: Continue effective reporting process. Achieved.

Goal for 2010-2011: Continue effective reporting process. Achieved.

Goal for 2011-2012: Continue effective reporting process.

Measurable Goal: New in 08-09: Number of illicit discharges reported either on the main Public Works number or through Access Rocklin online. (Previous: Establishment of the stormwater hotline and staff response to each call. All calls will be categorized and response documented. Advertising the hotline will improve public involvement and will serve as an educational tool to inform the public about the hazards of illicit discharges and illegal dumping.)

Appropriateness: The public can be the best resource of "additional eyes" out in the community watching for illicit discharges and dumping. Making it fast, easy - and even anonymous - to report incidences and being responsive helps ensure the public will continue to make reports.

Effectiveness: One hundred percent of all calls and Access Rocklin reports are responded to and acted upon appropriately. The goal is to achieve an Outcome Level 4 - Reducing Loads from Sources.

1.d. Train staff that answer phones to properly direct calls to appropriate staff.

Status: Ongoing implementation.

Staff was initially trained with the installation of the hotline. As new staff has been hired, they have received training for how to respond to "hotline" type calls on the regular business line and from the online Access Rocklin system. Due to staff reassignments in this reporting year, a new administrative support staff member came to General Services and was trained.

Goal for 2009-2010: Continue effective reporting and response process. Achieved.

Goal for 2010-2011: Continue effective reporting and response process. Provide training, updates, and refresher information as needed. **Achieved**

Goal for 2011-2012: Continue effective reporting and response process. Provide training, updates, and refresher information as needed.

Measurable Goal: Number and type of calls received. Identify number of calls that result in investigation of discharge or enforcement action (verbal, written, citation) being taken. All calls will be categorized and responses documented.

Appropriateness: The public can be the best resource of "additional eyes" out in the community watching for illicit discharges and dumping. Making it fast and easy for the public to report incidences and being responsive to reports helps ensure the public will continue to make them.

Effectiveness: All staff responsible for answering phones are trained. Outcome Level 1 - Documenting Activities, has been **achieved**.

2.e. Distribute brochures at the annual Rocklin Clean Up Day to inform the public of hazards associated with illegal discharges and improper disposal of waste.

Status: Modified initial implementation.

Rocklin Clean Up Day is an annual Spring event that provides City residents with free and convenient solid waste disposal by allowing drop-off of non-hazardous and electronic waste at designated locations within the City. At this year's event on April 16, staff gave to each vehicle arriving at drop-off sites an informational flyer to thank residents for participating in Clean Up Day and to inform them of upcoming pollution prevention and watershed health events. The Clean Up Day event is further described in Chapter 2 - Public Participation, BMP item 5.a., and a copy of the flyer is included in Appendix 2-3.

Goal for 2009-2010: Corrected: Work with staff to identify appropriate opportunities to distribute brochures for the Annual Clean Up Day in April, 2010. Achieved. (Previous: Work with maintenance staff to identify appropriate opportunities to distribute brochures for the Second Annual Community Service Day in October, 2009.)

Goal for 2010-2011: Continue to use Clean Up Day as a method to promote pollution prevention and watershed health messages. Achieved.

Goal for 2011-2012: Continue to use Clean Up Day as a method to promote pollution prevention and watershed health messages.

Measurable Goal: Number of personal contacts made each year and number of brochures distributed to residents at each Clean Up Day drop-off site.

Appropriateness: Corrected: Citizens participating in Clean Up Day are considered to be more receptive to the pollution prevention and watershed health messages since they

are actively participating in a pollution prevention event. Providing written materials reinforces the message and provides participants with language they can use when talking to others about their experience and its importance to the community (Previous: Volunteers at Community Service Day are probably more inclined to be receptive to educational materials about the very work they have volunteered to do. Providing written materials reinforces the message and provides volunteers with language they can use when talking to others about their volunteer experience and its importance to the community.)

Effectiveness: The goal is to achieve Outcome Level 2 - Raising Awareness. All 300 flyers were distributed to citizens who participated in Clean Up Day, thus the goal Outcome Level was **achieved**.

BMP 3 – Inspection and Detection

"Train City staff on how to detect and address non-stormwater discharges and institute an inspection program with the goal of inspecting 100% of storm drains outfalls at least once each year for illicit connections and non-stormwater discharges. In addition, for areas in the City known for dumping, conduct inspections at least one time per month."

1.e. For areas in the City known for dumping, conduct inspections at least one time per month.

Status: Ongoing modified implementation.

Due to limited staff time and resources, dumping investigations by inspectors have typically been complaint driven by reporting from the community. Over the permit term beginning in 2003, dumping in remote and vacant locations has decreased by virtue of the increase in development of these properties. The City installed gates on two properties with chronic dumping. One property was the site of proposed development and in 2008 Planning staff used the entitlement process to require the dumping be cleaned up by the property owner as a condition of approval on both a tentative subdivision map and a conditional use permit. Illegal dumping is also addressed by the City's General Services Streets and Facilities maintenance crews, who, if they see a dump site, will clean it up, without a citizen complaint coming in.

Often, dumping incidents are single large items such as sofas or refrigerators or trash dumped on the side of the road or vacant property. These items are collected by City staff and hauled to an approved disposal site.

During the 2009-2010 reporting year, the traditionally chronic dumping sites did not have incidents. During this reporting year, Staff analyzed whether the traditionally chronic sites had continued to have dumping and assessed whether new chronic sites had developed. Staff determined that bi-annual (pre-wet season and pre-dry season) inspections conducted by crews who are working in the vicinity of known dumping sites would provide adequate scrutiny and clean up.

Goal for 2009-2010: Continue to respond to complaints of dumping and clean up sites as they are discovered by City crews. Record and track incidents to monitor for expected declines in occurrences and numbers of sites. **Achieved**.

Goal for 2010-2011: Continue to respond to complaints of dumping and clean up sites as they are discovered by City crews. Record and track incidents to monitor for expected declines in occurrences and numbers of sites. **Achieved**.

Goal for 2011-2012: Continue to respond to complaints of dumping and clean up sites as they are discovered by City crews. Record and track incidents to monitor for expected declines in occurrences and numbers of sites.

Measurable Goal: Reduction in amount of trash collected in known dumping sites; reduction in number of sites being used for dumping.

Appropriateness: Monitoring and removing illegal dumping helps reduce the number of incidences and helps to ensure that dumping does not pollute the City's watershed. Over time, dumping occurrences should continue to decline.

Effectiveness: Staff will continue to monitor the bi-annual inspection schedule and identify if new dumping sites become chronic. Because the City cleans up illegal dumping every time it is reported, Outcome Level 4 - Reducing Loads from Sources, has been achieved.

2.b. Inspect 100% of storm drain outfalls at least once each year for illicit connections and non-stormwater discharges.

Status: Ongoing modified implementation.

Regular, scheduled inspections have been taking place on a rotating basis due to limitations of staff time. The City has one Stormwater Inspector. Currently, outfalls are inspected once every three years.

City maintenance crews do not consistently log or report their incidental inspections and/or clean up activities of outfalls associated with other types of maintenance such as weed abatement, however these inspections occur regularly throughout the year.

Goal for 2009-2010: Continue inspections as scheduled. Achieved.

Goal for 2010-2011: Continue inspections as scheduled. Achieved.

Goal for 2010-2011: Continue inspections as scheduled

Measurable Goal: Number of storm drain outfalls inspected for illicit connections and the type of non-stormwater flows observed.

Appropriateness: The City has not experienced any illicit connections to its storm drain system and is able to track the low number of non-stormwater discharges (illicit and permitted), thus the current schedule of inspections is considered adequate.

Effectiveness: The City continues to inspect the storm drain outfalls to identify any possible illicit connections. To date, none have been discovered. Outcome Level 4 - Reducing Loads from Sources, has been achieved.

2.c. Develop procedures for City staff to address non-stormwater discharges by December 31, 2005, and each year thereafter. Procedures shall include enforcement of violations and a tracking system for inspections and violations.

Status: Ongoing implementation.

This function within General Services overlaps with the Code Compliance activities within the Community Development Department. The Stormwater Inspector and Code Compliance Officer work together when non-authorized discharges occur. Enforcement is provided by the Code Compliance function through a successive enforcement response: verbal warning, written warning, and citation. Within a calendar year, multiple citations for the same code violation incur increasing fines: first is \$100, second is \$200, and third is \$500. Continued violations are referred to the City Attorney's office for further enforcement and possible legal action.

Goal for 2009-2010: Re-evaluate tracking system to ensure it is up-to-date and providing adequate information to support Inspection, Code Compliance, and Administrative staff. Achieved (see BMP item 2.d. below).

Goal for 2010-2011: Re-evaluate tracking system as needed to ensure it is up-to-date and providing adequate information to support Inspection, Code Compliance, and Administrative staff (see BMP item 2.d. below). Achieved (see BMP item 2.d. below)..

Goal for 2011-2012: Re-evaluate tracking system as needed to ensure it is up-to-date and providing adequate information to support Inspection, Code Compliance, and Administrative staff (see BMP item 2.d. below).

Measurable Goal: Completion of procedures. Number of City employees that are trained each year to address non-stormwater discharges. Employees properly following enforcement procedures in the tracking and enforcement of violations.

Appropriateness: Consistent enforcement gives "teeth" to the policy set forth by the Illicit Discharge and Detection Ordinance.

Effectiveness: Procedures are complete. Currently, all employees involved in Code Compliance are trained and properly following the enforcement procedures. Outcome Level 4 - Reducing Loads from Sources, has been achieved through consistent and ongoing inspection and coordinated enforcement.

2.d. Establish a database to identify incidents of illicit discharges. The database will be used in conjunction with the storm drain hotline.

Status: Ongoing Modified Implementation.

In permit year 2008-2009, **five** illicit discharges were reported and investigated by the Stormwater Inspector. One involved landscaping material (dirt) left in the gutter, one involved improper pet waste disposal, one involved a vehicle leaking fuel on the street, and two involved washing out concrete in the storm drain. Two of these reports were phoned in and three were received via Access Rocklin.

In permit year 2009-2010, a total of **nine** illicit discharges were documented. Four illicit discharges were reported through Access Rocklin and an additional five illicit discharges were found by City staff. All were investigated and resolved by the Stormwater Inspector.

In the current reporting year, a total of **seven** illicit discharges were documented. Two illicit discharges were reported through Access Rocklin and an additional five illicit discharges were found by City staff. All were investigated and resolved by the Stormwater Inspector. No enforcement actions were warranted. Copies of illicit discharge complaints and responses are available upon request.

Due to the consistently low number of illicit discharges and to the lack of staff and staff time, the City determined that the current system of documentation and record keeping is adequate. For the foreseeable future, the City does not anticipate needing a database beyond the one associated with the online reporting system, Access Rocklin, to identify and track incidents of illicit discharges.

Goal for 2009-2010: Modified in 2008-2009 reporting year: Maintain records and track incidents of illicit discharges. **Achieved**. (Previous: Not applicable.)

Goal for 2010-2011: Maintain records and track incidents of illicit discharges. Reevaluate tracking system as needed to ensure it is up-to-date and providing adequate information to support Inspection, Code Compliance, and Administrative staff (see BMP item 2.c. below). Achieved.

Goal for 2011-2012: Maintain records and track incidents of illicit discharges. Reevaluate tracking system as needed to ensure it is up-to-date and providing adequate information to support Inspection, Code Compliance, and Administrative staff (see BMP item 2.c. below).

Measurable Goal: Modified in 2009-2010 reporting year: Number and type of reports received by all reporting methods and by City staff. Identify the number of reports that result in investigation of discharge or enforcement actions (verbal, written, citation) being taken.

Appropriateness: Modified in 2009-2010 reporting year: Due to the low number of illicit discharge reports and staff resources, the City determined that the current method

of documentation and record keeping is adequate and does allow staff to track violations, inspections, and Code Compliance actions, analyze any trends, and identify needed modifications to public outreach, education, and participation efforts (see BMP item 2.c. above). (Previous: Creation of a database would allow staff to more easily track violations, inspections, and Code Compliance actions, analyze any trends, and identify needed modifications to public outreach, education, and participation efforts (see BMP item 2.c. above).

Effectiveness: The current tracking system has been deemed adequate. Staff responds appropriately to reports of illicit discharges thus, Outcome Level 4 - Reducing Loads from Sources, has been achieved.

3.a. Evaluate authorized non-stormwater discharges to classify impact(s) at outfalls.

Status: Ongoing Implementation.

Non-chlorinated pool and spa water and private, residential car washing are the major types of authorized discharges in the City. Investigations of possible non-authorized discharges are complaint driven so public awareness is key (see Chapter 1 - Public Education and Outreach, BMP item 6.d., regarding the distribution of brochures on swimming pool water discharge).

In the 2008-2009 permit year, seventeen permanent water quality test stations were established (four in the Pleasant Grove watershed and thirteen in the Dry Creek watershed) to test for the following parameters:

Physical Characteristics	Petroleum	
Temperature	Oil and Grease	
Specific Conductance		
Total Dissolved Solids	Metals (CAM 17 ⁵)	
Hardness	Antimony	Lead
	Arsenic	Mercury
Sediment	Barium	Molybdenum
Turbidity	Beryllium	Nickel
Total Suspended Solids	Cadmium	Selenium
Settleable Solids	Chromium	Silver
	Cobalt	Thallium
Biological Factors	Copper	Vanadium
Nitrate	Zinc	
Nitrite		
Ammonia		
Phosphate		
Biological Oxygen Demand		

Testing has been done as staff time and budget resources have allowed. The cost for various tests on water samples range from \$300 to \$1,200. With seventeen stations, the City does not have staff or budget capacity to conduct unlimited sampling and testing. A schedule of testing times and locations has been established..

See Appendix 3-2 of the 2008-2009 Annual Report for testing data from that reporting year. See Appendix 3-2 of the 2009-2010 Annual Report for copies of testing results from that permit year, a map of test locations A-1, A-2, A-3, PG-1, PG-2 and PG-3, and copies of results for the velocity testing conducted. This permit year's testing results are available upon request. Velocity testing was not conducted during the 2010-2011 reporting year.

Goal for 2009-2010: Continue using existing testing schedule and modify as needed and resources allow. Create a database with baseline data from initial testing to ensure that data can be compared and trends identified and analyzed over longer periods of time. Not achieved. Staffing levels have not permitted statistical analysis of data to establish as baseline for pollutants. However, data continues to be collected and published.

Goal for 2010-2011: Continue using existing testing schedule and modify as needed and resources allow. Achieved. Create a database with baseline data from initial testing to ensure that data can be compared and trends identified and analyzed over longer periods of time. Not achieved. Due to staff resource limitations; staffing levels and turnovers during the permit year have not permitted statistical analysis of data to establish as baseline for pollutants. However, data continues to be collected and published

Goal for 2011-2012: Continue using existing testing schedule and modify as needed and resources allow. Update database with baseline data from initial testing to ensure that data can be compared and trends identified and analyzed over longer periods of time. Begin trend analysis in preparation for anticipated potential increased requirements of the new general permit.

Measurable Goal: Monitoring and education programs for authorized non-stormwater discharges, and ability to classify impacts to receiving waters.

Appropriateness: Testing water quality is single most effective way to determine whether all other BMPs within the SWMP are being effective by reducing pollution in the City's waterways. Testing water quality is also another tool to help identify from where pollution sources are coming and address those sources to eliminate the pollution.

Effectiveness: To be determined once baseline data is entered into a database and subsequent data is added. The goal is to achieve an Outcome Level 4 - Reducing Loads from Sources.

BMP 4 – ILLICIT DISCHARGE ORDINANCE

"Develop, adopt, and implement an illicit discharge ordinance that will, among other things, identify the types of non-stormwater discharges that can and cannot enter the City's storm drain system. Development of the ordinance will include an analysis of common non-storm discharges to determine if they are a significant source of pollution, and then either ban their discharge or require implementation of controls."

1.f. Complete a Draft Illicit Discharge Ordinance to prohibit non-stormwater discharges by December 31, 2003. Ordinance will include provisions for enforcement.

Status: Complete.

Draft Stormwater Runoff Pollution Control Ordinance completed in the Fall of 2005.

Goal for 2009-2010: Not applicable.

Goal for 2010-2011: Not applicable.

Goal for 2011-2012: Not applicable.

Measurable Goal: Completion of draft.

Appropriateness: A stormwater pollution control ordinance is mandated by the Environmental Protection Agency (EPA) and is a required component of the MS4 General Permit to ensure compliance.

Effectiveness: Not applicable.

2.a. Adopt Illicit Discharge Ordinance to prohibit non-stormwater discharges by December 31, 2004. Ordinance will include provisions for enforcement.

Status: Complete.

On October 25, 2005, the Stormwater Runoff Pollution Control Ordinance (Ordinance 901) was adopted as Chapter 8.30 of the Rocklin Municipal Code. The Ordinance became effective on November 25, 2005. Link to Municipal Code from City website: http://www.rocklin.ca.us/government/city_hall/city_clerk/city_municipal_code.asp

Goal for 2009-2010: Not applicable.

Goal for 2010-2011: Not applicable.

Goal for 2011-2012: Not applicable.

Measurable Goal: Adoption of ordinance.

Appropriateness: A stormwater pollution control ordinance is mandated by the Environmental Protection Agency (EPA) and is a required component of the MS4 General Permit to ensure compliance.

Effectiveness: The Ordinance provides Inspectors and Code Compliance Officer with an enforcement tool. Without an enforcement tool, there is little to no deterrent to chronic violators. The goal is to achieve an Outcome Level of 6 - Protecting Receiving Water Quality.



Chapter 4. MCM IV - Construction Site Stormwater Runoff Control

NARRATIVE OVERVIEW

The City's stormwater program has been able to address some of the requirements of the permit through existing construction standards and practices. The City standards are enforced by City staff and site plan and subdivision reviews, which include erosion and sediment control plans. The City inspects construction sites to ensure that effective erosion and sedimentation control is being implemented. A grading ordinance and requirements for construction site operators to control waste was adopted by City Council effective February 10, 2006. Training materials and workshops are being developed by City staff for construction site operators, inspectors, and City maintenance personnel. The adoption of the grading ordinance has helped enforcement efforts on construction projects.

As in the past two reporting years, the City continued to see fewer construction projects commence during the reporting year, with only a few active capital improvement, commercial, and single-family construction sites. The most chronic and frequently sited problems identified by City Inspectors in their regular inspections was the General Construction Permit holder's failure to keep their Storm Water Pollution Prevention Plan (SWPPP) updated, their BMPs installed and/or maintained properly, and their inspections current. In the 2010-2011 reporting year, 193 inspections were conducted with two Notices to Comply and two Stop Work Orders issued; all to the same road construction project owner and all notices were copied to the Regional Board.

Project plans developed during the site plan or subdivision approval process address erosion and sedimentation controls that would be necessary. The City requires developers to use the most current and effective practices available. The City also requires effective erosion and sediment control practices on City projects (road construction, structure construction, park and trail development) as necessary and will continue to use the most current and effective practices that are most appropriate for each project.

During the 2010-2011 reporting year, City staff prepared for the implementation of the New Construction General Permit that went into effect July 1, 2010. Staff prepared and presented an informational memo to management to ensure General Services and Community Development staff is informed about important dates and new requirements. The City helped coordinate, publicize and hosted the Placer Regional Stormwater Coordination Group (PRSCG) Construction General Permit Workshop in October 2009 (see further discussion below under BMP item 1.c). Fifteen Rocklin staff attended representing the Building, Engineering, Planning, and Public Works Divisions. The City also posted information on the Stormwater webpage.

BEST MANAGEMENT PRACTICE (BMP) STATUS

This chapter discusses the BMPs identified in the City's SWMP along with their associated measurable goals. The status of implementation for each BMP and a summary of how the City complied with each BMP are provided. Appendix 4 includes supporting materials for Construction Site Stormwater Runoff Control.

During the 2009-2010 and 2010-2011 reporting years, the City did not add any new BMPs not originally included. The numbering of the individual BMP tasks correspond with their initial year of implementation as they are listed on Table 4-A of the City's SWMP.

BMP 1 – STAFF TRAINING

"Establish annual training programs for all staff involved in both City and private development projects. City staff includes: maintenance employees; plan checkers; and inspectors. The training shall focus on the development, implementation, and contents of Storm Water Pollution Prevention Plans and the implementation and maintenance of BMPs during and after construction."

1.a. Procedures for review of site plans that incorporate water quality impacts have been developed and shall be implemented during the full permit term.

Status: Ongoing modified implementation.

The City requires erosion and sediment control measures (SWPPs) on all project plans. Construction standards also require installation of sand and oil traps on all new construction projects.

Goal for 2009-2010: Continued implementation. Achieved.

Goal for 2010-2011: Continued implementation. Achieved.

Goal for 2011-2012: Continued implementation.

Measurable Goal: Development of procedures to annually train City staff by December 31, 2003.

Appropriateness: Because there has been very little Plan Check staff turnover, annual training has not been necessary. As technology and regulations change, it will be imperative that the City provide timely updates to its staff. Partnering with PRSCG and/or member jurisdictions to provide regional staff-level training opportunities ensures that neighboring agencies are not duplicating efforts and that the information presented is consistent within the region (see BMP item 1.e. below).

Effectiveness: Plan Check staff is fully trained. Outcome Level 4 - Reducing Loads from Sources has been achieved since all new development projects being reviewed are required to comply with current requirements.

1.c. Procedures in place by December 31, 2004 to annually train City staff in development of construction projects. Construction development will include preparation of conditions of approval, plan and specification development, and SWPPP preparation.

Status: Ongoing modified implementation.

Standard conditions of approval are applied to every discretionary entitlement including conditional use permits, design review, and tentative subdivision maps. Conditions of approval require SWPPP's and implementation of effective erosion and sediment control measures on all projects greater than one acre. Planners use a list of standard conditions as a starting point and work with Engineering and Maintenance staff to customize the recommended conditions of approval to fit a particular project.

Goal for 2009-2010: Continued implementation with staff training, as needed. Achieved. The Director of General Services, Chief Building Official, and the Stormwater Coordinator (who is also an Associate Planner) are well-versed in LID concepts and applications and will work with other staff to ensure that knowledge transfer is ongoing. Achieved. Explore working with PRSCG to provide internal (staff) workshops in addition to industry workshops. Achieved through working with American Basin Council of Watersheds (ABCW) to plan the October 2010 LID Conference.

Goal for 2010-2011: Provide staff training, as needed. **Achieved**. Have as many staff as possible attend the ABCW LID Conference in October 2010. **Achieved**.

Goal for 2011-2012: Provide staff training, as needed. Monitor new draft permit language for modified training requirements and begin preparations for anticipated increased requirements.

Measurable Goal: Number of personnel completing the training program.

Appropriateness: Partnering with PRSCG and/or member jurisdictions to provide regional staff-level training opportunities ensures that neighboring agencies are not duplicating efforts and that the information presented is consistent within the region (see BMP item 1.e. below).

Effectiveness: All General Services, Engineering, Building, and Planning staff involved in the early review of proposed development projects has a working understanding of NPDES requirements. Outcome Level 5 - Improving Runoff Quality has been achieved.

7.a. (New in 2009-2010) Educate Planning Commission and City Council about Low Impact Development (LID) concepts and techniques that are required under the City's Stormwater Discharge Permit. (Old) Educate Planning Commission and City Council about Low Impact Development (LID) concepts and techniques so they are prepared to properly evaluate projects that incorporate LID.

Status: Not yet implemented.

In the later half of the 2009-2010 reporting year, staff began developing an LID presentation to give to a joint workshop of Planning Commission and City Council members. Due to scheduling and staff resource constraints, the workshop was delayed into the 2010-2011 reporting year and was subsequently postponed indefinitely from November, 2010, due to competing priorities.

Staff also has and will continue to participate on the ABCW Conference planning committee to continue to develop regional solutions for LID implementation.

Goal for 2010-2011: Present LID design criteria to City Council and Planning Commission members before they attend the LID Conference. Not Achieved due to staff turnover, election year member changes, and competing priorities.

Goal for 2010-2011: Present LID information workshop to City Council and Planning Commission members. Include a discussion about the anticipate requirements of the new general permit.

Measurable Goal: Provide information to decision makers and an opportunity for dialog about how LID would change development and water quality in Rocklin. Develop a menu of regional LID design standards that can be incorporated into new development and redevelopment projects that the decision makers have vetted and find appropriate for Rocklin.

Appropriateness: Partnering with PRSCG and/or member jurisdictions to provide regional staff-level training opportunities ensures that neighboring agencies are not duplicating efforts and that the information presented is consistent within the region (see 1.e. below).

Effectiveness: To be determined after the Workshop through a survey or other communication. The goal is to achieve an Outcome Level 5 - Improving Runoff Quality.

1.d. Training program in place by December 31, 2004 to annually train plan check staff to check structural and non-structural BMPs.

Status: Ongoing modified implementation.

Plan Check staff have been trained. Ongoing training has been deemed unnecessary since there has been no staff turnover during the last four reporting periods.

Goal for 2009-2010: Assess whether refresher training is needed for existing staff that received initial training in 2004 and provide updated training if deemed necessary. **Achieved**.

Goal for 2010-2011: Assess whether refresher training is needed for existing staff that received initial training in 2004 and provide updated training if deemed necessary. Achieved.

Goal for 2011-2012: Assess whether refresher training is needed for existing staff that received initial training in 2004 and provide updated training if deemed necessary. Monitor new draft permit language for modified training requirements and begin preparations for anticipated increased requirements.

Measurable Goal: Number of training sessions offered and the number of personnel trained in plan checking of structural and non-structural BMPs.

Appropriateness: As technology and regulations change, it is imperative that the City provide timely updates to its staff. Partnering with PRSCG and/or member jurisdictions to provide regional staff-level training opportunities ensures that neighboring agencies are not duplicating efforts and that the information presented is consistent within the region (see 1.e. below).

Effectiveness: All Plan Check staff is trained. Through consistent requirement of structural and non-structural BMPs, Outcome Level 5 - Improving Runoff Quality has been achieved.

1.f. Public Works inspectors trained annually to inspect construction BMPs.

Status: Ongoing modified implementation.

Public Works Inspectors have been trained. Ongoing training has been deemed unnecessary since there has been no staff turnover during the last four reporting periods.

Goal for 2009-2010: Assess whether refresher training is needed for existing staff that received initial training prior to the permit being issued. **Achieved**.

Goal for 2010-2011: Assess whether refresher training is needed for existing staff that received initial training prior to the permit being issued. Achieved.

Goal for 2011-2012: Assess whether refresher training is needed for existing staff that received initial training prior to the permit being issued. Monitor new draft permit language for modified training requirements and begin preparations for anticipated increased requirements.

Measurable Goal: Number of personnel completing the training program.

Appropriateness: As technology and regulations change, it is imperative that the City provide timely updates to its staff. Partnering with PRSCG and/or member jurisdictions to provide regional staff-level training opportunities ensures that neighboring agencies are not duplicating efforts and that the information presented is consistent within the region (see 1.e. below).

Effectiveness: All Public Works Inspectors are trained. Through consistent and regular inspections of construction BMPs, Outcome Level 5 - Improving Runoff Quality has been achieved.

1.g. Develop procedures to respond to 100% of the calls received by the Stormwater Hotline identified in Table 3-A by June 30, 2009 and each year thereafter.

Status: Ongoing modified implementation.

All stormwater related calls are routed through the City's web-based program known as Access Rocklin. The system is designed to track all calls, e-mails, and other correspondence until they are resolved and closed. Citizens may directly report stormwater related concerns through Access Rocklin from various webpages including the Homepage and several General Services webpages.

Public Works Inspectors are fully trained to respond to all construction-related reports.

See Appendix 4-2 of the 2009-2010 Annual Report for flowcharts illustrating the processes for reporting and enforcing construction-related discharges.

Goal for 2009-2010: Continue successfully responding to all construction site stormwater related reports through Access Rocklin. Achieved.

Goal for 2010-2011: Continue successfully responding to all construction site stormwater related reports through Access Rocklin. Achieved.

Goal for 2011-2012: Continue successfully responding to all construction site stormwater related reports through Access Rocklin.

Measurable Goal: New: Number of reports received and responded to. (Previous: Number of calls received; number of calls responded to.)

Appropriateness: More people are using web based methods for communication so providing both telephone and online reporting ensures that the public can communicate in their preferred method.

Effectiveness: All Public Works Inspectors are trained to respond to construction site stormwater reports. Through rapid and consistent responses, Outcome Level 4 - Reducing Loads from Sources, has been achieved.

2.c. Plan Checkers will review 80% of the plans for compliance with new procedures identified in 1.d. (2004) and 100% each year thereafter.

Status: Ongoing implementation.

Since 2004, Plan Check staff review 100% of the plans for every development project for compliance with the City's requirements for structural and non-structural BMPs.

Goal for 2009-2010: Continue successful implementation. Achieved.

Goal for 2010-2011: Continue successful implementation. Achieved.

Goal for 2011-2012: Continue successful implementation.

Measurable Goal: Number of plans checked/submitted for compliance with approved BMPs.

Appropriateness: Early detection of construction and post-construction runoff problems is a cost-effective water quality control measure.

Effectiveness: Plan Check staff review plans for every development project for compliance with the City's requirements for structural and non-structural BMPs. Through consistent requirement of structural and non-structural BMPs, Outcome Level 5 - Improving Runoff Quality, has been achieved.

BMP 2 – CONSTRUCTION INDUSTRY TRAINING

"Establish bi-annual training for private industry contractors and engineers as described (above) for City staff."

1.e. Continue to sponsor biannual training for construction industry, City inspection and maintenance staff, and development engineers each year of the permit period.

Status: Ongoing modified implementation.

As a member of Placer Regional Stormwater Coordination Group (PRSCG), the City is working to partner with other organizations to provide industry training. The City helped coordinate, publicize and hosted the PRSCG Construction General Permit Workshop on October 21, 2009, which was attended by nearly 100 local engineers, consultants, and staff from Auburn, Lincoln, Loomis, Placer County, Rocklin Unified School District, Roseville, and Rocklin. See Appendix 4-3 of the 2009-2010 Annual Report for the City's publicity promoting the workshop.

In addition, the City's website was updated to provide information about the New Construction General Permit, including important dates and requirement changes (see Appendix 1-2 of the 2009-2010 Annual Report).

Goal for 2009-2010: Continue to research various methods to provide industry training including collaborating with other organizations. Achieved.

Goal for 2010-2011: As resources allow, continue to research various methods to provide industry training including collaborating with other organizations. Achieved.

Goal for 2011-2012: As resources allow, continue to research various methods to provide industry training including collaborating with other organizations. Monitor new draft permit language for modified training requirements and begin preparations for anticipated increased requirements.

Measurable Goal: Number of personnel completing the trainings. Number of workshops held, number of participants from each identified group.

Appropriateness: As technology and regulations change, it is imperative that the City provide timely updates to the development industry. Partnering with PRSCG and/or member jurisdictions to provide regional training opportunities ensures that neighboring agencies are not duplicating efforts and that the information presented is consistent within the region.

Effectiveness: To be determined via surveys or other assessment method. The goal is to achieve an Outcome Level 4 - Reducing Loads from Sources.

BMP 3 – GRADING AND SEDIMENT CONTROL ORDINANCE AND GUIDELINES

"Develop and adopt a grading and sediment control ordinance and erosion and sediment control guidelines addressing the following principles:

- Use of good site planning
- Minimization of soil movement
- Capture sediment to the greatest extent possible
- Good housekeeping practices
- Minimization of impacts of post-construction stormwater discharges"
- 1.b. Procedures for inspection and enforcement of construction control measures for construction sites greater than 1 acre have been developed and shall continue throughout the permit term. Establish additional criteria to identify high priority sites by December 31, 2004. Visit each construction site at least twice a month, and each high priority site once a week.

Status: Ongoing implementation.

A checklist has been developed for inspectors on construction sites. Inspection areas include erosion and sediment control, constructions entrances, material handling, and good housekeeping. Inspectors use checklist at every inspection and work with Code Compliance staff for enforcement.

Goal for 2009-2010: Continue implementation and visit all construction sites a minimum of one time per week. Achieved.

Goal for 2010-2011: Continue implementation and visit all high-risk construction sites a minimum of one time per week. Stabilized, low-risk construction sites will be inspected on an "as-needed" basis. Achieved.

Goal for 2011-2012: Continue implementation and visit all high-risk construction sites a minimum of one time per week. Stabilized, low-risk construction sites will be inspected on an "as-needed" basis. Monitor new draft permit language for modified inspection requirements and begin preparations for anticipated increased requirements.

Measurable Goal: Number of construction sites complying with the construction site runoff programs.

Appropriateness: Use of a checklist ensures all inspection areas are consistently covered at each inspection and provides documentation for the City and the contractor/developer of areas of concern and/or violations.

Effectiveness: Through consistent inspections and enforcement Outcome Level 4 - Reducing Loads from Sources, has been achieved.

1.h. Draft Grading Ordinance in place by December 31 (2004). Draft grading ordinance will include controls for non-sediment waste discharges. Ordinance will include provisions for enforcement.

Status: Complete.

The Grading and Erosion and Sedimentation Control Ordinance (Ordinance 904) was approved by City Council on December 13, 2005 and went into effect on February 10, 2006. The Grading Ordinance is codified as Chapter 15.28 of the City Code.

Goal for 2009-2010: Not applicable.

Goal for 2010-2011: Not applicable.

Goal for 2011-2012: Not applicable.

Measurable Goal: Completion of draft grading ordinance.

Appropriateness: A grading and erosion control ordinance is mandated by the Environmental Protection Agency (EPA) and is a required component of the MS4 General Permit to ensure compliance.

Effectiveness: Not applicable.

2.a. Adopt Grading Ordinance by December 31 (2005). Ordinance will include provisions for enforcement.

Status: Complete.

The Grading and Erosion and Sedimentation Control Ordinance (Ordinance 904) was approved by City Council on December 13, 2005, and went into effect on February 10, 2006. The Grading Ordinance is codified as Chapter 15.28 of the City Code.

Link to Municipal Code from the City's website: http://www.rocklin.ca.us/government/city_hall/city_clerk/city_municipal_code.asp)

Goal for 2009-2010: Not applicable.

Goal for 2010-2011: Not applicable.

Goal for 2011-2012: Not applicable.

Measurable Goal: Adoption of the grading ordinance.

Appropriateness: A grading and erosion control ordinance is mandated by the Environmental Protection Agency (EPA) and is a required component of the MS4 General Permit to ensure compliance.

Effectiveness: The Ordinance provides Inspectors and Code Compliance Officers with an enforcement tool. Without an enforcement tool, there is little to no deterrent to chronic violators. Enforcement of the Grading Ordinance follows the procedures outlined in Appendix 4-2 of the 2009-2010 Annual Report. The goal is to achieve an Outcome Level of 4 - Reducing Loads from Sources.

2.b. Develop Erosion and Sediment Guidelines for the development/construction community by June 30, 2009. Guidelines will include procedures for construction site operators to control non-sediment waste.

Status: Complete.

Goal for 2009-2010: Continue to ensure compliance through regular inspections and enforcement actions when necessary. Achieved.

Goal for 2010-2011: Continue to ensure compliance through regular inspections and enforcement actions when necessary. Achieved.

Goal for 2011-2012: Continue to ensure compliance through regular inspections and enforcement actions when necessary.

Measurable Goal: All construction projects being covered by either a current, up-to-date SWPPP or controls to reduce stormwater pollution as outlined in the guidelines.

Appropriateness: Guidelines ensure consistent application of inspection procedures on construction projects. Inspection procedures include standardized construction inspection forms used by City inspectors. An example of this form is shown in Appendix 4-4 of the 2009-2010 Annual Report.

Effectiveness: To be determined through feedback from City Inspectors and from the development/construction industry. The goal is to achieve an Outcome Level 4 - Reducing Loads from Sources.

BMP 4 – GOALS

"By year three of the permit term (2006), strive for the following goals:

- 100% compliance with local and SWRCB's construction site runoff control programs.
- 100% compliance with inspection checklists and measurable parameters.
- Zero complaints from the public regarding water quality impacts from construction sites."
- 3.a. Strive for 100 percent compliance with local and SWRCB's construction site runoff control programs.
- 3.c. Strive for full compliance with inspection checklists (i.e. inspection checklists show that all construction sites are implementing BMPs and meeting permit requirements) and measurable parameters.

Status: Ongoing implementation.

The City inspectors adhere to the required inspection schedule and to the required inspection documentation.

In the current reporting year, 193 inspections were conducted. Two Notices to Comply and two Stop Work Orders were issued, all on the same road construction project. (For the 2009-2010 inspection log spreadsheet please see Appendix 4-5 of the 2009-2010 Annual Report and also Appendix 4-4 of the 2009-2010 Annual Report for a sample of an inspection report form.)

Goal for 2009-2010: Continue achieving high percentage of compliance. Achieved.

Goal for 2010-2011: Continue achieving high percentage of compliance. Achieved.

Goal for 2011-2012: Continue achieving high percentage of compliance.

Measurable Goal: Number of construction sites complying with the construction site runoff programs. Number of construction and building sites complying with inspection checklists.

Appropriateness: Project improvements for erosion control are the first line of defense for stormwater management; project improvements for sediment control are the second line of defense. Erosion and sediment control provide the most efficient and effective water quality protection at the source.

Effectiveness: The City has consistently achieved nearly complete compliance with construction site runoff control programs since the permit term began, thus an Outcome Level 4 - Reducing Loads from Sources continues to be achieved.

3.b. Strive for zero complaints from the public regarding hydrological and water quality impacts from construction sites.

Status: Ongoing implementation.

During reporting year 2008-2009, the City received zero complaints from the public regarding construction site runoff. This may be due, in some part, to the decrease in the number of active construction sites caused by the economic slowdown.

During reporting year 2009-2010, the City received zero complaints from the public regarding construction site runoff. However, one citizen report was received about a home builder's equipment leaking oil onto residential streets.

During reporting year 2010-2011, the City received one complaint from the public regarding construction site runoff. The complaint stemmed from a homeowner's (less than one acre) project which did not have any BMPs and was allowing mud to run off into the street. The Stormwater Inspector responded within three working days instructing the contractor to clean the street and place appropriate BMPs on site and re-inspected the next working day, Monday (over a week-end).

Goal for 2009-2010: Continue to ensure, through full compliance as described above in BMP items 3.a./3.c., that no complaints regarding construction site runoff are received. Achieved.

Goal for 2010-2011: Continue to ensure, through full compliance as described above in BMP items 3.a./3.c., that no complaints regarding construction site runoff are received. **Not achieved**, however, the one complaint was a private homeowner of a project less than one acre in size.

Goal for 2011-2012: Continue to ensure, through full compliance as described above in BMP items 3.a./3.c., that no complaints regarding construction site runoff are received.

Measurable Goal: A reduction in the number of construction and building-related complaints regarding water quality.

Appropriateness: The public can be the best resource of "additional eyes" out in the community watching for illicit discharges and dumping. Making it fast and easy to report incidences and being responsive to reports helps ensure the public will continue to make them.

Effectiveness: The City fully achieved this goal, receiving zero complaints for the past several years in a row, thus an Outcome Level 4 - Reducing Loads from Sources, was achieved.



Chapter 5. MCM V - Post Construction Stormwater Management

NARRATIVE OVERVIEW

The City's stormwater management program has addressed many of the requirements of the permit through revised construction standards and by developing conditions of approval that require the new development to annex into a Community Facilities District (CFD) in order to finance the ongoing maintenance of the development. The City has been supporting watershed assessments for various creeks in the Dry Creek watershed. The City, through the subdivision and development improvement plan check process, conducts reviews to make sure permanent stormwater facilities are included in every project, and that easements leading to outfalls are wide enough to provide an area for the inspection and maintenance programs for permanent facilities.

The City of Rocklin is subject to *Attachment 4* (Supplemental Provisions) of the General Permit. Implementation of these provisions includes new design standards, open space conservation, replacement of landscape turf and overhead irrigation with drought resistant vegetation and drip irrigation. The following are items that the City implemented in order to comply with the *Attachment 4* provisions:

- 1. The City requires all new projects to provide detention/retention so post development stormwater runoff rates do not exceed predevelopment runoff flow rates.
- 2. The City requires developers to set aside open space areas and prepare an open space maintenance and operation plan along with a viable financing plan for the operation and maintenance of open space areas.
- 3. In October 2006, the City Council adopted an Urban Forest Plan that identifies activities for a sustainable tree canopy in city parks, street landscapes, and open space areas. The plan also identifies tree species most compatible within Rocklin public and private landscape areas and goals and objectives for native oak tree propagation. The City's oak tree propagation efforts are now a component of the watershed stewardship program.
- 4. The City has taken steps to minimize pollutants of concern. At the beginning of the permit term, the pollutants that staff had identified were associated with the following activities:
 - a. Concrete that was being washed or dumped into storm drains. Concrete pollution was primarily associated with new construction, homeowner remodeling, or swimming pool construction. Public education and construction inspection BMPs have reduced this pollutant of concern.
 - b. Erosion and sediment pollution have been reduced through a combination of outreach, inspection, structural controls and natural vegetative filtration techniques.
 - c. Recent water sampling and benthic macro invertebrate population diversity suggests that water quality impacts in Rocklin are due to sediment loads and nutrient loads. As noted in 4a and 4b above, City staff will rely on education and outreach to the construction and residential community. Staff has established permanent sampling stations within the

- city and at the city boundaries to determine if pollutants are entering the city, or originating within the city. In October 2005, the City Council adopted an illicit discharge and detection ordinance.
- d. Construction related dust is a pollutant of concern. Air borne dust when settled or washed by rain into drainage systems contributes to total suspended solids found in the drainage system. Conditions of approval for all new construction projects and redevelopment projects have been added to projects that require dust control measures such as the covering of loads when transporting materials, and when wind speeds are greater than 25mph, grading and earth-moving operations must cease and dust control measures take precedence on the job site.
- 5. Project plans that require City approval include slope protection, energy dissipaters, and drought tolerant vegetation and/or native grasses to protect manufactured slopes. Projects also must locate pipe outfalls away from the low flow level of creeks. This permits storm runoff to flow over vegetation before entering creeks.
- 6. All new construction within the city requires storm drain stenciling/labels/concrete stamps that state "No Dumping Flows to Creek" or "No Dumping Flows to Wetlands". Older areas of the city are retrofitted with a graphic decal that contains the same message. The decals are attached to curbs immediately adjacent to the storm drain inlets through ongoing volunteer programs (see Chapter 2 Public Participation BMP item 4.a).
- 7. The City' standard conditions of approval require that all commercial trash enclosures shall be enclosed.
- 8. Public Works staff annually inspects sand and oil traps and maintains the traps every two to three years. (See Chapter 6 Pollution Prevention and Good Housekeeping BMPs 1.d. and 2.a.)
- 9. Draft design standards for structural or treatment control BMPs have been developed in partnership with other jurisdictions in the region. Both volumetric treatment and flow-based standards have been developed and will be in place by the end of the current reporting period. Retail gasoline outlets are required to comply with the requirements of *Attachment 4*.
- 10. The City participates in the Placer County Flood Control and Water Conservation District, which was formed to solve flood and water conservation problems in Placer County. In addition, the City has adopted a Flood Hazard Ordinance to restrict or prohibit unsafe land uses in flood-prone areas, to control alteration of natural floodplains, control developments activities that would increase flood danger, and control the diversion of flood waters (Rocklin Municipal Code, Chapter 15, 16).

The City is committed to continuing to implement the requirements of *Attachment 4*. Not all of the Post Construction BMP goals have been met yet. Very little construction of new projects occurred in the City during the past several reporting years. Of those projects started, all required either improvement to an existing stormwater facility or development of new permanent facilities. Since these permanent facilities are so new, having been constructed in only the past four to five years or less, the ultimate effectiveness may not be known for several more years. Similar facilities developed as part of older projects have been working properly. The City will

continue to require developers to use the most current and effective practices available including Low Impact Development techniques and devices when appropriate.

BEST MANAGEMENT PRACTICE (BMP) STATUS

This chapter discusses the BMPs identified in the City's SWMP along with their associated measurable goals. The status of implementation for each BMP and a summary of how the City complied with each BMP are provided. For this reporting year, no new or updated Appendices are included for Chapter 5. See individual BMP discussions for references to previous reports' Appendices.

During the 2009-2010 fiscal/reporting year, the City added one new BMP not originally included in the SWMP or previously added in prior reporting years. During the 2010-2011 reporting year, the City did not add any additional BMPs.

The numbering of the individual BMP tasks correspond with their initial year of implementation as they are listed on Table 5-A of the City's SWMP. New BMP tasks added to the City's SWMP use the same nomenclature, those in permit year 2008-2009 are numbered with year six (6); the one in permit year 2009-2010 is numbered with year seven (7).

BMP 1 - MAINTAIN GENERAL PLAN POLICIES THAT SUPPORT OBJECTIVES OF THE SWMP

"...The City is currently preparing a comprehensive General Plan Update, which includes draft policies addressing stormwater quality protection. As the General Plan Update progresses, policies promoting stormwater management should continue to be developed to address the following:

- Minimize impervious area.
- Control pollutants by eliminating or reducing potential new sources.
- Install treatment controls, as appropriate to the site.
- Participate in the funding of regional/city level BMPs in accordance with a regional/city level plan."

1.a. Develop policies that include structural and/or non-structural BMPs that will be incorporated in the City's General Plan update. Policies will include the following:

- Minimize impervious area.
- Control pollutants by eliminating or reducing potential new sources.
- Install treatment controls, as appropriate to the site.
- Participate in the funding of regional/city level BMPs in accordance with a regional/city level plan.

Status: Ongoing implementation.

The General Plan Update is still underway, as reported the last two reporting years. As of the end of this reporting year, the Administrative Draft Environmental Impact Report (ADEIR) was being reviewed by City staff from all applicable departments and being

prepared for release for a public comment period in late summer. In the last year, staff has focused on completing a Climate Action Plan. The City anticipates that the EIR will be completed by the end of calendar year 2011 and public hearings will be held before the Planning Commission and the City Council to adopt the General Plan Update would occur in the first half of 2012.

The following Draft Flood Policies (as included in the 2008-2009 annual report) are intended to encompass the concepts included in this BMP:

- S-7 To consult with the Placer County Flood Control and Water Conservation District and other appropriate entitles regarding regional approaches for the planning, construction, operation and maintenance of drainage and flood control facilities.
- S-10 To require that new development detain on-site drainage such that the rate of runoff flow is maintained at pre-development levels, except where detention is not recommended in plans and policies adopted by the Placer County Flood Control and Water Conservation District (PCFCWCD), and to require coordination with other projects' master plans to ensure no adverse cumulative effects. In lieu of detention, the City may require retention and/or off-site drainage improvements that are more beneficial to the community's overall drainage system.
- S-12 To require new development to annex into an existing drainage maintenance district where warranted.

In addition, to the above Draft Flood Policies, the General Plan Update contains numerous Draft Policy Action Steps within the Open Space, Conservation and Recreation Element that will create a robust foundation on which to continue to build a strong SWMP. Because the General Plan Update is not yet published, the Policies and Action Steps within each General Plan Element could not be included in this report. Next year's report will contain excerpts of all the applicable Policies and Action Steps.

Goal for 2009-2010: Adopt the General Plan update. Not achieved.

Goal for 2010-2011: Adopt the General Plan update. Implement Action Plan according to timeframe included for each item in the Plan. **Not achieved**.

Goal for 201-2012: Adopt the General Plan update. Implement Action Plan according to timeframe included for each item in the Plan.

Measurable Goal: Number of projects with conditions of approval requiring the implementation of structural and non-structural BMPs.

Appropriateness: The General Plan is one of the City's fundamental policy documents and is the underlying guidance document for all land use within the City. As such, all projects requiring discretionary entitlements must be consistent with it to be supported by staff and approved by Planning Commission and/or City Council. Its language is broad to allow regulating documents such as the Zoning Ordinance, Subdivision Ordinance, and

the Design Guidelines to provide more specific direction on and requirements of individual projects.

Effectiveness: Virtually all development projects requiring discretionary entitlements are reviewed for consistency with General Plan Goals and Policies, as well as for consistency with the Zoning Ordinance, the Subdivision Ordinance, the Grading Ordinance, Design Review Guidelines, and all other applicable regulating documents. Outcome Level 6 - Protecting Receiving Water Quality, has been achieved.

1.c. Develop draft enforcement guidelines to help enforcement personnel. Guidelines will incorporate Illicit Discharge and Detection and Grading Ordinances identified in Tables 3A and 4A.

Status: Completed.

(See additional discussion in Chapter 4 - Construction Site Stormwater Runoff Control, BMP item 2.b.)

Goal for 2009-2010: Not applicable.

Goal for 2010-2011: Not applicable.

Goal for 2011-2012: Not applicable.

Measurable Goal: Completion of draft enforcement guidelines.

Appropriateness: Guidelines involve consistent application of inspection procedures on construction projects. Inspection procedures include standardized construction inspection forms used by City inspectors. An example of the Construction Erosion & Sediment Control Field Inspection form is provided in Appendix 4-4 of the 2009-2010 Annual Report.

Effectiveness: Enforcement guidelines have been adopted. See BMP item 2.c. below.

2.c. Adopt enforcement guidelines developed in BMP item 1.c.

Status: Completed.

(See additional discussion in Chapter 4 - Construction Site Stormwater Runoff Control, BMP item 2.b.)

Goal for 2009-2010: Not applicable.

Goal for 2010-2011: Not applicable

Goal for 2010-2011: Not applicable.

Measurable Goal: Completion of draft enforcement guidelines.

Appropriateness: Guidelines involve consistent application of inspection procedures on construction projects. Inspection procedures include standardized construction inspection forms used by City inspectors. An example of the Construction Erosion & Sediment Control Field Inspection form is provided in Appendix 4-4 of the 2009-2010 Annual Report.

Effectiveness: Enforcement is accomplished through the cooperation and coordination of staff from various departments, including Building Inspectors, Engineering Inspectors, Public Works Inspectors, the Stormwater Inspector, the Code Compliance Officer (Building), Police Code Enforcement. The guidelines, along with ongoing communication, have provided consistent and effective enforcement of construction site stormwater runoff control. Outcome Level 4 - Reducing Loads from Sources, has been achieved.

BMP 2 - PRIVATE DEVELOPMENT DESIGN

"The land use and building permit process provides the City with the opportunity to review new development and redevelopment projects during the planning stage and to direct the design and development in regard to urban runoff issues. To take advantage of this opportunity, zoning ordinance requirements and design review criteria should be reviewed and amended as appropriate to incorporate controls that address runoff quantity and quality. These efforts may include the application of the California Environmental Quality Act (CEQA) to identify and develop appropriate mitigation for project related stormwater impacts, requiring grassed swales or filter strips between impervious surfaces and stormwater inlets, and development of stormwater guidance or design manual that includes standards designed to control runoff impacts."

1.b. Apply the California Environmental Quality Act (CEQA) to identify and mitigate project impacts on stormwater as part of the approval process.

Status: Ongoing implementation.

As part of the approval process for discretionary entitlements such as subdivisions, conditional use permits, and design review, staff analyzes potential stormwater and drainage impacts for each proposed project. Through the environmental review process, staff determines what type of environmental document will meet the CEQA requirements for the project and works with the project applicant to craft mitigation measures that will reduce project impacts to less than significant levels. Mitigation measures are required of the project by the conditions of approval and implementation is ensured by a mitigation monitoring plan.

In recent Environmental Impact Reports for very large commercial projects, the City has used new language that goes beyond the previous typical "obtain a NPDES permit and comply with its conditions." The following new mitigation language ensures long-term maintenance of structural and non-structural BMPs: "Long-term functionality of the

stormwater quality BMPs shall be provided for through a maintenance and inspection program. Prior to issuance of the first occupancy permit, the applicant shall submit to the City of Rocklin Department of Public Works a Maintenance and Monitoring Plan for all stormwater BMPs. The Maintenance and Monitoring Plan shall 1) identify a schedule for the inspection and maintenance of each BMP, 2) identify methods and materials for maintenance of each BMP, 3) and include provision for repair or replacement of BMPs.

See Appendix 5-1 of the 2009-2010 Annual Report for a sample condition of approval relating to water quality and sediment monitoring and remediation.

Goal for 2009-2010: Continue performing environmental review on all discretionary projects and placing appropriate mitigation requirements on each project. Achieved.

Goal for 2010-2011: Continue performing environmental review on all discretionary projects and placing appropriate mitigation requirements on each project. Achieved.

Goal for 2011-2012: Continue performing environmental review on all discretionary projects and placing appropriate mitigation requirements on each project.

Measurable Goal: Number of projects each year that identify and mitigate the water quality impacts under CEQA.

Appropriateness: The California Environmental Quality Act requires the environmental review of a broad range of projects including various types of land use entitlements to ensure that environmental impacts, such as drainage and stormwater quality, are adequately analyzed prior to the approval of a project.

Effectiveness: One hundred percent of the discretionary entitlements approved for development projects during the permit years 2009-2010 and 2010-2011 included conditions of approval to mitigate for impacts on stormwater quality, if necessary. Outcome Level 5 - Improving Runoff Quality has been achieved.

2.a. Reduce directly connected impervious surfaces in new developments and redevelopment projects by requiring that grassed swales or filter strips be incorporated into the project design.

Status: Initial implementation.

Planning and Stormwater staff has collaborated to draft a preliminary 'Pre-Application Meeting Low Impact Development and Stormwater Pre-treatment Information Sheet and Checklist.' The final version of this form will be attached to and become an integral part of the Universal Application Form, which is used for every discretionary entitlement (subdivision, conditional use permit, design review) to submit for review and approval. Future pre-application meetings would include a discussion regarding the City's SWMP and the requirement to at least address the use of low impact development (LID) features and techniques in the proposed development. The checklist was not finalized during the past reporting years, and no applications for new major development projects were

received. Smaller project proponents have been advised that LID techniques and pretreatment on site are highly preferred whenever feasible and new projects are incorporating LID techniques. Planning staff will continue to communicate to potential developers and consultants the City's desire to see LID concepts incorporated into even small new or infill development whenever possible, with the intent that design standards and requirements will be forthcoming in the near future.

(See Appendix 5-2 of the 2009-2010 Annual Report for a draft of the Pre-Application LID Checklist.)

Goal for 2009-2010: Finalize the 'Pre-Application Meeting Low Impact Development and Stormwater Pre-treatment Information Sheet and Checklist.' and include it in the Universal Application Form. Not achieved. Include LID and pre-treatment discussion in every pre-application meeting with potential project applicants, as appropriate. Achieved.

Goal for 2010-2011: Finalize the 'Pre-Application Meeting Low Impact Development and Stormwater Pre-treatment Information Sheet and Checklist.' and include it in the Universal Application Form. Not achieved. Include LID and pre-treatment discussion in every pre-application meeting with potential project applicants, as appropriate. Achieved.

Goal for 2011-2012: Evaluate the draft 'Pre-Application Meeting Low Impact Development and Stormwater Pre-treatment Information Sheet and Checklist.' and modify if needed. Include it in the Universal Application Form. Include LID and pre-treatment discussion in every pre-application meeting with potential project applicants, as appropriate.

Measurable Goal: Number of projects that incorporate natural and man-made grassed swales and filter strips (or other LID features) into the project design.

Appropriateness: The pre-application meeting is the first opportunity during which staff and the prospective developer discuss in a fair amount of detail a proposed project's site or subdivision design, grading and drainage, and architectural design. This meeting is also the first chance to discuss possible mitigations for drainage and stormwater impacts. Providing prospective developers the earliest possible notification that the City has begun requiring LID and pre-treatment techniques helps ensure that these types of features are designed into the project from the outset. Attempting to "retrofit" an already-designed project with LID features is not generally feasible given monetary and site design constraints, and thus far the City's attempts to persuade developers to redesign have not been successful.

Effectiveness: To be determined; the goal is to achieve an Outcome Level 5 - Improving Runoff Quality, through increased use of LID and pre-treatment features in all future new development and with infill and redevelopment projects whenever feasible.

3.b. Develop and/or adopt stormwater design guidelines that include standards designed to control runoff impacts. Building site designs will comply with the criteria specified in the [City Construction Design Standards] manual.

Status: Ongoing implementation.

Since the beginning of the permit term, the City has referred potential developers to the *Start at the Source—Design Guidance Manual for Stormwater Quality Protection*, 1999 Edition by the Bay Area Stormwater Agencies Association. In addition, the City's Construction Design Standards and Standard Conditions of Approval are applied, as appropriate, to every development project within the City.

Standard conditions address stormwater quality and watershed health from numerous areas including landscaping (water conservation), trash enclosures and litter pick-up (pollution prevention), oak tree preservation/mitigation and open space requirements (general watershed health through retention of native species and protection of waterways), to traditional structural BMPs. These conditions of approval are applied on a project-by-project basis to achieve the maximum compliance with *Attachment 4*. The City's standard Engineering drawings and project notes also provide *Attachment 4* compliance. (Please see Appendix 4-1 for a list of standard conditions of approval that are stormwater related and copies of standard Engineering project notes.)

During the 2009-2010 reporting year, Engineering, Building, Public Works, and Planning staff held several task force meetings to review and evaluate (self-audit) the City's ongoing compliance with *Attachment 4* in response to previous comments received from the Regional Board. In addition, the task force began discussions about ways to incorporate Low Impact Development (LID) techniques into the City's development requirements. After completing a straw poll of neighboring jurisdictions and reviewing our requirements and methods of implementation and obtaining compliance, staff concluded that current methods are achieving compliance with *Attachment 4* and decided, due to staff resource constraints, to wait for additional feedback from the Regional Board (on the 2008-2009 Annual Report) before undertaking additional steps.

Also included in the task force's discussions was consideration of adopting or otherwise beginning to use the Sacramento Stormwater Partnership's Stormwater Quality Design Manual for the Sacramento and South Placer Regions. This discussion was also tabled for the near-term due to staff constraints and lack of new development applications coming in, on which new requirements could be applied or at least explored. However, when Planning receives inquiries about new development, the need to incorporate LID techniques is included in the discussion. A few of the inquires about potential projects seemed very receptive to using LID concepts. (See Appendix 4-1 for the City's Sample Construction Design Standards and see Appendix 4-1 of the 2009-2010 Annual Report for Standard Conditions of Approval.)

Goal for 2009-2010: Research and consider joining the Sacramento Stormwater Quality Partnership (SSQP) or begin process of developing stormwater design guidelines for the City; ensure consistency with the City's adopted Design Review Guidelines and, if necessary, begin process of updating Design Review Guidelines to ensure consistency with either City's guidelines or those from SSQP. Achieved.

Goal for 2010-2011: Continue research and consideration of joining the Sacramento Stormwater Quality Partnership (SSQP) or beginning the process of developing stormwater design guidelines for the City; ensure consistency with the City's adopted Design Review Guidelines and, if necessary, begin process of updating Design Review Guidelines to ensure consistency with either City's guidelines or those from SSQP. Not achieved due to Staff loses and competing priorities.

Goal for 2011-2012: Complete research and consideration of joining the Sacramento Stormwater Quality Partnership (SSQP) or beginning the process of developing stormwater design guidelines for the City; ensure consistency with the City's adopted Design Review Guidelines and, if necessary, begin process of updating Design Review Guidelines to ensure consistency with either City's guidelines or those from SSQP.

Measurable Goal: Completion of site design guidelines or manual and the number of new building permits issued each year that incorporate new practices. Completion of draft stormwater design guidelines and adoption of or process to use the SSQP Design Manual.

Appropriateness: Attachment 4 of the City's NPDES General Permit requires the City to "adopt an ordinance or other document to ensure implementation of the Design Standards included herein or a functionally equivalent program..." The ordinance or other document must be adopted and effective prior to the expiration of this General Permit.

Effectiveness: The City's current requirements ensure that *Attachment 4* requirements are being met by all applicable projects. Outcome Level 5 - Improving Runoff Quality, has been achieved.

BMP 3 – MAINTENANCE OF STRUCTURAL CONTROLS

"Most post-construction runoff controls require maintenance and may fail when maintenance is inadequate. A program for the maintenance of structural stormwater controls will be developed to include conducting and maintaining an inventory of all structural runoff controls within the City, and scheduling regular inspections and maintenance of these controls to insure continued efficient operation."

1.d. The City has updated existing construction plans and specifications to include structural controls in new development, which begin in December 2002. Beginning in January 2003 to the end of the permit period, the City will incorporate the new standards in new and redevelopment projects.

Status: Ongoing implementation.

All projects requiring discretionary entitlements are required to incorporate the City's updated standard specifications.

Goal for 2009-2010: Continue successful implementation. Achieved.

Goal for 2010-2011: Continue successful implementation. Achieved.

Goal for 2011-2012: Continue successful implementation.

Measurable Goal: Number of projects incorporating revised construction standards.

Appropriateness: Structural controls are a fundamental component of the City's stormwater management program. Including them in the City's standard specifications ensures that adequate structural controls will be incorporated into every project, as appropriate.

Effectiveness: One hundred percent of projects requiring discretionary entitlements are required to incorporate the City's updated standards, thus Outcome Level 5 - Improving Runoff Quality, has been achieved.

2.b. Adopt Operation & Maintenance (O&M) procedures for maintenance of structural and non-structural stormwater controls by December 31 (2005). The O&M procedures will include, but not be limited to, maintenance procedures for grass swales, sand and oil traps, and detention/sedimentation basins.

Status: Ongoing implementation.

Sand and oil traps are inspected every other year. Some sand and oil that have been indentified as potentially needing additional maintenance are inspected annually.

(See Appendix 5-3 of the 2009-2010 Annual Report for a copy of a Sand and Oil Trap Inspection Checklist and a Storm Drain Map.)

Goal for 2009-2010: Continue inspections and maintenance of all structural and non-structural stormwater controls as described in BMP item 3.a. below. Achieved.

Goal for 2010-2011: Continue inspections and maintenance of all structural and non-structural stormwater controls as described in BMP item 3.a. below. Achieved.

Goal for 2011-2012: Continue inspections and maintenance of all structural and non-structural stormwater controls as described in BMP item 3.a. below.

Measurable Goal: Adoption of O&M procedures; development of an identification and maintenance program for all structural and non-structural runoff controls located within the City; development of inspection procedures for structural controls on private property.

Appropriateness: Regular maintenance of structural controls is necessary to ensure that they continue to function as they were designed to and protect water quality in the City's watersheds.

Effectiveness: Through regular inspections and maintenance of all structural and non-structural stormwater controls Outcome Level 6 - Protecting Receiving Water Quality, has been achieved.

3.a. Conduct two inspections per year, and conduct regular maintenance on City owned structural controls as prescribed in the O&M procedures in BMP item 2.b., for each type of control structure for the remainder of the permit term.

Status: Ongoing modified implementation.

The City began implementation of this BMP in 1997. Bridges and drains are inspected regularly during the rainy season.

(See Appendix 5-4 of the 2009-2010 Annual Report for a sample Illicit Discharge Detection Field Data Sheet inspection report. Copies of inspection reports for the 2010-2011 reporting year are available upon request.).

Goal for 2009-2010: Continued implementation. Achieved.

Goal for 2010-2011: Continued implementation. Achieved.

Goal for 2011-2012: Continued implementation.

Measurable Goal: Maintenance and inspection records will be kept on all structural control appurtenances and included in the annual report to the RWQCB. (Copies of inspection reports for the 2010-2011 reporting year are available upon request.)

Appropriateness: Scheduled inspections and regular maintenance are imperative to keep structural controls functioning properly and removing the maximum possible amount of pollutants from runoff before it reaches open space or receiving waters.

Effectiveness: Through regular inspections and maintenance of all structural stormwater controls, Outcome Level 6 - Protecting Receiving Water Quality has been achieved.

(New) BMP 4 – Implement New Methods to Protect Watersheds by Reducing Quantity and Improving Quality of Urban Runoff

Rocklin's boundaries fall within two watershed areas. To the north is the Pleasant Grove Watershed and to the south is the Dry Creek Watershed. Both of these watershed areas eventually drain into the Sacramento River via drainage canals and on to the Pacific Ocean. The City's watershed management program includes factors that impact water quality such as air, vegetation, biological treatment, public awareness and development of an "institutional memory and awareness" at the staff level. From a geographical perspective, the City's creeks and drainage areas are the low areas where all environmental debris is concentrated. This includes even the airborne particulates trapped by vegetation and washed away by rain. The City is

working to place more emphasis on **preventive** action (e.g., industry workshops and pollution prevention outreach) to reduce the necessity for **corrective** action (e.g., construction inspections and creek clean up projects). To that end, the City is incorporating into its own operations new methods that will improve watershed health, to be a good neighbor, model behavior, set an example, and lead the way.

2.c. Incorporate water conservation into municipal operations as a method for reducing urban runoff.

Status: Ongoing implementation (added as a BMP in 2008-2009 report; previously had been included in annual reports in the narrative section).

In permit year 2004-2005, the City undertook a Landscape Efficiency Project (see article below) with support from Placer County Water Agency (PCWA). It's estimated that since this permit period took effect, between 4 and 5 million gallons have been saved by converting City landscape areas from overhead sprinklers irrigating turf to subterranean drip irrigation that supplies water to drought resistant landscape. By doing this, the City demonstrated to the community that a water efficient garden doesn't have to look like a desert. Also, the City discovered that the trees, which no longer compete with the turf for water and nutrients, are much healthier. This in turn contributes to a healthy urban forest, improved soil conditions, increased natural infiltration, and a healthier watershed.



Goal for 2009-2010: Continue to implement water conservation activities including reviewing municipal operations and looking for additional landscape areas that can be converted to lower-irrigation need plantings. Achieved.

Goal for 2010-2011: Continue to implement water conservation activities including reviewing municipal operations and looking for additional landscape areas that can be converted to lower-irrigation need plantings. Achieved.

Goal for 2011-2012: Continue to implement water conservation activities including reviewing municipal operations and looking for additional landscape areas that can be converted to lower-irrigation need plantings.

Measurable Goal: Number of operations and landscape areas that can be modified to conserve water.

Appropriateness: Water conservation is a component of water quality, watershed protection, and involves all of the General Permit's minimum control measures. Wasted water can show up as urban runoff resulting in non-stormwater related discharges at stormwater outlets.

Effectiveness: Due to continued water conservation and associated lower levels of runoff, Outcome Level 4 - Reducing Loads from Sources has been achieved.

6.a. Incorporate LID features in municipal capital improvement projects whenever feasible. Use these projects as examples of successful implementation of LID techniques within the City.

Status: Ongoing implementation (added in 2008-2009 Annual Report).

During the 2009-2010 permit term, the City initiated the Civic Center Drive project to build a new collector street within the Downtown. Through the same internal review process that private development goes through, Planning, Public Works, and Engineering staff collaborated on a LID design for this new road. The design incorporates a vegetative swale and a natural drainage basin to collect and filter water before it flows into the storm drain system. The landscape design includes native and drought-tolerant plants and incorporates many native oak trees that are to be planted as mitigation for removal of those necessary to build the road. Due to budget constraints, the Civic Center Drive project was shelved until such time as a development project warrants the construction of the road.

During the 2009-2010 reporting year, staff began work designing a second project to incorporate LID techniques. Planning and Engineering staff collaborated on the Finn Hall parking lot upgrade that includes vegetated swales and low water usage plants. Construction was completed in 2011.

During the current permit year, the City began the design of a multi-modal parking lot in the downtown area. Similar to the Finn Hall parking lot project, the multi-modal parking lot design incorporates stormwater planters and vegetated swales. In addition, the landscape is irrigated by a high-efficiency dripline that will minimize water waste by reducing overspray onto impervious surfaces and wind drift.

Goal for 2009-2010: Complete review process for the (Civic Center Drive) project. **Achieved**. Use the road as a model project for private developers who want to see LID principles applied in Rocklin. **Not achieved** due to the project being shelved

Goal for 2010-2011: Complete review process for the Finn Hall project. **Achieved**. When constructed, use City projects as models of LID principles applied in Rocklin for both private developers and residents. **Achieved**.

Goal for 2011-2012: Continue to incorporate LID techniques into City projects as models of LID principles applied in Rocklin for both private developers and residents.

Measurable Goal. Modified: Completion of a project. Number of developers and/or residents referred to the project as examples of LID development.

Appropriateness: The City is taking a lead role by incorporating LID techniques into municipal projects whenever possible to both improve stormwater quality and to demonstrate techniques and show feasibility of techniques used.

Effectiveness: To be determined once a model project is constructed through surveys or other means of assessment. The goal is to achieve both Outcome Level 5 - Improving Runoff Quality and Outcome Level 3 - Changing Behavior.

6.b. Establish and maintain a managed grazing program.

Status: Ongoing implementation (added in 2008-2009 annual report).

In the summer of 2008, the City began laying the groundwork for a managed goat and sheep grazing program on City and privately owned open space through the Open Space Fire Prevention and Vegetation Management Task Force. This program is a proactive approach to watershed protection through fire prevention and vegetation management.

In permit year 2008-2009, the City amended the municipal code to allow grazing livestock within the city limits for the purpose of vegetation management (Ordinance 950.)

In permit year 2009-2010, approximately 140 acres of City-owned open space preserve and 150 acres of private land were grazed beginning in March. The primary purpose of grazing the preserve was to reduce fuel load, thus minimizing the potential for catastrophic damage to the watershed and wildlife habitat should a fire event occur. Many private property owners also opted to use managed grazing for weed abatement and vegetation management.

Also, during the 2009-2010 permit year, Grazing Management Plans were developed and adopted for all City-owned open space preserves in Rocklin.

In the 2010-2011 permit term, the number of acres grazed more than doubled over the previous year. Approximately 420 acres of City-owned open space and 378 acres of privately owned land were grazed, for a total of 798 acres.

A Learning Tour on the Benefits of Managed Grazing is available online at http://www.rocklin.ca.us/grazing.

The *Managed Grazing* brochure is among the five newly updated/created stormwater quality-related brochures (see Chapter 1 - Public Education and Outreach, BMP item 6.d.).

Goal for 2009-2010: Continue to promote managed grazing as an environmentally sound alternative to vegetation management and weed abatement and incorporate managed grazing in City-owned open space O&M plans as funding allows. Achieved.

Goal for 2010-2011: Continue to promote managed grazing as an environmentally sound alternative to traditional mechanical and chemical vegetation management and weed abatement methods. Continue to incorporate managed grazing in all future O&M plans. Achieved.

Goal for 2011-2012: Continue to promote managed grazing as an environmentally sound alternative to traditional mechanical and chemical vegetation management and weed abatement methods.

Measurable Goal: Number of acres grazed.

Appropriateness: Managed grazing promotes water quality and watershed health by improving carbon sequestration and soil water infiltration:

- Grazing is an alternative to traditional weed abatement methods such as herbicides and mechanical methods, which can disturb and compact soil, emit exhaust or leak fluids, all of which can eventually pollute groundwater.
- Grazing can reduce or remove invasive species, allowing native plant species to flourish.
- Hoof action of goats and sheep break up plant litter and animal waste to create mulch, which mixes nutrients into the mineral soil (carbon sequestration).
- As organic matter in the soil increases, water holding capacity increases.
- Improved root growth and soil health leads to better water infiltration. Water infiltration improvement results in less surface runoff.
- Surface soil structure becomes more stable and thus less prone to crusting and erosion.
- Water quality improves as sediment and nutrient loads decline in surface water.

(Information compiled on City website using material from Conservation Research Center of Teton Science Schools and Iowa State University Extension, *Integrated Crop Management*).

Effectiveness: The goal is to achieve an Outcome Level 5 - Improving Runoff Quality. Published data supports this conclusion; however, extensive soil sampling and data collection are cost-prohibitive.

7.a. Incorporate LID features in municipal facilities projects (new and retro-fits) whenever feasible. Use these projects as examples of successful implementation of LID techniques within the City.

Status: Initial implementation (added in 2009-2010 annual report).

During the 2009-2010 reporting year, Planning and Maintenance staff collaborated to redesign a landscape area at the Administration Building. The intent is to remove inappropriate plant material and re-landscape using plants and mulch appropriate for under native oak trees and to create a "Living Under Oaks" demonstration landscape complete with signage from which both residents and developers can learn. Installation is slated for fall 2011.

Goal for 2010-2011: Complete the design and installation of the "Living Under Oaks" demonstration landscape. Not achieved due to conflicting staff priorities. When constructed/installed, use City projects as models of LID principles and environmental stewardship in Rocklin for both private developers and residents.

Goal for 2011-2012: Complete the design and installation of the "Living Under Oaks" demonstration landscape, including the arborist assessment of the oak and development of educational materials. When constructed/installed, use City projects as models of LID principles applied in Rocklin for both private developers and residents.

Measurable Goal: Completion of a project. Number of developers and/or residents referred to the project as examples of LID development.

Appropriateness: The City is taking a lead role by incorporating LID techniques into municipal projects whenever possible to both improve stormwater quality and to demonstrate techniques and show feasibility of techniques used.

Effectiveness: To be determined once a model project is constructed through surveys or other means of assessment. The goal is to achieve both Outcome Level 5 - Improving Runoff Quality and Outcome Level 3 – Changing Behavior.

This page intentionally left blank.



Chapter 6. MCM VI - Pollution Prevention & Good Housekeeping

NARRATIVE OVERVIEW

The City's stormwater program continues to meet the requirements of pollution prevention and good housekeeping for municipal operations. The majority of requirements in this section involve existing practices, facilities, and equipment used by the City's General Services Department. The City currently cleans drain inlets, sand and oil traps, and creeks.

Used oil and other fluids from Fleet and Maintenance operations are collected in containers that are equipped with overflow preventers. A recycler picks up all waste fluids. The Fleet Services Division recycles antifreeze on site. The City will continue to clean sand and oil separator units as needed and maintain the storage facilities on site. The City completed training for emergency responders using the incident command system. Public Works staff attended this training along with the Fire and Police Department. Battalion Chiefs carry a copy of the city storm drain map in the event of a Hazmat spill. In the event of a major spill, the City would establish an emergency operations center using the incident command system.

Field crews currently use fiber rolls, catch basin and sand-oil trap cleaning, and specialized seed mixes that match the ecological conditions for post-construction maintenance activities, and will continue to use the most current and effective practices available.

BEST MANAGEMENT PRACTICE (BMP) STATUS

This chapter discusses the BMPs identified in the City's SWMP along with their associated measurable goals. The status of implementation for each BMP and a summary of how the City complied with each BMP are provided. This reporting year, no Appendices are included for Chapter 6. See individual BMP discussions for references to previous reports' Appendices.

During the 2008-2009 fiscal/reporting year, the City added several new BMPs not originally including in the SWMP or expanded on BMPs that were included. During the 2009-2010 reporting year, no new BMPs were added. During the 2010-2011 reporting year, one new BMP was added to the Annual Report, modifying the SWMP.

The numbering of the individual BMP tasks correspond with their initial year of implementation as they are listed on Table 3-A of the City's SWMP. New BMP tasks added to the City's Stormwater Management Program in permit year 2008-2009 use the same nomenclature, thus are numbered with year six (6). The new BMP task added to the SWMP in reporting year 2010-2011 is numbered with year two (2) because the BMP was initially implemented in 2004, but was not reported.

BMP 1 – CITY FACILITIES INSPECTION AND MAINTENANCE

"Due to the nature of activities conducted at the Corporation Yard and at other municipal operation areas, pollutants can easily be released into runoff. To address these sources, the City will conduct monthly inspections of the Corporation Yard and other areas to determine the need for improving the operation and maintenance of existing controls, or providing additional

controls. In addition, an inspection and maintenance program will be established for catch basins and storm drain inlets at least once before the onset of the rainy season. A similar inspection and maintenance program will be established for the annual cleaning of sand and oil traps. In conjunction with these efforts, procedures will be developed for the proper disposal of waste gathered from these systems. The City will also identify areas within the City that have suffered repeated illegal dumping incidences, and make these areas known to the City's cleanup crews and first responders."

1.a. Inventory City facilities and operations to determine what operations and facilities may impact water quality. Inventory will also include identification of City facilities where hazardous material is kept. Develop BMPs for these facilities by December 31 (2004).

Status: Complete.

The City Corporation Yard has been identified as the only facility where hazardous material is stored. The City's Corporation Yard uses appropriate BMPs to keep hazardous material out of the environment.

Goal for 2009-2010: Continue to use BMPs as appropriate. Achieved.

Goal for 2010-2011: Continue to use BMPs as appropriate. Achieved.

Goal for 2011-2012: Continue to use BMPs as appropriate.

Measurable Goal: Completion of a hazardous facilities map and inventory.

Appropriateness: For the City to minimize its own potential operational impacts to water quality staff needs to have a complete record of what types of possible pollutants are stored and used in operations.

Effectiveness: BMPs are in use so Outcome Level 4 - Reducing Loads from Sources, has been achieved.

1.b. Conduct monthly inspections of City facilities and operations to identify possible water quality impacts. Complete first set of inspections by December 31 (2004) and continue to the end of the permit term.

Status: (New 2010-2011 reporting year) Modified ongoing implementation. (Previous) Implementation not yet begun.

Although not previously reported in prior Annual Reports, the City has conducted periodic inspections of the Corp Yard and other facilities since 2004. In the latter half of the reporting year, responsibility for inspections was reassigned to help ensure consistency of inspections and reporting. Staff determined that quarterly inspections of the Corp Yard and bi-annual inspections of other satellite (smaller, less intensely used) maintenance facilities are adequate.

Goal for 2009-2010: Review this BMP for appropriateness and effectiveness given past history of no problems as well as current and anticipated future staffing and budget shortfalls. Achieved.

Goal for 2010-2011: Continue to monitor this BMP for appropriateness and effectiveness. **Achieved.** Staff realized that periodic inspections were in fact taking place, but due to staff turnover in 2006, record keeping was interrupted. This BMP has been modified to provide adequate inspections and consistent reporting.

Goal for 2011-2012: Continue scheduled inspections of the Corporation Yard and satellite maintenance facilities.

Measurable Goal: Correction of any water quality problems at City facilities.

Appropriateness: Regular inspections and corrections ensure that City facilities and operations do not cause water quality impacts.

Effectiveness: Because the City consistently uses BMPs in all its operations and maintenance activities and identifies and corrects less than optimal activities in a timely manner Outcome Level 4 – Reducing Loads from Sources has been achieved.

1.d. Establish inspection and maintenance program for catch basins and storm drain inlets once before the onset of the wet season (before October 1 of each year).

Status: Complete.

Goal for 2009-2010: Not applicable.

Goal for 2010-2011: Not applicable.

Goal for 2011-2012: Not applicable.

Measurable Goal: Completing annual inspections by October 1; reduction in the amount of floatables and debris in sand and oil traps and catch basins.

Appropriateness: Regular inspection and maintenance ensure that catch basins and inlets are free of debris that could be washed downstream and are functioning properly before the rainy season begins when stormwater flows will be highest.

Effectiveness: Outcome Level 4 - Reducing Loads from Sources has been achieved by ongoing regular inspection of structural controls with associated maintenance and removal of debris from catch basins and inlets which reduces the amount of material entering the flow through the storm drain system.

1.e. Develop procedures for the proper disposal of waste from storm sewer system maintenance.

Status: Ongoing implementation.

Liquid waste is discharged to the sanitary sewer system. Solid waste and floatables are sent to the landfill.

Goal for 2009-2010: Hold refresher training or e-mail reminders to appropriate staff on proper procedures. **Not needed**.

Goal for 2010-2011: As needed, hold refresher training or e-mail reminders to appropriate staff on proper procedures. Not needed.

Goal for 2011-2012: As needed, hold refresher training or e-mail reminders to appropriate staff on proper procedures.

Measurable Goal: Develop process to train maintenance employees on the proper procedures for disposing of waste from the storm sewer system.

Appropriateness: The proper disposal of debris and waste removed from the storm drain system ensures that the very waste removed from the system does not make its way back into the system.

Effectiveness: Waste is being disposed of properly thus Outcome Level 4 - Reducing Loads from Sources has been achieved.

1.g. Identify areas within the City with repeated illegal dumping incidences for distribution to first responders and clean up crews by December 31 (2004).

Status: Ongoing implementation.

Dumping areas have been identified, some have been rendered inaccessible over the permit term, and those that remain with chronic dumping incidences are inspected periodically. Also see Chapter 3 - Illicit Discharge Detection and Elimination, BMP item 1.e. regarding illegal dumping.

Goal for 2009-2010: Continued implementation. Achieved.

Goal for 2010-2011: Continued implementation. **Achieved.** Crews removed a total of ten yards of debris from four dump sites during the reporting year.

Goal for 2011-2012: Continued implementation.

Measurable Goal: Reduction in annual number of illegal dumping incidences and a reduction in the amount of debris being dumped.

Appropriateness: Monitoring and removing illegal dumping helps reduce the number of incidences and helps to ensure that dumping does not pollute the City's watershed. Over time, dumping occurrences should continue to decline.

Effectiveness: Over future permit reporting periods, staff will continue to monitor and track reductions in dumping incidences at each site and reductions in the number of sites. The goal is to achieve an Outcome Level 4 - Reducing Loads from Sources.

2.a. Implement annual cleaning program of sand and oil traps.

Status: Ongoing implementation.

Goal for 2009-2010: Continued implementation. Achieved.

Goal for 2010-2011: Continued implementation. Achieved.

Goal for 2010-2011: Continued implementation.

Measurable Goal: Measure changes in the amount (volume) of trash, sediment, and debris found in the City's sand and oil traps.

Appropriateness: Regular inspection and maintenance ensure that sand and oil traps are free of debris that could be washed downstream and are functioning properly.

Effectiveness: Outcome Level 4 - Reducing Loads from Sources has been achieved by ongoing regular maintenance of sand and oil traps and removal of debris which reduces the amount of material entering the flow through the storm drain system.

6.a. Measure, test, record, and track amounts and types of gross pollutants being diverted by sand and oil traps within Dry Creek and Pleasant Grove watersheds.

Status: Ongoing implementation.

In the 2008-2009 permit year, staff began documenting the amount of sediment, debris and floatables being removed from sand and oil traps throughout the City. There were nine (9) cubic yards of floatable debris and 38 cubic yards of sediment removed.

Due to budget and staff constraints during the 2009-2010 reporting year, sand and oil traps were not cleaned until just before the rainy season began in fall 2010.

During the 2010-2011 reporting year, one-half yard of floatable debris and twenty-five yards of sediment were removed from sand and oil traps. These figures represent 94.4 and 34.2 percent reductions, respectively, in the amount of sediment and floatable debris being carried into the City's storm drain system.

Goal for 2009-2010: Expand the program to include testing for constituents in the sediment caught in the sand and oil traps before they are pumped out. Not achieved. Create a schedule for clean out that adjusts for reduced levels of construction in built-out sections of the City and maintains or increases clean out frequency for areas that still have higher amounts of pollutants found in the traps. Not achieved. Also, track facilities that continuously have higher amounts of pollutants and take steps to identify the source and reduce the load. Not achieved.

Goal for 2010-2011: Clean sand and oils traps before rainy season in fall 2010 and document amount of sediment, debris, and floatables. Achieved. Track facilities that continuously have higher amounts of pollutants and take steps to identify the source and reduce the load. Not achieved.

Goal for 2011-2012: Clean sand and oils traps before rainy season in fall 2011 and document amount of sediment and floatable debris. Track facilities that continuously have higher amounts of pollutants and take steps to identify the source and reduce the load.

Measurable Goal: Number of sand and oil traps cleaned annually; reduction in gross pollutants found over time as other BMPs continue to raise awareness and change behavior.

Appropriateness: Measuring sediment and monitoring gross pollutants is also another tool to help identify from where pollution sources are coming and address those sources to eliminate the pollution.

Effectiveness: At least over the past two years since the City began keeping track, there have been significant reductions first year over second in the amount of floatable debris and sediment removed from the sand and oil traps. Outcome Level 4 - Reducing Loads from Sources has been achieved.

2.d. Establish a maintenance and inspection schedule for BMP compliance at City facilities.

Status: Ongoing implementation.

Regular inspections and maintenance occur for all BMPs at City facilities.

Goal for 2009-2010: Continued implementation on established schedule. Achieved.

Goal for 2010-2011: Continued implementation on established schedule. Achieved.

Goal for 2011-2012: Continued implementation on established schedule.

Measurable Goal: Increase in BMP compliance at City facilities. Adherence to established schedule.

Appropriateness: Regular inspection and maintenance ensure that all BMPs are installed and functioning properly and in compliance with the General Permit.

Effectiveness: All BMPs are inspected and maintained per the schedule thus Outcome Level 4 - Reducing Loads from Sources has been achieved.

2.e. Develop a two-tiered training program utilizing employee feedback. The first part is to develop BMPs using employee input. The second part will provide specific training on municipal procedures and BMPs by December 31 (2005).

Status: Ongoing implementation.

BMPs have been developed and are operational. There has been no staff turnover during the reporting year, thus no additional training was necessary.

Goal for 2009-2010: Continued implementation. Hold refresher training or use e-mail reminders to appropriate staff on proper procedures, as needed. Achieved.

Goal for 2010-2011: Continued implementation. Hold refresher training or use e-mail reminders to appropriate staff on proper procedures, as needed. Achieved.

Goal for 2011-2012: Continued implementation. Hold refresher training or use e-mail reminders to appropriate staff on proper procedures, as needed.

Measurable Goal: Number of employees completing the training program and implementation of employee feedback to foster continuous improvements of the City's BMPs.

Appropriateness: Employee feedback and training is vital to the ongoing efficient and smooth operations of the City's stormwater BMPs.

Effectiveness: With continued employee participation through feedback and training, the City's BMPs function optimally. Outcome Level 4 - Reducing Loads from Sources, has been achieved.

BMP 2 – HAZARDOUS MATERIALS

"Identify the location of all City facilities where hazardous material is stored, and establish a program for the handling and storage of hazardous waste, including appropriate training for City personnel."

2.b. Incorporate reporting and prevention procedures from the City's Hazmat spill response program into the City's SWMP by December 31 (2005).

Status: Ongoing implementation.

By virtue of the inclusion of Hazmat reporting and prevention procedures into the Public Works Inspection process, these procedures have been incorporated into the SWMP. This BMP is in coordination with the Fire Department.

Goal for 2009-2010: Continued effective responses to Hazmat spills to prevent polluted runoff. Achieved.

Goal for 2010-2011: Continued effective responses to Hazmat spills to prevent polluted runoff. Achieved.

Goal for 2011-2012: Continued effective responses to Hazmat spills to prevent polluted runoff.

Measurable Goal: Responding to reported hazmat spills and preventing hazardous material from entering the City's storm drain system.

Appropriateness: Hazardous material spill response is critical to reducing potential hazardous discharges into the storm drain system. Incorporating Hazmat reporting and prevention procedures into the SWMP documents the importance of this component and provides for ongoing effectiveness assessments.

Effectiveness: The Hazmat spill response program is an integral part of the ongoing operations of the City and Hazmat procedures are followed whenever appropriate. Outcome Level 4 - Reducing Loads from Sources has been achieved.

2.c. Establish a program for handling and storage of hazardous waste, and train City employees by July 2 (2005).

Status: Ongoing implementation.

Initial training was conducted. Ongoing training occurs through Safety Meetings, Pesticide Applicator Professional Association (PAPA) seminars, and NPDES training programs.

Goal for 2009-2010: Continued implementation. Hold refresher training or e-mail reminders to appropriate staff on proper procedures, as needed. Achieved.

Goal for 2010-2011: Continued implementation. Hold refresher training or e-mail reminders to appropriate staff on proper procedures, as needed. Achieved.

Goal for 2011-2012: Continued implementation. Hold refresher training or e-mail reminders to appropriate staff on proper procedures, as needed.

Measurable Goal: Number of employees trained each year and the number of training sessions offered by the City.

Appropriateness: Ongoing proper handling and storage of hazardous waste ensures that spills from City operations are reduced, and ideally, eliminated.

Effectiveness: Training has been on an as needed basis, when new staff is hired and when existing staff needs a refresher. All staff is trained on the proper handling and storage of hazardous waste. Outcome Level 4 - Reducing Loads from Sources, has been achieved.

2.g. Draft, adopt and implement a Spill Prevention, Control, and Countermeasures (SPCC) Plan).

Status: Ongoing implementation since 2004. First time reported this Annual Report.

In 2004, the City created and implemented a SPCC Plan in accordance with Clean Water Act requirements that is administered by the Fleet department. In 2011, the SPCC Plan was updated and went into effect June, 2011. A copy of the updated SPCC Plan is available upon request.

Goal for 2011-2012: Continued implementation. Hold refresher training or e-mail reminders to appropriate staff on proper procedures, as needed.

Measurable Goal: Number of employees trained each year; number of spills prevented, controlled, and mitigated.

Appropriateness: Ongoing proper handling and storage of hazardous waste ensures that spills from City operations are reduced, and ideally, eliminated.

Effectiveness: Training has been on an as needed basis, when new staff is hired and when existing staff needs a refresher. All staff is trained on the proper handling and storage of hazardous waste. Outcome Level 4 - Reducing Loads from Sources has been achieved.

BMP 3 – STREET SWEEPING

"The City of Rocklin oversees a street sweeping and garbage collection franchise agreements to insure safe and clean streets. To enhance the effectiveness of this program, a regular street sweeping schedule should be established."

1.c. Continue to sweep streets for duration of the permit term.

Status: Ongoing implementation.

Since before the City's General Permit was issued, the City has contracted with Recology Auburn Placer (formerly Auburn Placer Disposal Service) for weekly refuse collection and street sweeping. The street sweeping schedule is as follows:

Residential streets – once per month.

Major arterial and collector streets – once per week.

In addition, Recology will sweep upon request if there is a need to clean up a larger spill or illicit discharge. There have been no changes to the street sweeping schedule for the past three reporting years.

Goal for 2009-2010: Continued street sweeping at existing frequency. Achieved.

Goal for 2010-2011: Continued street sweeping at existing frequency. Achieved.

Goal for 2011-2012: Continued street sweeping at existing frequency.

Measurable Goal: Frequency of sweeping.

Appropriateness: Street sweeping helps to keep the vehicle lanes and gutters free of debris that would otherwise be blown or washed into the storm drain system.

Effectiveness: The City has found that the frequency of the street sweeping is adequate for the respective road types. Outcome Level 4 - Reducing Loads from Sources, has been achieved.

BMP 4 - PUBLIC OUTREACH

"To promote the prevention of pollution of municipal facilities, efforts will be directed to the public to educate and enlist their cooperation. The City's web page may be used to inform the public about the proper storage and/or disposal of hazardous materials in the home, and appropriate options for discharging swimming pool water. A similar promotion could address recycling to minimize street litter."

1.f. Develop a web page brochure for storage and/or disposal of hazardous materials in the home by December 31 (2004).

Status: Ongoing modified implementation.

Content on household hazardous waste was added to the Public Works webpage in 2006 (http://www.rocklin.ca.us/government/works/pollution/waste_n_recycling.asp). A copy of the webpage content is provided in Appendix 6-1 of the 2009-2010 Annual Report.

Additionally, *Household Hazardous Waste* is one of the five brochures updated during the 2009-2010 permit year. (See Chapter 1 - Public Outreach and Education, BMP item 6.d., and 1-8 of the 2009-2010 Annual Report for a copy of the brochure.)

Goal for 2009-2010: Updating the Household Hazardous Waste and Recycling webpage will be part of the project to update and enhance all of the City's stormwater and pollution reduction/prevention webpages. Not achieved due to staff resource constraints.

Goal for 2010-2011: Updating the Household Hazardous Waste and Recycling webpages will be part of the project to update and enhance all of the City's stormwater and pollution reduction/prevention webpages. Not achieved due to staff resource constraints and competing workload priorities. The Recycling webpage was updated with new information that warranted a revision, however, no new information warranted updating the Household Hazardous Waste webpage.

Goal for 2011-2012: Updating the Household Hazardous Waste and Recycling webpages will be part of the project to update and enhance all of the City's stormwater and pollution reduction/prevention webpages.

Measurable Goal: Number of unique visits to the Household Hazardous Waste and Recycling webpage. Number of brochures distributed.

Appropriateness: Informing residents and business about the proper storage and disposal of hazardous materials is the first step towards changing behavior and thereby reducing potential stormwater and urban runoff pollution.

Effectiveness: Outcome Level 2 - Raising Awareness has been achieved since the Household Hazardous Waste webpage received 959 views during the reporting year (or almost 80 views per month on average).

2.f. Develop a web page brochure informing pool owners of their options for discharging pool water by June 30, 2006.

Status: Ongoing modified implementation.

Content on discharging pool and spa water was added to the Public Works webpage in 2006. (http://www.rocklin.ca.us/government/works/pollution/pool_water.asp). A copy of the webpage content is provided in Appendix 6-2 of the 2009-2010 Annual Report.

Additionally, *Discharging Pool & Spa Water* is one of the five brochures updated during the 2009-2010 permit year. (See Chapter 1 - Public Outreach and Education, BMP item 6.d., and Appendix 1-8 of the 2009-2010 Annual Report for a copy of the brochure.)

During the 2009-2010 reporting year, staff analyzed the process for providing the City's *Discharging Pool & Spa Water* brochure to new pool and/or spa owners. Staff determined that attaching the brochure to the building permit was not an effective way to deliver this maintenance information to the actual home/pool owner. More often than not, a permit runner couriers the permit paperwork between the contractor and the Building Department. Staff felt it was highly unlikely that the brochure was making it to the contractor and even less likely that if the contractor did receive it, the brochure would be passed on to the home/pool owner. Accordingly, the *Discharging Pool & Spa Water* brochure is now attached to the encroachment permit that is issued by the Public Works/Stormwater Inspector. With every permit, the Inspector attempts to make contact with the home/pool owner to personally deliver the encroachment permit and discuss the permit terms and how to safely discharge pool water.

During the current reporting year, fifty residential swimming pool building permits were issued. Among those requiring encroachment permits, the Stormwater Inspector personally delivered twenty brochures to the pool/homeowners.

Goal for 2009-2010: Updating the Pool Water webpage will be part of the project to update and enhance all of the City's stormwater and pollution reduction/prevention webpages. Not achieved due to staff resource constraints.

Goal for 2010-2011: Updating the Pool Water webpage will be part of the project to update and enhance all of the City's stormwater and pollution reduction/prevention webpages. Not achieved due to staff resource constraints and competing workload priorities: the Recycling webpage was updated with new information that warranted a revision, however no new information warranted updating the Pool Water webpage.

Goal for 2011-2012: Updating the Pool Water webpage will be part of the project to update and enhance all of the City's stormwater and pollution reduction/prevention webpages. Continue tracking brochure distribution.

Measurable Goal: Number of unique visits to the Pool Water webpage; reduction in number of pool owners draining pool water directly into the storm drain system; number of brochures distributed directly to pool owners.

Appropriateness: Informing residents and business about the proper discharge of chlorinated pool and spa water is the first step towards changing behavior and thereby reducing potential stormwater and urban runoff pollution.

Effectiveness: Outcome Level 2 - Raising Awareness has been achieved since the Pool Water webpage received 1,420 views during the reporting year (or over 118 views per month on average).

3.a. Promotion of recycling to minimize street litter.

Status: Ongoing implementation.

Content on recycling was added to the City of Rocklin's website in 2007 (http://www.rocklin.ca.us/residents/new_to_the_city/recycling.asp). A copy of the web content is provided in Appendix 6-3 of the 2009-2010 Annual Report.

Pollution Prevention for Residents is one of the five brochures updated during the 2009-2010 permit year. (See Chapter 1 - Public Outreach and Education, BMP item 6.d., and Appendix 1-8 of the 2009-2010 Annual Report for a copy of the brochure.)

In addition, the City instituted a Household Battery Collection Program in 2008 (see Chapter 2 - Public Participation, BMP item 6.d.) and is actively partnering with the Regional Recycling Group (RG) and its member jurisdictions to promote the One Big

Bin campaign and other recycling and waste reduction public awareness efforts (see Chapter 1 - Public Education and Outreach, BMP item 6.b.).

In the 2009-2010 reporting year, the City increased the number of battery recycling tubes in place by two. One was placed at the City's Corporation Yard public office and in total collected nearly 130 pounds of batteries in four months. The other tube was placed at a SWMP partner, STAR ECO Station, who generated 141 pounds of batteries in its first month and a total of nearly 261 pounds in fourth months during this reporting year. A Rocklin Boy Scout Troop did a fundraiser for STAR by going door to door asking for recyclables (for the CRV to redeem) and collected household batteries, as well.

Also, during the 2009-2010 reporting year, staff began work to gain approval from the Rocklin Unified School District and Recology (contract solid waste hauler that picks up batteries) to place an additional 19 collection tubes on each of the School District campuses and operations facilities. Approvals were received and through a generous in-kind contribution of containers by Recology, the program will launch in the first half of the 2011-2012 school year without requiring any grant funding.

During the 2008-2009 school year, the City underwrote funding to provide ReCreate programming in the Rocklin schools (see Chapter 1, Public Education and Outreach, BMP 3.d.). During the current reporting year (2010-2011 school year) the City again was able to use Department of Conservation/CalRecycle grant funds to underwrite ReCreate's programming for all fourth graders in the school district. At the City's request, ReCreate incorporated a water conservation and stormwater education component into their standard program. Recycling was also a component of some Service Learning curricula in the Rocklin schools during the 2009-2010 school year. As staff resources allow, we will continue to work with teachers and to identify more opportunities to promote recycling.

Goal for 2009-2010: Updating the Recycling webpage will be part of the project to update and enhance all of the City's stormwater and pollution reduction/prevention webpages. Not achieved due to staff resource constraints. Also, continued collaboration with RG to promote One Big Bin and other campaigns. Achieved. Continued promotion of the Household Battery Collection program. Achieved.

Goal for 2010-2011: Updating the Recycling webpage will be part of the project to update and enhance all of the City's stormwater and pollution reduction/prevention webpages. Achieved minor updates were made. Continued collaboration with RG to promote One Big Bin and other campaigns. Achieved. Continued collaboration with other organizations like the School District and STAR Education. Achieved. Continued promotion of the City's Household Battery Collection program and other recycling programs. Achieved.

Goal for 2011-2012: Roll out of RUSD battery collection containers and program materials; promotion of program to sign up a sponsoring teacher at every RUSD campus. Updating the Recycling webpage will be part of the project to update and enhance all of the City's stormwater and pollution reduction/prevention webpages. Continued collaboration with RG to promote One Big Bin and other campaigns. Continued

promotion of the City's Household Battery Collection program and other recycling programs.

Measurable Goal: Reduction in the amount of litter picked up by volunteers during Citysponsored clean up days and a reduction in the quantity (volume) of floatables found in sand and oil traps system. Number of unique visits to Recycling webpage; number of community events that include promotion of One Big Bin at the Stormwater Education booth (Evening in the Park, Hot Chili Cool Cars, etc.); amount of household batteries collected in permit year.

Appropriateness: Informing residents and business about the various options for recycling is the first step towards changing behavior and thereby reducing potential stormwater and urban runoff pollution.

Effectiveness: During the 2009-2010 reporting year, the City participated with the booth at nine local community events (with estimated total of 26,550 attendees) to promote the dual message of pollution prevention and watershed health, including One Big Bin information. In total, Recology reports that a total of 4,856 pounds were collected from all of the household battery tubes within the City of Rocklin.

During the reporting year, the City again participated with the booth at eight local community events with an estimated total of 29,300 attendees (26,550 estimated in 2009-2010 reporting year for nine events) to promote the dual message of pollution prevention and watershed health, including One Big Bin information. In total, Recology reports that a total of 4,884 pounds were collected from all of the household battery tubes within the City of Rocklin (4,856 were collected in 2009-2010). Outcome Level 2 - Raising Awareness, has been achieved.

BMP 5 – INTEGRATED PEST MANAGEMENT

"Develop an integrated pest management program with appropriate training for City employees."

3.b. Develop an Integrated Pest Management Program training program for City employees by December 31 (2006).

Status: Ongoing modified implementation.

A draft Integrated Pest Management (IPM) Program has been completed by City maintenance staff in preparation for approval by the City Council. All contractors are required to follow it in its draft form. City staff will be trained once the IPM Program is formally adopted, but all City Maintenance staff have Qualified Applicator Certificates (QACs) through the California Department of Pesticide Regulation and follow the State's regulations and Best Practices. Staff has held QACs for more than fifteen years. See Appendix 6-4 of the 2009-2010 Annual Report for the City's Draft IPM Program.

Pesticide spraying is done on an as needed basis depending on rainfall and other conditions, so the same areas are not sprayed each year. It is therefore not feasible to quantify any reductions in pesticide use per acre based on a regular application schedule.

Goal for 2009-2010: Finalize the City's IPM Program. Not achieved due to staff resource constraints. Collaborate with maintenance staff to ensure a consistent message with the IPM public outreach tri-fold brochure to be developed. Not achieved due to staff resource constraints. Re-evaluate whether the Measurable Goal should be modified to reflect a more measurable parameter. Not achieved due to staff resource constraints.

Goal for 2010-2011: Finalize the City's IPM Program. Not achieved due to staff resource constraints. Collaborate with maintenance staff to ensure a consistent message with the IPM public outreach tri-fold brochure. Achieved. Re-evaluate whether the Measurable Goal should be modified to reflect a more measurable parameter. Achieved; the Measurable Goal was modified.

Goal for 201-2012: Finalize the City's IPM Program.

Measurable Goal: Reduction in pesticide use to minimum per Integrated Pest Management Program. Maintain or increase the number of City-owned acres where landscape is mulched and plants are optimally maintained to reduce weed growth and subsequent pesticide use.

Appropriateness: Chemical components of pesticides are frequently found in urban waterways. Reducing the use of pesticides using an IPM approach helps reduce the amount and number of chemicals that potentially can run off into the storm drain system and upset the ecological balance of the watershed.

Effectiveness: Since all City maintenance staff and contractors have been using the IPM program an Outcome Level 4 - Reducing Loads from Sources has been achieved.

This page intentionally left blank.

Appendices

1-1	Stormwater Website Content
1-2	Public Services New Web Page and e-Biz Newsletter Website Content
1-3	Wet Season 2010 Press Releases, Comparison and Articles
1-4	World Ocean Day Promotion
1-5	Pollution Prevention & Stormwater Booth Tracking
1-6	Integrated Pest Management Brochure
2-1	Volunteer Tracking Spreadsheet
2-2	Spring View Service Learning Inlet Photo
2-3	Clean Up Day Flyer
2-4	Recology Solid Waste Report
2-5	Community Service Day Flyer
4-1	Sample Construction Design Standards and Conditions of Approval



City of Rocklin										
Stormwater Management Program	Program									
Web Content TrackingTemporary Posts	mporary Posts									
	1	, ,	Ē		Pageviews (during		Internal or Community			Appendix
Month/Year Subject/ Little	Webpage	ı ype	URL	Date	reporting year)	LINKS	Farmer	Numbers	Kesults	rer.
Scoop the Poop/Dog	Home page	Velvill S.	www rocklo calls	Z	not available**					
	200	62.50		2		Stormwater Pollution	Economic Development			
2 Pollution Prevention	e-Biz Newsletter	e-newsletter	www.rocklin.ca.us	Summer 2010 N	not available*	Prevention page	Dept./City Hall	n/a	n/a	
Angust 2010										
200 Pool 11140 Pool 1	0000	A vision	on di Noor	01/0	*0140110760	Chamber of Commerce; Public	orrownon to roduced	0/0	0	
	2000	Ony News Item		2	available available	Works Evenis page			5	
September 2010										
						internal News Details; Public Works Events				
4 Acorn Harvest Time	Home page	City News Item	www.rocklin.ca.us	Z	not available*	page	n/a	n/a	n/a	
5 ABCW LID Conference	Home page	City News Item	www.rocklin.ca.us	9/10?? to N	not available*					
2009-2010 NPDES	obed ower	metl swellow	an eo aildoca www.	N 01/06/9 04 01/06/9	*oldoliove	internal News Details; NPDES Annual Report	6/4	6/4	6/0	
Great Sierra River	TOTTLE Page	Oily INEWS ITELL	W WW TOCKIII. CA. do		ilot available	Great Sierra Clean Up	STAR, Dry Creek		<u>ا</u> رم	
7 Clean Up	Home page	City News Item	www.rocklin.ca.us	9/13 to 9/25/10 Y	not available*	website	Conservancy	n/a	n/a	
Community Service Bay	Home page	City News Item	www.rocklin.ca.us	9/9 to 10/23 N	not available*	internal News Details; flyer	Parks and Facilities	n/a	n/a	
October 2010										
ABCW LID Conference Home page	Home page	City News Item	www.rocklin.ca.us	10/01 to 10/06	not available*					
Community Service Day	Home page	City News Item	www.rocklin.ca.us	10/01 to 10/23 N	not available*	internal News Details; flyer	Parks and Facilities	n/a	n/a	
November 2010										
Placer Recycles Day at Mandarin Festival	Home page	City News Item	www.rocklin.ca.us	11/01 to 11/24 N	not available*	internal News Details	WPWMA & One Big Bin	n/a	n/a	
10 Wet Season Info	Home page	City News Item	www.rocklin.ca.us	11/2/11 to Jan Y	not available*	internal News Details; press release	n/a	n/a	n/a	
40 Storm Drain Survey	a second	X d X d X	www.rocklin.ca.iis	11/1 to 11/30/11	not available**	Stormwater Pollution Prevention; Hazardous Waste, Pool Water, Recycling pages	e/u			
		Ó					52-			
December 2010										
11 off Locations	Home page	City News Item	www.rocklin.ca.us	12/13/11 to 1/10/11 Y	not available*	internal News Details	Parks & Facilities	n/a	n/a	

12	Wet Season Info	Home page	City News Item	www.rocklin.ca.us	11/2/11 to Jan Y	not available*	internal News Details, press release	n/a	n/a	n/a	
Janu	January 2011 Wet Season Info	Home page	City News Item	www.rocklin.ca.us	11/2/11 to Jan Y	not available*	internal News Details; press release	n/a	n/a	n/a	
Febru	February 2011										
		-	3	=			4	. : : : : : : : : : : : : : : : : : : :			
13	Rocklin Clean Up Day	Home page	City News Item	www.rocklin.ca.us	>	not available*	Internal News Details	Parks & Facilities	n/a	n/a	
April 2011			:								
	Rocklin Clean Up Day	Home page	City News Item	www.rocklin.ca.us	X	not available*	internal News Details	Parks & Facilities	n/a	n/a	
4	Placer Green Biz Program	Home page	City News Item	www.rocklin.ca.us	April/May Y	not available*	BERC program site	Placer Green Business Program	n/a	n/a	
, , , ,	0044										
May 2011	2011						i -				
ر ر	Managed Grazing		City News Item	on go cilyoca www.	No.V	*0 40 10/10	internal News Item; Fire Department Grazing Permit page	Eire Denortment	6/0	6/4	
2	Children's World	2				200	internal News Details;		5	5	
16	Ocean Day	Homepage	City News Item	www.rocklin.ca.us	May/June Y	not available*	event flyer	STAR Eco Station	n/a	n/a	
17	Dry Season Info	Homepage	City News Item	www.rocklin.ca.us	May 18 to August Y	not available*	internal News Details; press release	e/u	e/u	e/u	
			(internal News Detail,		5	6	
18	KidsFest Event	Homepage	City News Item	www.rocklin.ca.us	5/9/11 to 5/16/11 Y	not available*	poster	First Step Sports Marketing	n/a	n/a	
1110 anil	2011										
5	Children's World						internal News Details:				
	Ocean Day	Homepage	City News Item	www.rocklin.ca.us	06/01 to 06/05 Y	not available*	event flyer	STAR Eco Station	n/a	n/a	
	Dry Season Info	Homepage		www.rocklin.ca.us	0601/11 to August Y	not available*	internal News Details; press release	n/a	n/a	n/a	
0.	žino MdI	Нотерасе	Survey	www.rocklin.ca.us	06/01/11 to 6/30/11	not available**	Sacramento River Friendly Landscaping; UCD IPM website; Our Water Our World; Dry Season press release	Sacramento River Friendly Landscaping; Our Water Our World			
	Fall Festival/Creek						-	Dry Creek Conservancy: American Basin Council of			
20	Week	Homepage	City News Item	www.rocklin.ca.us	6/15/11 to 6/30/11 Y	not available*	Creek Week website	Watersheds	n/a	n/a	
*	actionily and to contract the challenge to a cape anishment weight acceptance of the contract weight and the contract of the c		, i								
* We	web page view tracking data not available at time of publication *** Web survey tracking data not available due to staff turnover and lack of resources	aliable at unite of publicated by the publicated by the staff turnover	and lack of resour	ces							

Appendices

1-1	Stormwater Website Content
1-2	Public Services New Web Page and e-Biz Newsletter Website Content
1-3	Wet Season 2010 Press Releases, Comparison and Articles
1-4	World Ocean Day Promotion
1-5	Pollution Prevention & Stormwater Booth Tracking
1-6	Integrated Pest Management Brochure
2-1	Volunteer Tracking Spreadsheet
2-2	Spring View Service Learning Inlet Photo
2-3	Clean Up Day Flyer
2-4	Recology Solid Waste Report
2-5	Community Service Day Flyer
4-1	Sample Construction Design Standards and Conditions of Approval







City of Rocklin

Serving Rocklin with a

Public Works

Committment to the Community

Home | About Rocklin | City Services | Calendar | FAQ | E-Resources | Contact Us Go

Print

Homepage > Guide to City Services > Public Works











Edit

Online Guide to City Services

About Public Works Current Projects

Events Get a Permit Landscaping, Creeks & Open Space Pollution Prevention . Publications & Forms Report a Problem . Streets & Drains

Traffic, Lights & Signs

Report a Problem: 916-625-5500, M-F, 7:30 am - 4 pm | By Email

Latest News & Upcoming Programs

May is Bike Month - Will Your Miles Be Counted?



Bid Projects & Events

> May is Bike Month! Whether you're a seasoned cyclist or just beginning, become a part of the region's most celebrated bicycle promotions. Your participation is just a click away on http://www.mayisbikemonth.com/. More...

Two Rocklin Businesses First in Placer Green Business Program



In February 2011, two Rocklin businesses were the first to receive certifications from the newly launched Placer Green Business Recognition Program. The certification was earned by taking voluntary actions to conserve energy & water, as well as reduce pollution and solid waste generated by their operations.

Medication Take-back Day Saturday, April 30



Have expired or unused medications? Don't put them in the trash or down the drain. Instead, drop them off during Medication Take-back Day on Saturday, April 30, 2011, from 10:00 a.m. to 2:00 p.m. at convenient drop-off locations.



THE REGION

is ranked No. 5 this year last year in the Policom which includes Rocklin, as compared to No. 11 Arcade-Roseville MSA Corporation Economic Rankings 2010 - The **Economic Strength** Sacramento-Arden-Strength Rankings

ments to the Sacramento (\$400,000) to update the Highway 50 interchange Federal Transportation Grants - Congressional funding will be given to (\$500,000) for improvethe city of Sacramento Valley Station, and the county of Sacramento at Watt Avenue.

Banks May Not Be Lending, But SEDCorp Is!

es and preserve and create jobs. While it's a Rocklin is fortunate to have a regional noncorporation tight market for small business loans from com--sseusr mercial lenders, SEDCorp is making loans. available to help sustain and grow its bu economic development

Eastern California. SEDCorp provides profes-(SEDCorp) was founded more than forty years ago to stimulate economic growth in North sional economic development expertise to the a wide variety of classes and small business poration public jurisdictions and assists businesses with Sierra Economic Development Cor

it out to SEDCorp is a direct lender, borrowing funds to \$35,000 and only a one percent funding fee for loans between \$35,000 and \$150,000. cial lenders is its "high-touch" approach and out of the interest rate margin. SEDCorp does and servicing. SEDCorp offers loan programs qualified borrowers, paying for its operations its own underwriting, documentation, closings, very competitive rates with no fees for loans up What distinguishes SEDCorp from commerthe flexibility to make loans that the commercial lenders can't make, including for startups. for loan amounts from \$5,000 to \$150,000 at from a variety of sources and lending

valley - a too-well-kept secret! So, pass the word and, if you need access to capital, give them a business dreams come true! You can reach them at 530.823.4703 or on the web at www.sedcorp. SEDCorp is one of the best-kept secrets in the call to find out how they can help make your small

SUMMER 2010

Development Activity

	2010	2009
	(Year to Date *)	
Commercial Permits	3	33
Commercial Valuation		\$10.6M
Non-residential space in sq. ft.	iq. ft.	
Office/Flex	0	41,242
Retail Commercial	0	0
Warehouse/Industrial	3,976	0
Public/Institutional	0	91
Total	3,976	41,333
Source: City of Rocklin, 2010 Notes: * as of June 2010, (6 months). Numbers do not include other buildings.	ers do not include o	ther buildings.

ISSUE

Rocklin e-Biz Newsletter **Economic and Redevelopment News**



willingness to tolerate and even economic change all contribute economy has shown a remark and efficient markets for labor able ability to absorb shocks to continue to grow. Flexible and capital, an entrepreneur of all kinds, to recover, and embrace technological and ial tradition, and a general Over the years, the U.S. to this resiliency."

Ben Bernanke



Ferry Richardson Retires P.2 Downtown Business Facade Grant

Stormwater Pollution Prevention

(Part 2 of a new multi-part column)

- ... continued from Page 2
- bugs and non-toxic chemicals
- Visit the Our Water Our World website for more

ment Program is available online. Thank you for being More information about the City's Stormwater Manage. part of Rocklin's Pollution Solution!

- do their job.
- Chose alternatives to control pests such as lady
- storm drain system and our creeks.

Be Part of Rocklin's Pollution Solution

- Do not over water after using chemicals more of and creeks and will not stay on the landscaping to the chemicals wash into the storm drain system
- information.
- vehicle on grass, which will capture and filter the sap, dirt and oil from the wash water before it drains into the vehicles by hand, use biodegradable soap and park the 3. Do you wash vehicles at a carwash? Businesses are required to capture and recycle wash water. If you wash

RESOURCES

Resources and Tools Online

- Golden Sierra Business Connections FREE unlimited Human Resources consulting Hotline: 1-800-399-5331, is available until 30, 2011 for business employers. June
- Score What is your business credit score?
- Center for Strategic Economic Research (CSER) provides a full range of objective economic and demographic research services to businesses, government entities, education institutions, and non-profit organizations.
- Sierra Economic Development Corporation (SEDCorp) is a development of the rural communities north and east of private non-profit organization devoted to supporting the eco-Sacramento. nomic

SBA-504 Rate

The current SBA-504 effective rate for real estate projects is 4.93%.

(8.3.10)
Appendix 1-2 Public Services New Main Page & eBiz Summer 10

Money magazine has chosen Rocklin as Rocklin Among 100 Best Places CITY CORNER

in this issue

Rocklin Among 100 Best Places P.1

and Loan Program P.3

Economic Strength Rankings 2010 P.4

MESSAGE FROM CARLOS

The City Council extended

Relief Extended

Sign Ordinance

the relaxation of rules per-

taining to temporary signs

for one additional year. Last year, the City was

Rocklin did it again. This time, Money Magazine named Rocklin as one of the best 100 places to live in the Nation. Quality of life factors were the primary criteria behind the recognition. Not too long ago, Family Circle Magazine named Rocklin one of the ten best places to raise a family Neither recognition was solicited by the City. It seems that the evaluators for these magazines just know a good place when they see one.

approached by a number of

merchants asking that the

banners and A-frame signs be permitted, under certain

temporary signs such as

But not only is Rocklin a great place to live, if you ask most of our businesses, they will tell you that it is a great place to do business also. They City Council and staff are keenly aware of the complexities encountered by businesses everywhere and we try to make our governmental processes as business friendly as we can. I am proud to lead a workforce that is committed to provide excellent customer care and to be responsive to the needs of our businesses

recently relaxed the business sign ordinance and directed staff to develop a business facade grant In this tough economy, government needs to be nimble and responsive. We are constantly looking at our processes to make sure that they are responsive to the times. For example, the City Council and loan program for our downtown area. We welcome your suggestions and comments.

decided to add one additional

City Council agreed to do

so for a year, but recently

circumstances during the economic slowdown. The ness sign regulations, please contact the City's Community

Development Department at

economic situation. For infor

year in view of the ongoing

mation about the City's busi-

Carlos A. Urrutia, City Managel

and cultural activity choices, charm, and economic strength, including the fiscal one of the nation's top 100 places to live. The criteria for selection included quality of ranked 65th and was one of only four cities in schools, safe streets, low crime, recreation strengths of the local government. Rocklin California to make the list.

Ted Gaines honored Woody's

Grill and Bar in Rocklin with

Sacramento, Assemblyman

Recently, at the California

Small Business Day in

Woody's Grill and

the award, "California Small

Business of the Year

Rocklin, City Manager Carlos Urrutia will be After 26 years of service with the City of retiring. The recruitment process is underway. City Manager Recruitment

selected City Manager is expected to join the The candidates will be interviewed by Council in late September, and City by December 2010.

Page 2 (continued on page 2)



Scott Yuill Mayor

George Magnuson Vice Mayor

Councilmembers Kathy Lund **Brett Storey**

Peter Hill

Carlos A. Urrutia City Manager

Editor

The Rocklin e-Biz Newsletter Carlos A. Urrutia

Inquiries and editorial should be sent to: correspondence

Terry Richardson, Assistant City Manager

Terry Richardson Retires

CITY CORNER

(continued from page 1)

is published quarterly.

for Economic and Community Development

Rocklin, California 95677 3970 Rocklin Road City of Rocklin The Editor

Rocklin was growing rapidly, seeing the City grow from 7,500 to 55,000 residents. There is no question that Terry Richardson was a very

development process during the period when

Terry oversaw the

SL

Citizer

the

retired after serving Rocklin for 31 years.

retired

TTY: 916.632.4013 O: 916.625.5560 F: 916.625.5561

www.rocklin.ca.us

ment. Terry's permanent replacement will be

appointed by the new City Manager

as Interim Director of Community Develop-

obtained from sources deemed reliable. However, no responsibility for errors or The information contained herein was omissions is assumed by the Disclaimer

If you have any questions, please contact the City Manager's Office at 916.625.5560 or email infocityhall@rocklin.ca.us City of Rocklin

Quarterly Economic Indicators

Median Home Price

	June 2010	June 2009	% Change
Rocklin	\$247,500	\$284,500	-13.0%
Placer County	\$275,000	\$285,000	-3.5%
California	\$311,950	\$274,640	13.6%
Source: California Association of Realtors 6.10			

Unemployment

Current Year Ago	tocklin 8.4% 7.9%	County 11.6% 10.9%	lifornia 12.3% 11.6%	States 9.5% 9.5%	ev. Dept., Bureau of Labor Statistics 6.10 inary
	Rocklin	Placer County	California	United States	Source: California Employment Dev. Dept., Bureau of Labor Statistics 6.10 Note: Current June data is preliminary

Vacancy

	Roseville	Roseville/Rocklin*	Sacramer	Sacramento Region
	2010 Q2	2009 Q2	2010 Q2	2009 Q2
Office	32.6%	33.5%	22.0%	20.9%
Retail	17.0%	12.5%	14.8%	11.5%
Industrial*	15.2%	15.2%	11.9%	11.9%
. CBRF 2010 02				

Source: CBRE, 2010 Q2 Notes: * Industrial includes Lincoln (Roseville/Rocklin/Lincoln)

Be Part of Rocklin's Pollution Solution **Stormwater Pollution Prevention** (Part 2 of a new multi-part column)

- Do you want to save money on summer irrigation Make sure your irrigation system is set to water only as costs while you help reduce summer urban runoff?
- Only water landscaping in the early morning or after dark much as absolutely necessary
- Check for leaks and faulty spray heads. Adjust spray to to reduce evaporation.
- water landscape and not sidewalks. Convert sprary to drip irrigation.

and in

building one of Sacramento's premiere communities. Sherri Abbas has been appointed

influential factor in our development

Check out the Placer County Water Agency's website to

- Install a rain garden or rain barrels to capture wet season get information on their free Water Wise Business Calls. rain and store it for use during the dry season.
- Do you want to save money on landscape maintenance costs while you help keep Rocklin's watersheds healthy?
- Plant native and drought-tolerant plants that require less formation, visit the Garden Spot or the California native water and fewer pesticides to be healthy. For more inplant landscape design tool

available on the City's website. The City adopted

The final budget for fiscal year 2010/11

Rocklin's Final Budget 2010/11

a balanced budget, but additional positions

be eliminated.

is now

Apply all lawn care and other landscape chemicals per

Appendix 1-2 Public Services New Main Page & eBiz Summer 10

(Continued on Page 4)



Rocklin Road / Meyers

The Rocklin City Council

Street Roundabouts

approved a Rocklin Road

corridor traffic manage

ment plan, which includes

a series of roundabouts.

Non-residential

SCIP

Approved Infrastructure Commercial Bonds

by Thanksgiving 2010. Project - The State-wide Program approved \$1,734,149 improvements for the Rocklin Project proposed in the area in bonds to construct public Storage Street. The funds will be used to construct roadway the developer, and the SCIP The bonds were the result of program. The bonds will help kick start a project that may of Del Mar Road and Pacific improvements on Del Mar Road and Del Rio Court. have lingered on the sidelines collaboration between the City due to lack of funding. and Rocklin Commercial Community

family outdoor dining area and posal has been submitted to Carino restaurant, in the Blue Oaks Town Center, to add a the Planning Commission to modify the vacant Johnny A pro-Skipolinis Pizza

 Occupying the former Mervyns store on Blue Oaks and Lonetree boulevards, the building is being converted into Cinemas The state-of-the-art Blue Oaks 16 Cinemas will be equipped with digital movies and sound a \$10M muliplex movie theatre. Oaks 16 a play area. Blue

Argonaut Ave. Reconstruction Project – The project re-construction of Argonaut Avenue between Whitney Blvd., and Midas Avenue. The project was awarded to Teichert Construction in June. consist of full

depth

Infrastructure

This is begin in early August and be pipelines will be replaced dur-Construction is scheduled to ments in the residential areas near Downtown. Along with and sidewalks, the old water ing this phase of the project. School the final phase of the improvethe new streets, curbs, gutters, completed by mid November. Phase V Project — **2** Routes

and 3,000 rocking chairs and is expected to open for business

For more information on these projects, contact the Planning Division at 916.625.5160.

EDEVELOPMENT \mathbf{r}

Rocklin Redevelopment Agency **Credit Rating Upgraded**

ment in the Agency's bond rating occurred in spite tew years were cited as the primary factors for the of the current economic conditions. A diverse tax base and assessed value growth over the past Standard & Poor's raised the Rocklin Redevelopment Agency's credit rating from A- to A. The improveupgrade

Downtown Business Facade Improvement

The Rocklin Redevelopment Agency directed the facade program. The program could be operational Executive Director to develop a Downtown Business Facade improvement grant and loan program and a funding plan for a \$100,000 allocation for by the end of the year

For more information on the above project, please contact the Rocklin Redevelopment Agency at 916.625.5560.

Transportation Authority provided by SPARTA and This project will provide much improved access to Roundabouts move traffic is underway. Construction s expected to start in the Phase I, funding is provided of Rocklin. Phase II is anticipated to be com-Boulevard full use and undergoing The first roundabout will be installed at Rocklin Road and Meyers Street. Design Sierra College Widening Phase I is well underway and should be completed by the end of summer. For by South Placer Regional (SPARTA) and the City For Phase II, funding is Completed in September If you have driven by you noticed the brand new structed by Placer County. 65 Joint Power Authority of which Rocklin is a member. The interchange is in the final paving stages. Rocklin and the Sunset Industrial Area and will safely and more efficiently pleted by November 2010. Sunset Blvd., Intersection, interchange being con-It is funded by the Highway enhance safety both Sunset Blvd., and to the Town of Loomis. Highway 65 Interchange spring of 2011. Sunset

Highway 65 corridor.

Appendices

1-1	Stormwater Website Content
1-2	Public Services New Web Page and e-Biz Newsletter Website Content
1-3	Wet Season 2010 Press Releases, Comparison and Articles
1-4	World Ocean Day Promotion
1-5	Pollution Prevention & Stormwater Booth Tracking
1-6	Integrated Pest Management Brochure
2-1	Volunteer Tracking Spreadsheet
2-2	Spring View Service Learning Inlet Photo
2-3	Clean Up Day Flyer
2-4	Recology Solid Waste Report
2-5	Community Service Day Flyer
4-1	Sample Construction Design Standards and Conditions of Approval





About Rocklin | City Services | Calendar |

FAQ | E-Resources Contact Us

Go

Most Visited



Online Guide for Residents



Online Guide for Businesses **D**



Online Guide for Visitors



City Services

Virtual Rocklin



Current Agenda Packets

Municipal Code

E-Payment | RecDirect

Alarm Program

Business License Renewal



City Council



Scott Yuill Mayor George Magnuson Vice Mayor Kathy Lund Councilmember Peter Hill Councilmember **Brett Storey** Councilmember



City Survey

Which of the following is safe to go down our City storm drains?

- Lawn fertilizer
- Oil (motor, cooking, etc.)
- Paint
- Chlorinated pool water

City News

Vote in the Consolidated General Election on Tuesday, November 2



Let your voice be heard and make sure to vote in the consolidated general election on Tuesday, November 2, 2010 in Placer County. Polls are open from 7:00 a.m. to 8:00 p.m. Lookup Your Polling Place

More...

Residents, Businesses Can Help Improve Local Water **Quality During the Wet Season**



Rocklin residents and businesses can help keep our creeks & streams clean during the upcoming wet season. Water, debris, and chemicals which go down the gutter/street drains flow directly into our creeks and streams. Find out how you can help

improve water quality in Rocklin.

More...

Applications open for City of Rocklin Commissions, **Boards & Committees**



Interested in serving on a City of Rocklin committee, board or commission? The City of Rocklin is seeking applications from residents interested in serving four-year terms on a variety of City Committees,

Boards and Commissions.

More...

View Local Art at the Autumn Art Studios Tour, November 12-14



The Arts Council of Placer County and the City of Rocklin presents Autumn Art Studios Tour, November 12 - 14, 2010 at Finnish Temperance Hall in Rocklin. Admission is \$10 and includes an art tour map.

More...

Shoot the Rock Basketball for Fun, Teamwork



Registration is underway for Shoot the Rock! Shoot the Rock Basketball is a co-ed recreational league that offers boys and girls an opportunity to learn fundamentals,

Parks & Recreation



Recreation Guide Preschool · Kids Junction Teen Programs **Facility Rentals** Sports • More

Calendar

	No	oven	nber	20	10	
Su	M	Tu	W	Th	F	Sa
	1	2	3	4	5	6
7	8	9	10	11	12	13
14	15	16	17	18	19	20
21	22	23	24	25	26	27
28	29	30				
	Today					

City Events

Tue., Nov 2, 2010

All Day Event

Election Day - Don't Forget to VOTE!

6:30 PM

Planning Commission Meeting

Fri., Nov 5, 2010

All Day Event City Administrative Offices Closed

More Events..

Cool Clicks



Money Magazine Names Rocklin in Top 100 Best **Places to Live** Read more



Page 1

Only rain down the storm drain

Vote!

Rocklin Weather

5-Day Forecast | More Weather

Council Agenda / Minutes

Rent a Facility

RFP & Bid Notices

Public Hearing Notices

Recreation Guide

Maps and Directions

teamwork and sportsmanship. More...

Is Transit Taking You Where You Want to Go? Attend a Workshop and Submit Your Feedback



The Placer County Transportation Planning Agency (PCTPA) wants your comments on unmet transit needs (bus and dial-a-ride) that may exist in Placer County. Submit your comments at a public workshop on Wednesday, November 3, 2010, at 1:30

p.m. in the Rocklin Council Chambers.

More...

Archives...

Economic Stimulus Sign Program View Sign Program Details

At a Glance

2010 Employment	24,400
2010 Labor Force	26,600
2010 Unemployment	
Rate	8.3%
2010 Population	56,019
2009 Median Age	35.2
2009 Median Household Income	\$84,011
2010 Median Home Price	\$262,500

© City of Rocklin, 3970 Rocklin Road, Rocklin, CA, 95677 | Placer County Phone 916.625.5000 | Fax 916.625.5095 | TTY 916.632.4013



Website Comments & Questions | Privacy Policy | Low-Graphics Version

Rocklin









Go

Homepage > News > News Details

About Rocklin

Home







News Details

Residents, Businesses Can Help Improve Local Water Quality During the Wet Season



| City Services | Calendar | FAQ | E-Resources

It has been a wonderful, warm autumn, but it is time again to consider ways Rocklin residents and business can improve water quality in our local creeks and streams during the upcoming wet season.

Contact Us

Did You Know?

Water, debris, and chemicals which go down the gutter/street drains do **not** go to a wastewater treatment plant—they flow directly into our creeks and streams. This

debris harms Rocklin's waterways, which are salmon and trout habitats and part of the Dry Creek and Pleasant Grove watersheds.

What You Can Do

Rocklin residents and businesses can help keep our creeks & streams clean. Following are ways to participate:

Conserve Water

- Use automatic irrigation systems.
- Set your irrigation system to "Off" or "Rain" when the rainy weather starts in earnest.
- Be sure not to over-water.
- Plant native and drought-tolerant plants.

Use Landscaping Chemicals Carefully

- Apply lawn/landscape chemicals per package instructions.
- Do not over-water after using chemicals and do not use chemicals right before rain is expected.
- Choose "green" alternatives for controlling pests, such as lady bugs and non-toxic chemicals.

Properly Dispose of Waste

- Always throw garbage in a designated receptacle.
- Sweep driveways and sidewalks instead of hosing them off.
- Put leaves and grass clippings in the green waste bin or compost.
- Never rinse yard-care equipment or flush debris into the gutter.
- Never flush paint, household chemicals, solvents, or similar hazardous household waste into the gutter.
- Dispose of hazardous household waste by taking it to a City sponsored collection event
 or to the <u>Materials Recovery Facility (MRF)</u>. Watch for information on <u>Rocklin Clean Up</u>
 <u>Day</u> in April 2010 and check the City's website for additional community events this
 winter.
- After the holidays, take your undecorated, dry Christmas tree to a <u>designated drop-off location</u>.
- Properly dispose of pet waste in a garbage can or flush it down a toilet.
- Re-use plastic bags for pet waste or purchase pet-waste bags from your local pet store. Get a free "Bags on Board" pet waste bag canister when you get a <u>new or renewed</u> <u>dog license</u> from the City of Rocklin. <u>View the PDF flyer for "Bags on Board."</u>

Recycle

- In Rocklin, you can throw recyclables directly in the garbage—no need to sort or separate!
 Recyclables are diverted out of the landfill at the MRF.
- Do not throw used household batteries into the garbage. Bring batteries to a <u>local collection site</u> and look for the green collection tubes.

Properly Drain Swimming Pools

Return to Previous Page

 Do not drain swimming pools or spas directly into the gutter. Even small amounts of chlorine can upset the balance of plant and animal life in creeks and streams.

Do Even More

- Participate in annual spring Creek Week activities.
- Adopt an Inlet (contact the <u>Public Works</u> Department) to help keep Rocklin's waterways clean.
- Volunteer to help with the annual acorn harvest and planting (contact the <u>Public Works</u> Department).
- Check out the City of Roseville's Green Living Workshops at the <u>Utility Exploration Center</u>.
- · Visit the STAR ECO Station's Storm Drain Exhibit.
- Report illegal dumping by calling the Public Works Department at 916.625.5500 or by sending a message through the City's webpage.

For more information about how you help make an impact to improve water quality in our local creeks and streams view the full press release or contact Dara Dungworth, Stormwater Coordinator, at 916.625.5160.



© City of Rocklin, 3970 Rocklin Road, Rocklin, CA, 95677 | Placer County Phone 916.625.5000 | Fax 916.625.5095 | TTY 916.632.4013



Website Comments & Questions | Privacy Policy | Low-Graphics Version

CITY OF ROCKLIN PRESS RELEASE



For Immediate Release Date 10/18/10

Contact: Kent Foster, Director of General Services, 916-625-5500 Dara Dungworth, Stormwater Coordinator, 916-625-5160

ROCKLIN RESIDENTS AND BUSINESSES CAN IMPROVE LOCAL WATER OUALITY DURING THE WET SEASON

It has been a wonderful, warm autumn, but it is time again to consider ways Rocklin residents and business can improve water quality in our local creeks and streams during the upcoming wet season. Storm water, debris, and chemicals that go down the gutter and into street and parking lot drains *do not go to a wastewater treatment plant*—it all flows directly into our creeks and streams. Rocklin's waterways are important salmon and trout habitat and are part of the Dry Creek and Pleasant Grove watersheds.

Conserve water

- Use automatic irrigation systems to water landscaping for shorter periods only as needed when the weather is cooler and the days are shorter.
- Remember to set your irrigation system to Off or Rain when the rainy weather starts in earnest.
- As always, be sure not to over water—over watering can send additional sediment and chemicals into the storm drain system that contaminate the creeks and streams.
- For more information visit **Placer County Water Agency's Water Use Efficiency** webpage at: http://www.pcwa.net/level3/efficiency.html.
- Plant native and drought-tolerant plants. For information about these plants and where to
 buy them visit The Garden Spot at http://www.bewaterwise.com. For an online
 California native plant landscape design tool visit
 http://www.mynativeplants.com/site.

Use landscaping chemicals carefully

- Apply lawn care and other landscape chemicals per package instructions.
- Save money, too! Do not over water after using chemicals and do not use chemicals right before a rain is expected—more of the chemicals are washed into the storm drain system and creeks and do not stay around to do their job in the landscape.
- Choose alternatives to control pests such as lady bugs and non-toxic chemicals.
- For more information visit the Our Water Our World website at www.ourwaterourworld.org.

Properly dispose of pet waste

- **Scoop the Poop!** All dogs in Rocklin receive a <u>free</u> Bags on Board **While Supplies Last** pet waste bag canister when they get a new or renewed dog license. All dogs in Rocklin must be licensed. For more information visit the **City's Pet Waste** webpage at http://www.rocklin.ca.us/government/works/pollution/pet_waste.asp.
- Whether you are at home or out for some exercise, *pick up after your pet every time*—bacteria in pet waste can make people sick and pollute our creeks and streams.
- Throw pet waste in a garbage can or flush it down a toilet—never wash it into landscaping or the gutter.

Properly dispose of household waste

- Always throw garbage in a designated receptacle.
- Always sweep driveways and sidewalks instead of hosing them off. Put leaves and grass clippings in the green waste bin or compost.
- Never rinse yard-care equipment or flush yard waste or debris into the gutter.
- Never flush paint, household chemicals, solvents, and similar hazardous household waste into the gutter.
- After the holidays, take your undecorated, dry Christmas tree to a designated drop-off location. Check the **City's website** for details on locations closer to the holidays.
- Dispose of hazardous household waste by
 - o taking it to a City-sponsored collection event. Watch for information on **Rocklin** Clean Up Day in April 2011 and check the City's website for additional community events this winter.
 - o **donating** it to a school or charitable organization that is collecting it for a fundraiser.
 - o taking it to the Materials Recovery Facility (MRF) run by the Western Placer Waste Management Authority (WPWMA), for more information visit the **WPMPA** website at http://www.wpwma.com.

Recycle

- In Rocklin, you can throw recyclables directly in the garbage—no need to sort or separate!—they are diverted out of the landfill at the MRF. For more information check out www.OneBigBin.com to see how it works.
- Used household batteries can not go in the garbage! Bring them to a local collection site and look for the collection tubes. For a list of collection sites visit the **City's Recycling** webpage at http://www.rocklin.ca.us/residents/new_to_the_city/recycling.asp

Properly drain swimming pools

- Do not drain swimming pools or spas directly into the gutter—even small amounts of chlorine can upset the balance of plant and animal life in creeks and streams.
- For more information visit the City's Pool Water webpage at http://www.rocklin.ca.us/government/works/pollution/pool_water.asp.

Do Even More

- Join your neighbors and volunteer for Rocklin's annual **Community Service Day** on October 23. Get more information at http://www.rocklin.ca.us/communityserviceDay/.
- Participate in annual Creek Week activities sponsored by the Dry Creek Conservancy. Get more information at http://www.creekweek.org/.

- Contact Public Works to volunteer to **Adopt an Inlet**. Adopters can be families, Scout groups, churches, classrooms, businesses, anyone! Be a part of keeping Rocklin's waterways clean and healthy!
- Visit the **STAR ECO Station's Storm Drain Exhibit**. Visit their website at http://www.ecostation.org/.
- **Report illegal dumping** by calling the Public Works Department at 916-625-5500 or by going to the City's webpage (http://www.rocklin.ca.us/government/works/report.asp) and sending an email message.
- Check out the City of Roseville's **Green Living Workshops** at the Utility Exploration Center. Go to www.roseville.ca.us/explore.
- Volunteer to help with the **annual acorn harvest** and planting. The City is "growing" their native plant nursery and always needs extra hands to help care for the oak seedlings and other native sprouts. Contact Public Works to find out what is happening in the nursery.

###





About Rocklin | City Services | Calendar | FAQ | E-Resources

Contact Us

Go

Most Visited



Online Guide for Residents



Online Guide for Businesses **D**



Online Guide for Visitors



City Services

Virtual Rocklin



Current Agenda Packets

Municipal Code

E-Payment | RecDirect

Alarm Program

Business License Renewal

Report a Problem or Submit a Comment 3

City Council



George Magnuson Mayor **Brett Storey** Vice Mayor Peter Hill Councilmember Diana Ruslin Councilmember Scott Yuill Councilmember



City Survey

What is your favorite Parks & Recreation summer sport?

- Basketball
- Soccer
- Softball
- Volleyball
- Other

City News

Are You Doing Your Part to Improve Local Water **Quality During the Dry Season?**



As the rainy season finally comes to a close for Spring 2011, it is time to consider ways Rocklin residents and business can improve water quality in our local creeks and streams during the dry season.

More...

May is Bike Month - Will Your Miles Be Counted?



May is Bike Month! Whether you're a seasoned cyclist or just beginning, become a part of the region's most celebrated bicycle promotions. Your participation is just a click away on MayisBikeMonth.com. More...

Office of Long-Term Planning and Sustainability Created



The City of Rocklin is pleased to announce the creation of the Office of Long-Term Planning and Sustainability. Under the direction of the City Manager, this Office will coordinate and monitor activities associated with economic and social development.

More...

Rocklin's 2011 Summer Recreation Guide



Plan ahead for summer fun! Check out the City of Rocklin Summer 2011 Recreation Guide for information on all City of Rocklin Parks and Recreation programs scheduled between May and August 2011. Download it now (PDF)

More...

Two Rocklin Businesses First in Placer Green Business **Program**



In February 2011, two Rocklin businesses were the first to receive certifications from the newly launched Placer Green Business Recognition Program. The certification was

Parks & Recreation



Recreation Guide Preschool · Kids Junction Teen Programs **Facility Rentals** Sports • More

Calendar

			Ma	y 20)11		
	Su	M	Tu	W	Th	F	Sa
	1	2	3	4	5	6	7
	8	9	10	11	12	13	14
	15	16	17	18	19	20	21
	22	23	24	25	26	27	28
	29	30	31				
Ĺ			T	oda	У		

City Events

Fri., May 20, 2011

All Day Event City Administrative Offices Closed

7:00 AM - 8:00 AM Rocklin Redevelopment Citizens Advisory Committee meeting

12:00 PM City Council Budget **Hearings**

More Events...

Cool Clicks



Money Magazine Names Rocklin in Top 100 Best **Places to Live** Read more



Vote!

Rocklin Weather

earned by taking voluntary actions to conserve energy & water, as well as reduce pollution and solid waste generated by their operations.

More...

MOI E...

5-Day Forecast | More Weather

Council Agenda / Minutes

Rent a Facility

RFP & Bid Notices

Recreation Guide

Maps and Directions

Public Hearing Notices

2011 State of the City Address Video, Audio Available



City Manager Rick Horst delivered the City of Rocklin's annual State of the City Address Friday, March 25, 2011. The address was given at Blue Oaks Cinema in Rocklin.
Listen to the State of the City Addresss 2011 podcast or watch the video.

More...

Planning an Event? Rent a Facility



The City of Rocklin offers facilities for every need, from weddings, receptions and banquets to parties, meetings and conferences.

More...

Spiketown 2011 - Spring & Summer Volleyball Programs



Calling all volleyball enthusiasts! The City of Rocklin invites you to join adult and youth volleyball leagues this spring & summer.

More...

Archives...



© City of Rocklin, 3970 Rocklin Road, Rocklin, CA, 95677 | Placer County Phone 916.625.5000 | Fax 916.625.5095 | TTY 916.632.4013



Website Comments & Questions | Privacy Policy | Low-Graphics Version

Economic Stimulus Sign Program View Sign Program Details

more

At a Glance

2011 Employment	24,000
2011 Labor Force	26,200
2011 Unemployment	
Rate	8.2%
2010 Population	56,019
2009 Median Age	35.2
2009 Median Household Income	\$84,011
2011 Median Home Price	\$246,250









Go

Homepage > News > News Details

Home







Are You Doing Your Part to Improve Local Water Quality During the Dry Season?



About Rocklin | City Services | Calendar | FAQ | E-Resources

As the rainy season finally comes to a close for Spring 2011, it is time to consider ways Rocklin residents and business can improve water quality in our local creeks and streams during the dry season.

Contact Us

Did You Know?

Small changes in household chores, for example, can make a difference! Water, debris, and chemicals that go down the gutter and into the street and parking lot. Drains do not go

to a wastewater treatment plant—it all flows directly into our creeks and streams. Rocklin's waterways are salmon and trout habitat and are part of the Dry Creek and Pleasant Grove watersheds.

🔁 Full Press Release - Rocklin Residents and Businesses Can Improve Local Water **Quality During the Dry Season**

What You Can Do

Rocklin residents and businesses can help keep our creeks & streams clean. Following are ways to participate in keeping Rocklin's waterways clean:

Conserve Water

- Use automatic irrigation systems.
- · Water landscaping in the early morning or after dark.
- Be sure not to over-water.
- Plant native and drought-tolerant plants.

Use Landscaping Chemicals Carefully

- Apply lawn/landscape chemicals per package instructions.
- Do not over-water after using chemicals.
- Choose "green" alternatives for controlling pests, such as lady bugs and non-toxic chemicals.

Properly Dispose of Waste

- Always throw garbage in a designated receptacle.
- · Sweep driveways and sidewalks instead of hosing them off.
- Never rinse yard-care equipment or flush debris into the gutter.
- · Never flush paint, household chemicals, solvents, or similar hazardous household waste into the gutter.
- Dispose of hazardous household waste by taking it to a City sponsored Universal Waste event or to the Materials Recovery Facility (MRF).
- Properly dispose of pet waste in a garbage can or flush it down a toilet.
- Re-use plastic bags or purchase pet-waste bags from your local pet store.

Recycle

- In Rocklin, we have "One Big Bin," which means you can throw recyclables directly in the garbage—no need to sort or separate! Recyclables are diverted out of the landfill at the MRF.
- Do not throw used household batteries into the garbage. Bring batteries to a <u>local</u> <u>collection site</u> and look for the green collection tubes.

Properly Drain Swimming Pools

Do not drain swimming pools or spas directly into the gutter. Even small amounts of chlorine can upset the balance of plant and animal life in creeks and streams.

Return to Previous Page

Do Even More

- Participate in annual <u>Creek Week</u> activities.
- Adopt-an-Inlet Great for clasrooms, Scout Troops, and service organizations.
- Visit the <u>STAR ECO Station's Storm Drain Exhibit</u> and explore a life-size stormwater pipe.
- Volunteer any time of year by contacting Dara Dungworth at 916.625.5160 or at dara.dungworth@rocklin.ca.us.
- Visit the City's Pollution Prevention and Stormwater Education Booth at <u>Evening-in-the-Park</u>, <u>Woofstock</u>, <u>Hot Chili Cool Cars</u> and <u>Community Service Day</u>.
- Report illegal dumping by calling the Public Works Department at 916.625.5500 or by sending a message through the City's webpage.



© City of Rocklin, 3970 Rocklin Road, Rocklin, CA, 95677 | Placer County Phone 916.625.5000 | Fax 916.625.5095 | TTY 916.632.4013



Website Comments & Questions | Privacy Policy | Low-Graphics Version

CITY OF ROCKLIN PRESS RELEASE



For Immediate Release Date 5/13/11

Contact: Dara Dungworth, City of Rocklin Stormwater Coordinator, 916-625-5160

ROCKLIN RESIDENTS AND BUSINESSES CAN IMPROVE LOCAL WATER QUALITY DURING THE DRY SEASON

As the rainy season finally comes to a late close for Spring 2011, it is time to consider ways Rocklin residents and business can improve water quality in our local creeks and streams during the dry season. Small changes in household chores, for example, can make a difference! Water, debris, and chemicals that go down the gutter and into the street and parking lot drains *do not go to a wastewater treatment plant*—it all flows directly into our open space, creeks and streams. Rocklin's waterways are salmon and trout habitat and are part of the Dry Creek and Pleasant Grove watersheds. Be part of Rocklin's Pollution Solution!

Conserve water

- Use automatic irrigation systems to water landscaping for shorter periods only as often as necessary.
- Only water landscaping in the early morning or after dark to reduce evaporation.
- Be sure not to over water—over watering can send additional sediment and chemicals into the storm drain system that contaminate the creeks and streams.
- For more information visit Placer County Water Agency's Water Use Efficiency webpage at: www.pcwa.net/level3/efficiency.html.
- Plant native and drought-tolerant plants. For information about these plants and where to buy them visit The Garden Spot at www.bewaterwise.com. For an online California native plant landscape design tool visit www.mynativeplants.com/site.

Use landscaping chemicals carefully

- Apply lawn care and other landscape chemicals per package instructions.
- Do not over water after using chemicals—more of the chemicals are washed into the storm drain system and creeks—and they do not stay around to do their job.
- Choose alternatives to control pests such as lady bugs and non-toxic chemicals.
- For more information visit the Our Water Our World website at www.ourwaterourworld.org.

Properly dispose of pet waste

- Pick up after your pet every time—bacteria in pet waste can make people sick and pollute our creeks and streams.
- Re-use plastic bags or purchase biodegradable bags from your local pet store.

- Throw pet waste in a garbage can or flush it down a toilet—never wash it into landscaping or the gutter.
- Get a free Bags on Board pet waste bag dispenser when you get a new or renewed dog
 license! In the City of Rocklin, all dogs over the age of four months must be licensed.
 For more information visit
 www.rocklin.ca.us/government/police/records/permits n licenses/animal licenses/d
 efault.asp.

Properly dispose of household waste

- Always throw garbage in a designated receptacle.
- Recycle whenever possible.
- Sweep driveways and sidewalks instead of hosing them off. Put leaves and grass clippings in the garbage or compost.
- Never rinse yard-care equipment or flush debris into the gutter.
- Never flush paint, household chemicals, solvents, and similar hazardous household waste into the gutter.
- Dispose of hazardous household waste by
 - taking it to a City sponsored Universal Waste event.. For more information visit the
 City's Recycling webpage at
 www.rocklin.ca.us/residents/new to the city/recycling.asp.
 - taking it to the Materials Recovery Facility (MRF) run by the Western Placer Waste Management Authority (WPWMA). For more information visit the WPMPA website at www.wpwma.com.

Recycle

- In Rocklin, we have **One Big Bin**. That means you can throw recyclables directly in your garbage toter or can—no need to sort or separate!—they are diverted out of the landfill at the MRF. For more information go to www.OneBigBin.com
- Used household batteries can not go in the garbage! Bring them to a local collection site
 and look for the green collection tubes. For a list of collection sites visit the City's
 Recycling webpage at www.rocklin.ca.us/residents/new to the city/recycling.asp

Properly drain swimming pools

- Do not drain swimming pools or spas directly into the gutter—even small amounts of chlorine can upset the balance of plant and animal life in creeks and streams.
- For more information visit the City's Pool Water webpage at www.rocklin.ca.us/government/works/pollution/pool water.asp.

Do Even More

- Mark your calendar for fun! Come out to one or all of these community events and visit the City's Pollution Prevention and Stormwater Education Booth:
 - Evening in the Park, hosted by Rocklin Area Chamber of Commerce. Four Summer Friday evenings at Johnson-Springview Park. Get more information at <u>www.rocklinchamber.com</u>.

- Woofstock, Placer County's premier canine event. Sunday, August 28, 2011 at Johnson-Springview Park. Get more information at www.firststepsportsmarketing.com.
- Hot Chili Cool Cars, hosted by Rocklin Area Chamber of Commerce. Saturday, September 17, 2011 in downtown Rocklin. Get more information at www.rocklinchamber.com.
- o Rocklin's fourth annual **Community Service Day** on October 22, 2011. Get more information at www.rocklin.ca.us/communityserviceDay.
- Participate in annual Creek Week activities. Get more information at www.creekweek.org.
- **Volunteer** individually or as a group any time of the year by contacting Dara Dungworth at 916-625-5160 or dara.dungworth@rocklin.ca.us
- Adopt-an-Inlet. Great for classrooms, Scout Troops, church and service organizations, and businesses! Access "adoption paperwork" at www.rocklin.ca.us/government/works/pollution/default.asp.
- Visit the **STAR ECO Station's Storm Drain Exhibit** and explore a life-size stormwater pipe! Visit their website at www.ecostation.org.
- Report illegal dumping by calling the Public Works Department at 916-625-5500 or by going to the City's webpage at www.rocklin.ca.us/government/works/report.asp and sending an email message.

Appendices

1-1	Stormwater Website Content
1-2	Public Services New Web Page and e-Biz Newsletter Website Content
1-3	Wet Season 2010 Press Releases, Comparison and Articles
1-4	World Ocean Day Promotion
1-5	Pollution Prevention & Stormwater Booth Tracking
1-6	Integrated Pest Management Brochure
2-1	Volunteer Tracking Spreadsheet
2-2	Spring View Service Learning Inlet Photo
2-3	Clean Up Day Flyer
2-4	Recology Solid Waste Report
2-5	Community Service Day Flyer
4-1	Sample Construction Design Standards and Conditions of Approval







About Rocklin | City Services | Calendar | FAQ | E-Resources

Contact Us

Gο

Most Visited



Online Guide for Residents



Online Guide for Businesses **D**



Online Guide for Visitors



City Services

Virtual Rocklin



Current Agenda Packets

Municipal Code

E-Payment | RecDirect

Alarm Program

Business License Renewal

Report a Problem or Submit a Comment 🔫

City Council



George Magnuson Mayor **Brett Storey** Vice Mayor Peter Hill Councilmember Diana Ruslin Councilmember Scott Yuill Councilmember



City Survey

What is your favorite Parks & Recreation summer sport?

- Basketball
- Soccer
- Softball
- Volleyball
- Other

City News

Are You Doing Your Part to Improve Local Water Quality During the Dry Season?



Do you water plants in the early morning, or after dark? Do you sweep driveways instead of hosing them off? Do you recycle your batteries? Small changes can make a difference in improving water quality in our

local creeks and streams.

Children's World Ocean Day Saturday, June 4



Bring the kids to Children's World Ocean Day on Saturday, June 4, 2011 from 11:00 a.m. - 3:00 p.m. Enjoy ocean-themed fun and games including hands-on science experiments, art projects, films, and tours,

as well as presentations by Lincoln Shaw, crewmember on TV's Animal Planet show "Whale Wars."

More...

Water Play Areas to Open Mid-June



The City of Rocklin operates seasonal water play areas at Lone Tree, Memorial and Whitney Parks. The spray features will remain closed until mid-June due to water shortage as a result of a Placer County Water Agency (PCWA) canal failure.

May is Bike Month - Will Your Miles Be Counted?



May is Bike Month! Whether you're a seasoned cyclist or just beginning, become a part of the region's most celebrated bicycle promotions. Your participation is just a click away on MayisBikeMonth.com. More...

Office of Long-Term Planning and Sustainability Created



The City of Rocklin is pleased to announce the creation of the Office of Long-Term Planning and Sustainability. Under the direction of the City Manager, this Office will coordinate and monitor activities associated

Parks & Recreation



Recreation Guide Preschool · Kids Junction Teen Programs **Facility Rentals** Sports • More

Calendar

			y 20			
Su	M	Tu	W	Th	F	Sa
1	2	3	4	5	6	7
8	9	10	11	12	13	14
	16					
22	23	24	25	26	27	28
29	30	31				
		T	oda	У		

City Events

Tue., May 24, 2011 6:00 PM

City Council Meeting

Fri., May 27, 2011

All Day Event City Mandatory Furlough Day

Mon., May 30, 2011

All Day Event Memorial Day - City Offices

More Events...

Cool Clicks

Closed



Money Magazine Names Rocklin in Top 100 Best **Places to Live** Read more

Vote!

with economic and social development. More...

Rocklin Weather

5-Day Forecast | More Weather

Council Agenda / Minutes

Rent a Facility

RFP & Bid Notices

Recreation Guide

Maps and Directions

Public Hearing Notices

Rocklin's 2011 Summer Recreation Guide



Plan ahead for summer fun! Check out the City of Rocklin Summer 2011 Recreation Guide for information on all City of Rocklin Parks and Recreation programs scheduled between May and August 2011. <u>Download it now (PDF)</u>

More...

Two Rocklin Businesses First in Placer Green Business Program



In February 2011, two Rocklin businesses were the first to receive certifications from the newly launched Placer Green Business Recognition Program. The certification was earned by taking voluntary actions to

conserve energy & water, as well as reduce pollution and solid waste generated by their operations.

More...

2011 State of the City Address Video, Audio Available



City Manager Rick Horst delivered the City of Rocklin's annual State of the City Address Friday, March 25, 2011. The address was given at Blue Oaks Cinema in Rocklin. Listen to the State of the City Addresss 2011 podcast or watch the video.

More...

Archives...



© City of Rocklin, 3970 Rocklin Road, Rocklin, CA, 95677 | Placer County Phone 916.625.5000 | Fax 916.625.5095 | TTY 916.632.4013

Website Comments & Questions | Privacy Policy | Low-Graphics Version



more

At a Glance

2011 Employment	24,000
2011 Labor Force	26,100
2011 Unemployment	
Rate	7.9%
2010 Population	56,019
2009 Median Age	35.2
2009 Median Household Income	\$84,011
2011 Median Home Price	\$246,250









Print



| City Services | Calendar | FAQ | E-Resources

Contact Us

Go

Homepage > News > News Details

About Rocklin



×

Online Guide for Businesses \blacktriangleright

Residents

Online Guide for Visitors \blacktriangleright

Online Guide to City Services **D**

News Details

Children's World Ocean Day Saturday, June 4



STAR ECO Station, in partnership with the City's Stormwater Management Program, invites families to come to Children's World Ocean Day on Saturday, June 4, 2011 from 11:00 a.m. to 3:00 p.m.

Enjoy all kinds of ocean-themed fun including hands-on science experiments, games, ocean-themed art projects, films, and

tours of the Eco Station Rescue Facility. Come learn what you can do in Rocklin to help protect our local watersheds and the deep ocean, too.

梵 <u>Children's World Ocean Day - Printable Flyer</u>

As seen on the Animal Planet TV show "Whale Wars," meet Lincoln Shaw, crewmember aboard the ship the "Bob Barker." Lincoln will give two presentations, as well as share his experiences and educational photographs from his time with the Sea Shepherd's Antarctic Whale Defense Campaign.

Know & Go

What: Children's World Ocean Day When: Saturday, June 4, 2011 Time: 11:00 a.m. to 3:00 p.m.

Where: STAR ECO Station, 4465 Granite Drive, Rocklin

Admission: \$6 Adults; \$4 Children & Seniors; Children under 2 years old are free

If you have questions about Children's World Ocean Day please contact STAR ECO Station at 916.632.8347.





World Ocean Day 2011





Youth: The Wave of the Future!





STAR Eco Station Environmental Children's Museum & Exotic Wildlife Rescue Facility with the City of Rocklin are joining over 800 leading aquariums, zoos and conservation organizations around the globe to host the 5th Annual Children's World Ocean Day Celebration on Saturday, June 4th, 2011. This global celebration is a United Nations sanctioned event to bring awareness to the state of our world's oceans, the plight of all sea creatures and to teach what we can do here and now to help protect this amazing and life giving resource. Families can have fun with hands-on science experiments, games, ocean themed art projects, activities, films and tours of the Eco Station Rescue Facility.

SPECIAL GUESTS from TV's....









There will be two presentations by Lincoln Shaw, volunteer crew member aboard the ship, the "Bob Barker" at 12 & 2pm. Lincoln will share personal photographs and share his experiences with the SEA SHEPHERD's Antarctic Whale Defense Campaign.

Saturday, June 41 11am to 3pm

\$6 Adults (16yrs +)
\$5 Children & Seniors
Children 2yrs & younger
are free!

STAR ECO STATION KEEPIN' IT WILD LINCOLN SHAW, spent almost three months helping disrupt the Japanese whaling fleet in Antarctica as a volunteer for the Sea Shepherd Conservation Society (SSCS). As a member of the crew aboard the "Bob Barker", he dealt with violent storms in the Southern Ocean, where swells reached as high as 50 feet, sustained winds of 50 to 60 mph, plus confrontations with the Japanese whaling fleet and watching the Sea Shepherd's boat the "Ady Gil" being rammed by a Japanese whaler and ultimately sunk. Surrounded by frozen beauty, Shaw took photographs throughout his journey, and will tell his story of what happened aboard the "Bob Barker's" latest whale defense campaign.

NOTE: No whales were killed during his watch and no brutal images will be shown during his presentations.

STAR ECO STATION ENVIRONMENTAL CHILDREN'S MUSEUM & EXOTIC WILDLIFE RESCUE FACILITY
4465 GRANITE DRIVE, #700, ROCKLIN, CALIFORNIA 95677 (916) 632-8347

WWW.ECOSTATION.ORG

Appendices

1-1	Stormwater Website Content
1-2	Public Services New Web Page and e-Biz Newsletter Website Content
1-3	Wet Season 2010 Press Releases, Comparison and Articles
1-4	World Ocean Day Promotion
1-5	Pollution Prevention & Stormwater Booth Tracking
1-6	Integrated Pest Management Brochure
2-1	Volunteer Tracking Spreadsheet
2-2	Spring View Service Learning Inlet Photo
2-3	Clean Up Day Flyer
2-4	Recology Solid Waste Report
2-5	Community Service Day Flyer
4-1	Sample Construction Design Standards and Conditions of Approval



×

×

Community/watershed health; recycling--OBB; acorns & oaks; kids creek game

General watershed health (info from Conservancy, Roseville); kids creek

game

Placer County, Dry Creek

water cycle, watershed, world ocean health, Sea Shephard

300 and whaling

STAR Education/ Eco Station

06/04/2011 STAR, Rocklin

World Ocean Day

1,000 Kids Night

Rocklin Chamber of Commerce

06/10/2011 Johnson-Springview, Rocklin

Evening in the Park

Appendix 1-5 Pollution Prevention & Stormwater Booth Tracking

Children's Education about

Health

5,000

City of Roseville

04/16/2011 Mahany Park, Roseville

Stormwater Management Program Pollution Prevention and Stormwater Education Booth Tracking City of Rocklin

						Bags on	EPA OBB/ Coloring Stormwate	OBB/ Trash Stormwater Drain Inlet Talker T-	Trash Talker T-
Year/Event Name Da	Date Location	Sponsor At	Attendance Theme	Booth Message	OBB Signage	Board	Books Buttons	Tatoos	shirts
2008-2009									
Step up to Health Picnic	06/03/2010 Clover Valley Park	City Parks and Rec	250 Community & personal health	Community/watershed health; recyclingOBB	street banner + A- frame	×			
-			Children's Education about water cycle, watershed, world)					
World Ocean Day	06-Jun-10 STAR, Rocklin	STAR Edcuation/Eco Station	ocean health, grand opening of 500 storm drain exhibit	f General Watershed Health	street banner + A- frame	×			
		total	750						
Booth give aways: Bags on Board	board								
2003-2010				Community/watershed health;	street banner + A-				
Step up to Health Picnic	09/02/2009 Monument Springs Park	City Parks and Rec	250 Community & personal health	recyclingOBB	frame	×			
Woofstock	09/13/2009 Johnson-Springview, Rocklin	FirstStepSportsMarketing	4,500 All dogs	Scoop the Poop; watershed health		×			
;;;;;;;;;;;;;;;;;;;;;;;;;;;;;;;;;;;;;;		- - - -	-	Community/watershed health;					
Hot Chill Cool Cars	U9/19/2009 Downtown Rocklin	Rocklin Chamber of Commerce	12,000 Local car snow & chill contest	recyclingUBB; kids creek game General watershed health (info from	A-rrame	×	×		
مئومطواه فينطوناه فيتعطواها			O total in in it is a constant of the constant	Placer County, Dry Creek					
the Earth	04/17/2010 Mahany Park, Roseville	City of Roseville	4,500 Health	game		×	×		
				Community/watershed health;					
KidsFest	05/16/2010 Whitney Park	FirstStepSportsMarketing	2,000 All things for 2-6 year olds	recyclingOBB; kids creek game General watershed health (info from		×	× ×	×	×
			Children's Education about	Placer County, Dry Creek					
()			water cycle, watershed, world	Conservancy, Roseville); kids creek					
World Ocean Day	U6/U6/2010 STAR, ROCKIIN	STAR Education/ Eco Station	300 ocean nealth, Gulf oil spill	game Comminity/watershed health:		×	× ×	×	×
Evening in the Park	06/11/2010 Johnson-Springview, Rocklin	Rocklin Chamber of Commerce	1,000 Kids Night	recyclingOBB; kids creek game		×	× ×	×	×
Booth give aways: CalEPA (total 26,550 Booth give aways: CaIEPA Coloring/Activity Book, USEPA Crossword/Placemat, Bags on Board, One Big Bin buttons, City of Rocklin Stormwater Watcher buttons	total mat, Bags on Board, One Big Bin butt	26,550 ons, City of Rocklin Stormwater Watcher butt	ons					

small banner + Asmall banner + Asmall banner frame frame recycling-OBB; kids creek game; sr Service Learning project list General watershed health (info from Placer County, Dry Creek Conservancy, Roseville; kids creek Community/watershed health; recycling--OBB; kids creek game Community/watershed health; recycling--OBB; kids creek game; s Service Learning project list Scoop the Poop; watershed health, Community/watershed health; recycling--OBB; kids creek game Community/watershed health; acorns & oaks Sustainable Living/Community 20,000 Local car show & chili contest 1,000 Teacher Appreciation 1,000 Dads' Night 4,000 All dogs 1,000 Safety Rocklin Chamber of Commerce Rocklin Chamber of Commerce Rocklin Chamber of Commerce Rocklin Chamber of Commerce FirstStepSportsMarketing 07/01/2310 Johnson-Springview, Rocklin 07/09/2010 Johnson-Springview, Rocklin 08/06/2010 Johnson-Springview, Rocklin 08/29/2010 Johnson-Springview, Rocklin 09/18/2010 Downtown Rocklin Placer County Celebrate the Earth Evening in the Park Evening in the Park Evening in the Park Hot Chili Cool Cars Woofstock

2010-2011

total 29,300
Booth give aways: CaIEPA Coloring/Activity Book, USEPA Crossword/Placemat, Bags on Board, One Big Bin buttons, City of Rocklin Stormwater Watcher buttons

This page intentionally left blank.

Appendices

1-1	Stormwater Website Content
1-2	Public Services New Web Page and e-Biz Newsletter Website Content
1-3	Wet Season 2010 Press Releases, Comparison and Articles
1-4	World Ocean Day Promotion
1-5	Pollution Prevention & Stormwater Booth Tracking
1-6	Integrated Pest Management Brochure
2-1	Volunteer Tracking Spreadsheet
2-2	Spring View Service Learning Inlet Photo
2-3	Clean Up Day Flyer
2-4	Recology Solid Waste Report
2-5	Community Service Day Flyer
4-1	Sample Construction Design Standards and Conditions of Approval



- weed eaters or other equipment that enable Avoid injury to trunks from lawn mowers, pests to gain footholds.
- Destroy diseased plant materials and clean up plant debris at the end of the season.
- by growing large, showy composite flowers for Encourage beneficial insects which kill pests them to land on and feed.
- leaf-eating caterpillars and other insects and is thuringiensis (Bt) is a bacterium that combats • Use alternative pesticides. Insecticidal soaps are effective against mealy bugs, whiteflies, scale and some other pests. Bacillus sold in garden stores.
- plants (e.g., tomatoes, peppers, eggplant) in the • Grow healthy plants. Pay attention to organic same location each year. Rotation prevents healthy plants. Don't grow closely related insect infestations, decreases the spread of matter, watering and other conditions for diseases and lessens the depletion of soil nutrients.



Did You Know?

Malathion is toxic to aquatic life at 340 parts per trillion.



Report Illegal Dumping

Our inspectors and maintenance crews are on the look-out for possible illegal system. To report an incident of illegal dumping into a storm drain, call the Department of General Services at dumping into the city storm drain (916) 625-5500 or click on the website at www.rocklin.ca.us Access Rocklin link on our



City of Rocklin Department of General Services 1081 Alvis Court • Rocklin, CA 95677

Phone: (916) 625-5500

Website: www.rocklin.ca.us

January, 2011



Integrated Pest Management



* for Yards

and Gardens



City of Rocklin

What Is IPM?

Integrated pest management (IPM) is a systematic approach to managing pests focusing on long-term prevention or suppression with minimal impact on human health and the environment.

Benefits of IPM Around the Home

- Reduces the need for pesticides by using several pest management methods.
- Balances proper and minimal use of chemical pesticides with the need to manage pests.
- Helps protect the environment from excessive or unnecessary pesticide applications.
- Well-maintained homes and lawns better withstand damage from pests.
- Everyone lives in a watershed. Pollution in local waterways will be reduced if the water leaving your home contains the least amount of pesticides possible.

Steps to Implement IPM

- Poutinely check around your home and landscaping for pests or signs of their activity. Check cabinets and other hard-to-reach places. Inspect during the day and at night, when some pests like cockroaches and mice are active. Examine new plants for insects, checking both sides of the leaves.
- Take action to manage pests using IPM methods.

- Identify the pest and decide if there really is a problem. Many things we may think of as pests may not be causing any harm. To determine whether you have a harmful pest, consult the UC Davis website at www.imp.ucdavis.edu or the Online Resources page of the Sacramento River Friendly Landscaping website at www.msa.saccounty.net/sactostormwater/RFL.
- Re-check those areas around your home where pests were a problem to see if they've been resolved.

Tips for Managing Pests

Below are some insect-specific IPM tips for managing common pests in and around your home, lawn and garden:

- Carpenter ants often excavate wet or damaged wood. Fix the problem that is causing the moist wood, then replace damaged wood. Obtain a bait specific for carpenter ants.
- Fleas can be removed by vacuuming regularly and placing the contents in an outdoor receptacle. Seek treatment for the infested animal, preferably by a veterinarian. Insect growth regulators, available in some flea control formulations, prevent fleas from maturing to adults.
- Bats eat hundreds of insects, including mosquitoes, each night. Inspect the exterior of your structure for openings larger than 1/4-inch in height and seal them; light your attic; offer a "bat house" away from areas of human activity; avoid direct contact.
- Flies can be minimized by fixing screens, eliminating breeding areas (garbage, grass piles) and hanging fly paper.

- *Mice* can be controlled by closing any openings in foundations that are larger than 1/4-inch in diameter, using a snap trap or glue board and keeping an energetic cat as a pet.
- Paper wasps control many caterpillars, aphids and other pests; they sting primarily when defending their nest. Knock down nests early in the season and scrape away attachment sites using a stick, broom or strong stream of water. Check weekly and repeat the process if necessary.
- Carpenter bees are gentle, beneficial pollinators. Keep trim wood painted or varnished, fill holes with putty in the fall and repaint or varnish; replace tunneled boards when they're no longer structurally sound.
- Aphids can be washed off with a strong jet of water.
- Grubs can be tolerable up to 10 per square foot (peel back one square foot of lawn to check). Try parasitic nematodes or milky spore disease, a bacterium that may reduce Japanese beetle grub populations when used with other management tactics.
- *Ticks* can be discouraged by keeping grassy areas mowed. Wear light-colored clothing tucked into socks at the ankles and check yourself regularly when outside and then at home. For ticks to transmit diseases, they must attach and feed for many hours.
- Structural issues: Check for dry rot; identify poor drainage around the foundation and leaking faucets or pipes that create excess moisture, promoting pest problems.



Appendices

1-1	Stormwater Website Content
1-2	Public Services New Web Page and e-Biz Newsletter Website Content
1-3	Wet Season 2010 Press Releases, Comparison and Articles
1-4	World Ocean Day Promotion
1-5	Pollution Prevention & Stormwater Booth Tracking
1-6	Integrated Pest Management Brochure
2-1	Volunteer Tracking Spreadsheet
2-2	Spring View Service Learning Inlet Photo
2-3	Clean Up Day Flyer
2-4	Recology Solid Waste Report
2-5	Community Service Day Flyer
4-1	Sample Construction Design Standards and Conditions of Approval



City of Rocklin Stormwater Management Program Volunteer Tracking

Year/Event Name	Date	Location	Organization	Contact Name	Contact Info	Attendance	Notes	Outcome	SWMP
2008-2009 Storm Drain Marking	May	Parker-Whitney/ Sunset	Roy Scout Tropp 29	Rave Deleurme	rodrave@starstream.net	-	28 drains on 7 straats	110 markers	Ch 2 4 a
	vidy v	direction of consequences			Journal of Columbia of Columbi	-	40 diams of 5 diods)
Creek Clean Up	06/01/09	Sucker Ravine	Rocklin Elementary	Marissa Williams	mwilliams@rocklin.k12.ca.us	30	4th graders, 3 parent volunteers, 1 student teacher, 1 teacher; Service Learning project		Ch 2 6.f
2009-2010									
Adopt-an-Inlet	09/26/2009	River Run Circle/Storg Rd.	Boy Scout Troop 440	Lyman Dayton	daetonins@yahoo.com	4	1st Adopters! Recruited by STAR! Scott Yuill presided over adoption ceremony at STAR.	tt at	Ch 2 3.b
Acorn Collection	October November		Foster Family Mohlenbrok Family	Kent Foster David Mohlenbrok	kent.foster@rocklin.ca.us David.mohlenbrok@rocklin.ca.us	2 2	Blue oak; better than average sprout!		Ch 2 4.b Ch 2 4.b
Community Service Day	10/17/2009	Various	see CSD file for more information			54			Ch 2 6.c
Adopt-an-Inlet	January	Filmore Court	Austin McGrew	Richard McGrew	ramcgrew@yahoo.com	-	Boy scout badge project	2 inlets monitored and maintained	Ch 2 3.b
Creek Clean Up	04/17/2010	Twin Oaks Park	Girl Scout Troop 922	Connie Frink	frinkadink@hotmail.com	O	4 girls, 2 siblings, 3 parents	Removed 3 garbage bags of debris	
Celebrate the Earth Festival 04/17/2010	'al 04/17/2010	Mahany Park, Roseville	Cobblestone Elementary Cynthia Smith	y Cynthia Smith	clsmith@rocklin.k12.ca.us	10	Students had their own booth with watershed model	Provided approximately 6 hours of volunteer time	
Storm Drain Marking	April May	El Don Stanford Ranch	Foster Family Boy Scout Pack 29	Kent Foster Raye Deleurme	kent.foster@rocklin.ca.us rodraye@starstream.net	7 7	21 drains marked 99 drains marked		Ch 2 4.a
Acorn & Oak Transplanting 05/25/2010	g 05/25/2010	Sonoma Park/Sunset West Open Space	Rock Creek Elementary Chris Anderson	/ Chris Anderson	canderson@rocklin.k12.ca.us	09	3rd or 4th year Chris & Rick have organized this event	100 seedlings transplanted; 300 acorns planted in pots 120 markers	Ch. 2 4.b.

2010-2011

2010-2011									
Hot Chili Cool Cars	09/18/2010	Downtown Rocklin	Foster Family	Kent Foster		2	Booth asssistance & litter pick up	Provided approximately 6 hours of volunteer time	
Hot Chili Cool Cars	09/18/2010	Downtown Rocklin	Cobblestone Elementary Cynthia Smith	y Cynthia Smith	clsmith@rocklin.k12.ca.us	_	Booth assistance	Provided approximately 8 hours of volunteer time	
Adopt an Acorn	09/20/2010	Dominguez Park/Whitney Oaks Open Space	Daisy (Girl) Scout Troop 251	Deidre Baptista	deibaptista@sbcglobal.net	თ	Presentation, Acorn collection, Acorn adoption	18 deep pots planted, some sprouted, returned to nursery Ch.	Ch. 2 4.b.
Community Service Day	10/23/2010	Various	see CSD file for more information			175		Ch 2	2 6.c
Adopt an Acorn	11/11/2010	Johnson-Springview Park	Girl Scout Troop 922	Connie Frink	frinkadink@hotmail.com	zs	Presentation, Acorn collection, Acorn adoption	18 deep pots planted, seedlings being kept for 1 year Ch 2	Ch 2 4.b.
Acorn & Oak Transplanting	3/10/10 & 4/6/10	Sonoma Park/Sunset West Open Space	Rock Creek Elementary Chris Anderson	Chris Anderson	canderson@rocklin.k12.ca.us	09	5th? year Chris & Rick have organized this event	100 acorns transplanted; 10 seedlings planted in Waterboxx	Ch. 2 4.b.
Storm Drain Marking	May	Third Street	Spring View Middle School Cornell Academy	Rosemarie Groth	rgroth@rocklin.k12.ca.us	18		30 storm drain inlets marked Ch	Ch 2 4.a
UNFI Volunteer Work Day	06/08/2011	Johnson-Springview Park	United Natrual Foods	Sara Keyes	skeyes@unfi.com	18	In collaboration with Dry Creek Conservancy	Acorns planted, REI garden cleaned out; invasive species removed	Ch 2 4.b.

Appendices

1-1	Stormwater Website Content
1-2	Public Services New Web Page and e-Biz Newsletter Website Content
1-3	Wet Season 2010 Press Releases, Comparison and Articles
1-4	World Ocean Day Promotion
1-5	Pollution Prevention & Stormwater Booth Tracking
1-6	Integrated Pest Management Brochure
2-1	Volunteer Tracking Spreadsheet
2-2	Spring View Service Learning Inlet Photo
2-3	Clean Up Day Flyer
2-4	Recology Solid Waste Report
2-5	Community Service Day Flyer
4-1	Sample Construction Design Standards and Conditions of Approval



Page 1

and 8th Grade Students Labeling Stormwater Inlets for Rocklin





Appendices

1-1	Stormwater Website Content
1-2	Public Services New Web Page and e-Biz Newsletter Website Content
1-3	Wet Season 2010 Press Releases, Comparison and Articles
1-4	World Ocean Day Promotion
1-5	Pollution Prevention & Stormwater Booth Tracking
1-6	Integrated Pest Management Brochure
2-1	Volunteer Tracking Spreadsheet
2-2	Spring View Service Learning Inlet Photo
2-3	Clean Up Day Flyer
2-4	Recology Solid Waste Report
2-5	Community Service Day Flyer
4-1	Sample Construction Design Standards and Conditions of Approval



THANK YOU for participating in Rocklin's Clean Up Day!

YOU helped keep Rocklin's creeks, streams, and open space clean and healthy!

Stay Involved!

Check the City's website for information on other community watershed health activities including:

- Adopt-an-Inlet
- Acorn Adoption
- License your Dog & Scoop the Poop with free Bags on Board
- Volunteer for Community Service Day October 22

Visit the Pollution Prevention & Stormwater Education Booth at these community events:

Placer County Celebrate the Earth Festival in Roseville—TODAY April 16



• Tri the Rock & Kids Fest, Whitney Park—May 15



World Ocean Day, STAR Eco Station—June 4





- Woofstock, Johnson Springview Park—August 28
- Hot Chili Cool Cars, Downtown Rocklin—September 18







Appendices

1-1	Stormwater Website Content
1-2	Public Services New Web Page and e-Biz Newsletter Website Content
1-3	Wet Season 2010 Press Releases, Comparison and Articles
1-4	World Ocean Day Promotion
1-5	Pollution Prevention & Stormwater Booth Tracking
1-6	Integrated Pest Management Brochure
2-1	Volunteer Tracking Spreadsheet
2-2	Spring View Service Learning Inlet Photo
2-3	Clean Up Day Flyer
2-4	Recology Solid Waste Report
2-5	Community Service Day Flyer
4-1	Sample Construction Design Standards and Conditions of Approval



Commodity	Qty. Tons	Notes
Cardboard	646	
Christmas Trees	50.5	
Green Waste-residential	7,894	
Green Waste-commercial	795	
Inert	390.98	
Ledger paper	32	
Newspaper	170	16.21
Wood	77.5	
CRT	4.27	Does not go to MRF
E-waste	2.98	Does not go to MRF
Consumer Batteries	2.5	Does not go to MRF

Annual Clean up	
Inert	11.52
Metal	21.15
Tires	6.0
Wood	2 9
Green Waste	7.56
CRT	4.05
E-Waste	4.91
Totals for Clean-Up	84.19
Hot Chili Cool Cars	0.93
Jubilee (Celebrate America)	n/a
•	•
# of Commercial cardboard customers	205



Appendices

1-1	Stormwater Website Content
1-2	Public Services New Web Page and e-Biz Newsletter Website Content
1-3	Wet Season 2010 Press Releases, Comparison and Articles
1-4	World Ocean Day Promotion
1-5	Pollution Prevention & Stormwater Booth Tracking
1-6	Integrated Pest Management Brochure
2-1	Volunteer Tracking Spreadsheet
2-2	Spring View Service Learning Inlet Photo
2-3	Clean Up Day Flyer
2-4	Recology Solid Waste Report
2-5	Community Service Day Flyer
4-1	Sample Construction Design Standards and Conditions of Approval





Join your neighbors for our 3rd Annual



Saturday, October 23, 2010

Check In: 8:00—8:30 am

Check In Location: Johnson Springview Park Picnic Pavilion

Work Parties: 9:00 am—12 noon

Locations and Projects Include:

Johnson-Springview Park
 Oak Tree Planting and Bollard Staining

Corral-Alva Park
 Gayaldo Park
 Sonora Park
 Clover Valley Park
 Tree Planting
 Bollard Staining

Woodside Park Bollard Staining
Library Planting

Important Safety Information: All volunteers must wear closed-toe shoes and should provide their own work gloves.

Sign up today! www.rocklin.ca.us/CommunityServiceDay

Or contact Patty Tash, City of Rocklin Human Resources 916-625-5058, patty.tash@rocklin.ca.us

Sponsored by:







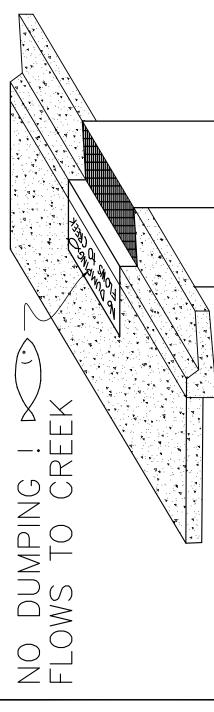




Appendices

1-1	Stormwater Website Content
1-2	Public Services New Web Page and e-Biz Newsletter Website Content
1-3	Wet Season 2010 Press Releases, Comparison and Articles
1-4	World Ocean Day Promotion
1-5	Pollution Prevention & Stormwater Booth Tracking
1-6	Integrated Pest Management Brochure
2-1	Volunteer Tracking Spreadsheet
2-2	Spring View Service Learning Inlet Photo
2-3	Clean Up Day Flyer
2-4	Recology Solid Waste Report
2-5	Community Service Day Flyer
4-1	Sample Construction Design Standards and Conditions of Approval

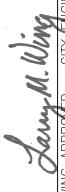




1. Clean Surface Make sure application surface is flat, dry and free of any loose 2. Apply Adhesive Coming in 1/8" from the outside edge of the marker, apply a bead of adhesive and then work in to the center.

3. Stick It!
Apply the marker to the application surface pushing down HARD forcing adhesive out around the entire edge. It is important that the entire edge of the marker is sealed to the application surface.

DRAIN INLETS FOR COMMERCIAL PROJECTS OR ONSITE



THE DEPTH SHOULD

IMAGE STAMPED IN CONCRETE.

BE APPROXIMATELY 0.25".

SUCH A WAY AS TO PROVIDE

THE CITY OF ROCKLIN, STORM DRAIN MESSAGE

STORM DRAIN MESSAGE

NOTES

MESSAGE SHALL APPEAR ON ALL STORM DRAIN

INLETS.

М,

STORM DRAIN MESSAGE

CLEAR, LEGIBLE

BE APPLIED IN

SHALL

SHALL BE APPROVED BY

ROCKLIN, ENGINEERING DIVISION.

DRAIN INLETS WITHIN CITY RIGHT OF WAY

DRAWING APPROVED - CITY ENGINEER

CITY OF ROCKLIN ENGINEERING DIVISION TYPICAL STORM

DRAIN INLET STAMP

SCALE: NONE DATE: MARCH 2

DATE: MARCH 2006 DRAWN BY: K. SEIFRIED

24

DMG

Appendix 4-1 Sample Construction Design Standards & Conditions of Approval

PUBLIC WORKS

DIRECTOR OF

RAWING APPROVED

- 6. THE CONTRACTOR SHALL NOTIFY THE CITY OF ROCKLIN'S ENGINEERING DIVISION INSPECTORS MON.—FRI. 8:00 A.M. TO 4:00 P.M. AT (916) 625—5140 FOR A PRECONSTRUCTION MEETING 48 HOURS IN ADVANCE OF STARTING ANY CONSTRUCTION ACTIVITIES. PLACER COUNTY WATER AGENCY AND SOUTH PLACER MUNICIPAL UTILITY DISTRICT REQUIRE AT LEAST 48—HOURS PRIOR TO ANY CONSTRUCTION REQUESTS FOR INSPECTION OF PUBLIC FACILITIES. THEREFORE NOTICE SHALL BE GIVEN 48—HOURS IN ADVANCE AND BE PERFORMED BY THE AGENCY'S DESIGNATED AGENT.
- 7. THE CONTRACTOR SHALL OBTAIN ALL NECESSARY ENCROACHMENT PERMITS AND SHALL POSSESS APPROVED PLANS PRIOR TO BEGINNING OF CONSTRUCTION. A SET OF SIGNED AND APPROVED PLANS ARE TO BE ON THE JOB SITE AT ALL TIMES.
- 8. THE CONTRACTOR SHALL MAINTAIN THE EXISTING PUBLIC AND PRIVATE IMPROVEMENTS WITHIN THE WORK AREA AND SHALL ADEQUATELY BARRICADE THE PROJECT SITE TO KEEP THE GENERAL PUBLIC FROM THE SITE. ANY IMPROVEMENTS DAMAGED DURING CONSTRUCTION SHALL BE REPLACED BY THE CONTRACTOR.
- 9. THE CONTRACTOR MUST EXPOSE THE END OF EXISTING GRAVITY LINES FOR THE SURVEYOR TO VERIFY LOCATION AND DEPTH OF FACILITIES PRIOR TO CONNECTION OF PROPOSED UTILITY. THE CONTRACTOR SHALL INCUR ALL COSTS FOR SUCH EXCAVATION.
- 10. THE CONTRACTOR SHALL AT ALL TIMES COORDINATE HIS WORK WITH THAT OF OTHERS ON THE SITE. THE CONTRACTOR SHALL HAVE A RESPONSIBLE PARTY, WHO SHALL HAVE THE AUTHORITY TO REPRESENT AND ACT FOR THE CONTRACTOR ON THE JOB SITE DURING ALL WORKING HOURS.

EARTHWORK AND GRADING

- 1. THE CONTRACTOR SHALL CONTACT THE CITY OF ROCKLIN ENGINEERING DIVISION, 48 HOURS PRIOR TO THE START OF EARTHWORK AND GRADING CONSTRUCTION.
- 2. GRADING SHALL NOT OCCUR ON THE PROJECT AREA UNTIL ALL EXISTING OAK TREES TO BE SAVED ARE ADEQUATELY PROTECTED BY FENCING. ONLY THOSE TREES MARKED WITH AN "X" ARE TO BE REMOVED DURING CONSTRUCTION. PRIOR TO THE CONSTRUCTION PHASE OF THIS PROJECT, A PHYSICAL BARRICADE SHALL BE ERECTED AND MAINTAINED 3 FT. OUTSIDE THE DRIPLINE OF ALL OAK TREES NOT MARKED WITH AN "X." THE CONTRACTOR SHALL NOT STACK CONSTRUCTION MATERIALS, PARK CONSTRUCTION EQUIPMENT AND VEHICLES, GRADE (CUT OR FILL) OR TRENCH WITHIN A TREE DRIPLINE UNLESS OTHERWISE SHOWN ON THESE PLANS.

DRAWING APPROVED - CITY ENGINEER

DRAWING APPROVED - DIRECTOR OF PUBLIC WORKS

CITY OF ROCKLIN ENGINEERING DIVISION

GENERAL

NOTES

(SHEET 2 OF 8)

SCALE: NONE

DATE: MARCH 2006

DRAWN BY: K. SEIFRIED

DWG #

1 - 3

DURING CONSTRUCTION, ANY CHANGES OR ALTERATIONS THAT REQUIRE IMPROVEMENTS WITHIN THE DRIPLINE OF ANY TREE SHALL REQUIRE A CHANGE TO THESE PLANS AND APPROVAL BY THE COMMUNITY DEVELOPMENT DEPARTMENT. CONTRACTOR SHALL COMPLETE FENCE INSTALLATION AND THE CITY OF ROCKLIN ENGINEERING DIVISION SHALL VERIFY THE INSTALLATION PRIOR TO THE APPROVAL OF THE CHANGE.

- 3. THE OWNER SHALL RETAIN THE SERVICES OF A QUALIFIED SOILS ENGINEER TO EVALUATE GEOLOGIC AND SOILS CONDITIONS ON THE SITE, PROVIDE EARTHWORK RECOMMENDATIONS SUBJECT TO CITY APPROVAL, AND INSPECT THE CONTRACTOR'S WORK FOR COMPLIANCE WITH THE APPROVED RECOMMENDATIONS. ALL EARTHWORK SHALL BE PERFORMED IN ACCORDANCE WITH CHAPTER 70 OF THE UNIFORM BUILDING CODE AND THE SOILS REPORT PREPARED BY , JOB NO.
- 4. ALL COMPACTION TESTING SHALL BE PERFORMED BY THE OWNER'S DESIGNATED AGENT AND BE PAID FOR BY THE DEVELOPER (OR CONTRACTOR IN CASE OF RETESTING). TESTS WITHIN THE RIGHT—OF—WAY SHALL BE APPROVED BY THE CITY OF ROCKLIN AND ALL TESTS OUTSIDE THE RIGHT—OF—WAY SHALL BE CERTIFIED BY THE SOILS ENGINEER FOR THE PROJECT.
- 5. ALL UNSUITABLE AND SURPLUS MATERIAL SHALL BECOME THE PROPERTY OF THE CONTRACTOR AND SHALL BE REMOVED FROM THE SITE UNLESS THE ENGINEER SPECIFIES OTHERWISE.
- 6. IF BLASTING ACTIVITIES ARE TO OCCUR IN CONJUNCTION WITH THE IMPROVEMENTS. THE CONTRACTOR SHALL CONDUCT THE BLASTING ACTIVITIES IN COMPLIANCE WITH STATE AND LOCAL REGULATIONS. THE CONTRACTOR SHALL SUBMIT BLASTING PLANS FOR REVIEW AND APPROVAL PRIOR TO COMMENCING ANY ON-SITE BLASTING ACTIVITIES. THE PLAN SHALL INCLUDE A DESCRIPTION OF THE WORK TO BE ACCOMPLISHED AND A STATEMENT OF THE NECESSITY FOR BLASTING AS OPPOSED TO OTHER METHODS CONSIDERED INCLUDING AVOIDANCE OF HARD ROCK AREAS, SAFETY MEASURES TO BE IMPLEMENTED SUCH AS USE OF BLAST BLANKETS AND TRAFFIC GROUND SHAKING IMPACTS. CONTRACTOR SHALL COORDINATE ANY BLASTING ACTIVITIES WITH POLICE AND FIRE DEPARTMENTS TO INSURE PROPER SITE ACCESS CONTROL AND TRAFFIC CONTROL. BLASTING SPECIFICATIONS AND PLANS SHALL INCLUDE A SCHEDULE THAT OUTLINES THE TIME FRAME WHICH BLASTING WILL OCCUR IN ORDER TO LIMIT NOISE AND TRAFFIC INCONVENIENCES.

DRAWING APPROVED - CITY ENGINEER

DRAWING APPROVED - DIRECTOR OF PUBLIC WORKS

CITY OF ROCKLIN ENGINEERING DIVISION

GENERAL

NOTES

(SHEET 3 OF 8)

SCALE: NONE

DATE: MARCH 2006

DRAWN BY: K. SEIFRIED

DWG #

- 7. THE CONTRACTOR SHALL AT ALL TIMES CONFORM TO THE RECOMMENDATIONS FROM THE CITY OF ROCKLIN ON DUST CONTROL. AREAS SURROUNDING THE WORK SHALL BE KEPT CLEAN AND RETURNED TO ORIGINAL CONDITION UPON COMPLETION OF CONTRACT. GRADING SHALL NOT OCCUR WHEN WIND SPEED EXCEEDS 10 MPH CONTINUOUSLY FOR MORE THAN 1 HOUR.
- 8. CONTRACTOR SHALL APPLY EROSION CONTROL HYDROSEEDING TO ALL GRADED OR DISTURBED SOILS WITHIN THE WORK AREA AFTER COMPLETION OF IMPROVEMENTS OR AS SOON AS PRACTICAL AFTER GRADING TO REDUCE DUST AND EROSION POTENTIAL. STRAW OR HYDROMULCHING SHALL BE COMBINED WITH THE SEEDING ON SLOPES EQUAL TO OR GREATER THAN 10:1 AND PLACED PRIOR TO COMPLETION OF PROJECT IF DEEMED NECESSARY FOR CONTROLLING SOIL EROSION.
- 9. THE CONTRACTOR SHALL DO THE FOLLOWING IF GRADING AND CLEARING IMPROVEMENTS ARE INCOMPLETE BY OCTOBER 15TH.
 - INSTALL EROSION PROTECTION ON SLOPES 10:1 OR STEEPER AND SWALES WITH SLOPES 2% OR GREATER
 - PREVENT SEDIMENT FROM LEAVING THE PROJECT AREA
 - GRADE GUTTER SAG POINTS TO DRAIN. PROVIDE FOR DRAINAGE FROM ENDS OF IMPROVEMENTS.
 - PREVENT SEDIMENTATION IN EXISTING STORM DRAIN SYSTEM AND CLEAN PIPES AS PER SPECIFICATION SECTION SS62.
 - SEAL OFF ALL SANITARY SEWER CONNECTIONS TO EXISTING SYSTEMS

THE CONTRACTOR SHALL MAINTAIN WINTERIZATION FACILITIES AT ALL TIMES UNTIL THE CITY ACCEPTS THE SUBDIVISION IMPROVEMENTS.

- 10. PRIOR TO GRADING A RAPTOR SURVEY SHALL BE DONE AND NO CONSTRUCTION ACTIVITIES ARE ALLOWED WITHIN 0.25 MILES OF ANY IDENTIFIED RAPTOR NESTS BETWEEN THE DATES OF MARCH 15 THRU JULY 15 OR AS APPROVED BY DIRECTOR.
- 11. QUANTITY OF EARTHWORK: _____ EXPORT, ____ IMPORT.
- 12. THOSE ENGAGED IN CONSTRUCTION ACTIVITY SHALL COMPLY WITH THE CITY OF ROCKLIN CONSTRUCTION NOISE COMPATIBILITY GUIDELINES, INCLUDING RESTRICTING CONSTRUCTION NOISE GENERATING ACTIVITIES WITHIN OR NEAR RESIDENTIAL AREAS TO BETWEEN 7:00 A.M. AND 7:00 P.M. ON WEEKDAYS AND 8:00 A.M. AND 7:00 P.M. ON WEEKENDS TO THE SATISFACTION OF THE PUBLIC WORKS DIRECTOR OR BUILDING OFFICIAL.

DRAWING APPROVED - CITY ENGINEER

DRAWING APPROVED - DIRECTOR OF PUBLIC WORKS

CITY OF ROCKLIN ENGINEERING DIVISION

GENERAL NOTES

<u>(SHEET 4 OF 8)</u>

SCALE: NONE

DATE: MARCH 2006 DRAWN BY: K. SEIFRIED 1 - 5

DWG#

- 9. EXISTING A.C. SURFACE SHALL BE CUT TO A NEAT STRAIGHT LINE PARALLEL WITH THE STREET CENTERLINE AND THE EXPOSED EDGE AND VERTICAL EDGE OF GUTTER LIP SHALL BE TACKED WITH EMULSION PRIOR TO PAVING. THE CONTRACTOR SHALL PREVENT SAW CUT MATERIAL FROM ENTERING DRAINAGE STRUCTURES, WATERWAYS, DRAINAGE SWALES, ETC.
 - MATERIAL SHALL BE GRADED, RECOMPACTED, AND RESEALED PRIOR TO PAVING. ANY CONCRETE, A.C., TREES, FENCES, AND/OR OTHER OBSTRUCTIONS REQUIRED TO CONSTRUCT THE IMPROVEMENTS SHALL BE REMOVED PRIOR TO PAVING.
- 10. TRAFFIC CONTROL PROCEDURES SHALL CONFORM TO THE MOST RECENT EDITION OF THE "WATCH HANDBOOK" AND THE MOST RECENT EDITION OF THE CALTRANS TRAFFIC MANUAL. THE CONTRACTOR SHALL OBTAIN APPROVAL FROM THE CITY OF ROCKLIN FOR THE METHOD OF TRAFFIC CONTROL PRIOR TO STARTING CONSTRUCTION.
- 11. THE DEVELOPER AND/OR BUILDER WILL BE RESPONSIBLE FOR ANY DAMAGE TO THE STREETS OR SIDEWALKS DURING THE CONSTRUCTION PHASE. IF THE CITY FINDS A SIGNIFICANT AMOUNT OF STREET DAMAGE, AN OVERLAY OF THE ENTIRE PROJECT OR STREET IN QUESTION WILL BE REQUESTED AND PLACED BEFORE A NOTICE OF COMPLETION IS PROCESSED. THE CONTRACTOR, DEVELOPER AND/OR BUILDER ARE TOTALLY RESPONSIBLE FOR THE QUALITY OF WORKMANSHIP ON THE PROJECT.

12. UTILITIES

SEWER: SO. PLACER MUNICIPAL UTILITY DISTRICT (916) 652-5877 WATER: PLACER COUNTY WATER AGENCY (530) 823-4850

STORM DRAIN,

TELECOMMUNICATION CONDUIT, STREET LIGHTS & TRAFFIC

SIGNALS: CITY OF ROCKLIN (PUBLIC WORKS) (916) 625-5500

ELECTRIC & PACIFIC GAS & ELECTRIC (800) 743-5000

NATURAL GAS

TELEPHONE: PACIFIC BELL (530) 888–2607

CABLE T.V.: STAR STREAM (916) 652-9277

- 13. SEE INDIVIDUAL AGENCIES FOR SIZE, TYPE, AND LOCATION OF THEIR PROPOSED FACILITIES
- 14. ALL OF THE ABOVE UTILITIES ARE MEMBERS OF THE UNDERGROUND SERVICE ALERT (U.S.A.) ONE—CALL PROGRAM. THE CONTRACTOR OR ANY SUBCONTRACTOR FOR THIS PROJECT WILL BE REQUIRED TO NOTIFY MEMBERS OF (U.S.A.) 48—HOURS IN ADVANCE OF PERFORMING EXCAVATION WORK BY CALLING THE TOLL—FREE NUMBER (800) 227—2600. EXCAVATION, FOR THE PURPOSE OF THIS REQUIREMENT, IS DEFINED AS BEING 18" OR MORE IN DEPTH BELOW THE FXISTING SURFACE.

DRAWING APPROVED - CITY ENGINEER

DRAWING APPROVED - DIRECTOR OF PUBLIC WORKS

CITY OF ROCKLIN ENGINEERING DIVISION

GENERAL

NOTES

(SHEET 6 OF 8)

SCALE: NONE

DATE: MARCH 2006

DRAWN BY: K. SEIFRIED

DWG #

1 - 7

15. STORM DRAINS

STORM DRAIN REQUIREMENTS SHALL BE PER THE CITY OF ROCKLIN STANDARD SPECIFICATIONS INSTALLED PER MANUFACTURER'S RECOMMENDATIONS. MINIMUM OF 12" DIAMETER PIPE WITHIN CITY RIGHT OF WAY AND MINIMUM 6" DIAMETER PIPE ON PRIVATE PROPERTY.

PIPE ALTERNATIVES SHALL BE:

- CONCRETE PIPE
 ASTM-C14 CLASS 3 FOR SIZES 10 AND SMALLER
 ASTM-C76 CLASS 3 (UNLESS OTHERWISE SHOWN ON PLANS)
- HELICAL STEEL PIPE
 1 1/2" X 1/2" CORRUGATION 16 GA. SIZES 6" TO 10"
 2 2/3" X 1/2" CORRUGATION 16 GA. SIZES 12" TO 48"
 3" X 1" CORRUGATION 16 GA. SIZES 54" AND LARGER
- HDPE (PER CALTRANS STANDARD, SECTION 64, MOST RECENT EDITION)
- SPIRAL RIB STEEL PIPE
 3/4" X 1" RIBS AT 7 1/2" PITCH 16 GA. SIZES 18" TO 54"
 14 GA. SIZES 60" AND 66"
 12 GA. SIZES 72" AND LARGER

THE CONTRACTOR SHALL MAINTAIN ALL EXISTING DRAINAGE FACILITIES WITHIN THE CONSTRUCTION AREA UNTIL NEW DRAINAGE IMPROVEMENTS ARE IN PLACE AND FUNCTIONING.

EXISTING STORM DRAIN FACILITIES SHALL BE EXPOSED AND INVERT VERIFIED PRIOR TO PLACEMENT OF PIPE. ALL CONSTRUCTION SHALL CONFORM TO MANUFACTURERS SPECIFICATIONS AND TO REQUIREMENTS OF THE CITY OF ROCKLIN STANDARD SPECIFICATIONS.

CONFINED SPACE ENTRY (STORM DRAIN MANHOLES): IT IS THE PROJECT OWNER/DEVELOPER'S RESPONSIBILITY AS HOST EMPLOYER TO HAVE A CONFINED SPACE ENTRY PROGRAM IN COMPLIANCE WITH THE REQUIREMENTS OF SECTIONS 5156-5159 OF TITLE 8, GENERAL INDUSTRIAL SAFETY ORDERS, CALIFORNIA CODE OF REGULATIONS. CITY OF ROCKLIN EXISTING MANHOLES ARE "PERMIT REQUIRED" CONFINED SPACES. THE HOST EMPLOYER'S CONTRACTOR MUST STRICTLY CONFORM TO CITY OF ROCKLIN PERMIT REQUIRED CONFINED SPACE ENTRY PROGRAM IN ENTERING ANY CITY OF ROCKLIN OWNED MANHOLE.

16. <u>SEWER</u>

CONTACT SOUTH PLACER MUNICIPAL UTILITY DISTRICT (916) 652-5877 FOR REQUIRED NOTES PERTAINING TO THE SEWER SYSTEM.

17. WATER

CONTACT PLACER COUNTY WATER AGENCY (530) 823-4850 FOR REQUIRED NOTES PERTAINING TO THE WATER SYSTEM.

DRAWING APPROVED - CITY ENGINEER

DRAWING APPROVED - DIRECTOR OF PUBLIC WORKS

CITY OF ROCKLIN ENGINEERING DIVISION

GENERAL

NOTES

(SHEET 7 OF 8)

SCALE: NONE

DATE: MARCH 2006

DRAWN BY: K. SEIFRIED

DWG # 1 - 8

STRIPING

ALL PAVEMENT MARKINGS SHALL BE THERMOPLASTIC AND ARE TO CONFORM TO THE MOST RECENT EDITION OF THE CALTRANS STANDARD SPECIFICATIONS AND PLANS.

CONSTRUCTION STAKING/MONUMENTATION

- 1. ALL FIELD STAKING SHALL BE DONE BY THE PROJECT ENGINEER. THE OWNER SHALL CONTACT THE ENGINEER TO PROVIDE ONE SET OF CONSTRUCTION STAKES. ANY ADDITIONAL STAKING NECESSARY SHALL BE PROVIDED BY THE PROJECT ENGINEER AT THE EXPENSE OF THE CONTRACTOR. NO WORK SHALL COMMENCE UNTIL STAKING IS PROVIDED.
- 2. THE CONTRACTOR IS RESPONSIBLE FOR THE PROTECTION OF ALL MONUMENTS AND OTHER SURVEY MARKERS.
- 3. ALL SURVEY MONUMENTS SHALL BE SET IN ACCORDANCE WITH THE CITY OF ROCKLIN SUBDIVISION ORDINANCE PRIOR TO FINAL INSPECTION AND ACCEPTANCE OF PUBLIC IMPROVEMENTS. MONUMENT BOXES SHALL BE FORNI "IRONSIDES" 1B-BODY WITH IL-LID MARKED "MONUMENT" OR APPROVED EQUAL.

LANDSCAPING

1. ALL LANDSCAPE AND IRRIGATION SHALL CONFORM TO AB325.

DRAWING APPROVED - CITY ENGINEER

DRAWING APPROVED - DIRECTOR OF PUBLIC WORKS

CITY OF ROCKLIN ENGINEERING DIVISION

GENERAL NOTES

(SHFFT 8 OF 8)

SCALE: NONE

DATE: MARCH 2006

DRAWN BY: K. SEIFRIED

DWG #

1 - 9

Standard Conditions of Approval for Conditional Use Permits, Design Review, and Tentative Subdivision Map approvals relating to pollution prevention, drainage, storm water management, water conservation, and watershed health (native oak tree preservation).

Conditional Use Permits and Design Review

1. Utilities

b. Solid Waste Disposal – The applicant shall install masonry trash enclosures with solid metal gates to the satisfaction of the Community Development Director. The location and design of trash enclosures shall provide for a minimum clear width and gate opening of 11 feet, a minimum interior depth of 14 feet (to accommodate two trash bins), [For Food Service Uses or if unknown: The location and design of trash enclosures shall provide for a minimum clear width and gate opening of 11 feet, a minimum interior depth of 16 feet (to accommodate a grease rendering container)], and gates designed to clear adjacent curbing to the satisfaction of the Auburn Placer Disposal Company. (AUBURN PLACER DISPOSAL COMPANY, ENGINEERING, BUILDING, PLANNING)

4. Improvements / Improvement Plans

Project improvements shall be designed, constructed and / or installed as shown on the approved improvement plans, in compliance with applicable city standards. The project improvement plans shall include the following: (ENGINEERING, PLANNING)

- a. A detailed grading and drainage plan prepared by a registered civil engineer, in substantial compliance with the approved project exhibit(s). The grading and drainage plan shall include the following:
 - i) All storm drainage run-off from site shall be collected into a City standard sand and oil trap manhole (or an equal as approved by the City Engineer) prior to discharge of storm run-off offsite. Said sand and oil trap manhole shall be maintained by owner.
 - ii) All storm drainage inlets shall be stamped with City Engineer approved wording indicating that dumping of waste is prohibited and identifying that the inlets drain into the creek system.
 - iii) Provisions for detaining run off at pre-development levels.

- iv) The developer shall prepare a Storm Water Pollutant Protection Plan (SWPPP) for review and approval by the State Regional Water Quality Control Board as part of the project's drainage improvement plans.
- v) Prior to the commencement of grading operations, and if the project site will not balance with respect to grading, the contractor shall identify the site where any excess earthen material shall be deposited. If the deposit site is within the City of Rocklin, the contractor shall submit a report issued by a technical engineer to verify that the exported materials are suitable for the intended fill and show proof of all approved grading plans. Haul routes to be used shall be specified. If the site requires importing of earthen material, then prior to the commencement of grading operations, the contractor shall identify the site where the imported earthen material is coming from and the contractor shall submit a report issued by a technical engineer to verify that the imported materials are suitable for the intended fill and show proof of all approved grading plans. Haul routes to be used shall be specified.
- b. All on site standard improvements, including but not limited to:
 - i) paving, curbs (including concrete curbs to contain all landscape areas adjacent to vehicle parking areas or travel lanes), gutters, sidewalks, <u>drainage improvements</u>, irrigation improvements (main lines and distribution where located under paved areas), utility improvements, parking lot lights, fire hydrants (where necessary), retaining walls, fences, pilasters, enhanced pavement treatments, trash enclosures, etc.
- d. The following on-site special improvements:
 - between the project site and the adjacent open space parcels (APN# ______) to provide a clear visual edge for maintenance purposes and a physical barrier to retard the spread of plants between the groomed landscaping and the adjacent open space vegetation. Said barrier could consist of a concrete mow strip, concrete curbing, or other durable method / material to the satisfaction of the Community Development Director.
 - iii) A post and cable fence shall be installed along the length of the projects sites common property line with the adjacent open space. Said fencing shall be constructed of a single steel cable strung between steel posts approximately 3'-6" high spaced approximately 6' on center and set in concrete. Gates shall be

located at the access points to the open space areas as indicated on Exhibit A.

- e. The following off-site improvements:
 - ii Rough grading, erosion control, and hydroseeding (with a drought tolerant mix of wild flowers and grasses), as deemed appropriate by the City Engineer, for all areas disturbed by grading of the project site but not developed.
- j. Provisions for dust control, re-vegetation of disturbed areas, and erosion control, in conformance with the requirements of the City of Rocklin, including but not limited to the following (which shall be included in the project notes on the improvement plans):
 - i) Prior to commencement of grading, the developer shall submit a dust control plan for approval by the Community Development Director and the Placer County Air Pollution Control District. The plans shall specify measures to reduce dust pollution during all phases of construction.
 - ii) Traffic speeds on all unpaved road surfaces shall be posted at 25 mph or less.
 - iii) All grading operations shall be suspended when wind speeds exceed 25 mph.
 - iv) All adjacent paved streets shall be swept during construction.
 - v) All trucks leaving the site shall be washed off to eliminate dust and debris.
 - vi) All construction equipment shall be maintained in clean condition.
 - vii) All exposed surfaces shall be revegetated as quickly as feasible.
 - viii) If fill dirt is brought to the construction site, tarps or soil stabilizers shall be placed on the dirt piles to minimize dust problems.
 - ix) Water or dust palliatives shall be applied on all exposed earth surfaces as necessary to control dust. Construction contracts shall include dust control treatment as frequently as necessary to minimize dust.
 - x) Construction equipment shall be properly maintained and tuned.

- xi) Low emission mobile construction equipment shall be utilized where possible.
- xii) Open burning of vegetation is prohibited.

6. Flood and Drainage Control Agreement

The property owner shall enter into a written agreement with the City of Rocklin not to protest or oppose the establishment or formation of an improvement, assessment or similar district or area of benefit, or the levy or imposition of any assessment, fee, lien, tax or other levy, whether or not in connection with a district or area of benefit, for the purpose of flood and drainage control in the City of Rocklin. The agreement shall also indemnify the City against claims arising from developer's construction of improvements or development of the project and shall be recorded and binding on successors in interest of developer. (ENGINEERING)

7. Oak Trees

- a. Prior to the issuance of any grading permit for any portion of the project site, a grading plan with a list of all existing oak trees on the property and a schedule of removal of those oak trees proposed to be removed shall be submitted for review and approval by the Director of Community Development and the City Engineer. (ENGINEERING, PLANNING)
- b. The developer shall retain a certified arborist to review the design of the project improvements and recommend measures to protect trees that are designated to remain, both during construction and afterwards. These measures shall be incorporated into the project's grading and / or improvement plans, for review and approval of the City Engineer. The protection measures shall include appropriate fencing around those trees to remain. The protection measures shall be approved prior to the issuance of improvement plans or a grading permit for all or any portion of the project. (ENGINEERING, PLANNING)
- c. The applicant shall retain a certified arborist to prepare and implement an inspection plan providing for the periodic inspection of the site during grading and construction, and verification to the City Engineer that the approved protection measures are properly implemented. (ENGINEERING, PLANNING)
- d. Upon completion of a project and prior to a final inspection / issuance of a certificate of occupancy, the project arborist shall prepare a final list of all oak trees removed to accommodate development of the project. Prior to a final inspection / issuance of a certificate of occupancy the developer shall mitigate for all oak trees removed as a result of the project as set forth in

the City of Rocklin Oak Tree Ordinance / as stipulated in the project EIR explain. (ENGINEERING, PLANNING)

e. If mitigation for oak tree removal includes the planting of replacement oak trees replacement trees shall be located (specify location/s). All replacement oak trees shall be species from the Native Oak Tree list found in the City of Rocklin Oak Tree Guidelines. Any replacement trees to be planted on individual residential lots shall be shown on the plans submitted for a building permit and shall be planted prior to a final inspection for the home. (ENGINERING, PLANNING, BUILDING)

8. Landscaping

- a. Final landscape plans shall be prepared by the developer and approved by the Director of Community Development. The landscape plans shall comply with the following requirements (PLANNING):
 - i) The landscaping plan shall be prepared by a landscape architect and shall include:
 - (3) An irrigation plan including an automatic irrigation system. The plan shall include drip irrigation wherever possible.
 - ii) The plan shall be certified by the landscape architect that the landscape plan meets the requirements of the water Conservation and Landscaping Act. Government Code §65591, et seq.

14. Outdoor Storage

All incidental and miscellaneous outdoor storage areas shall be completely screened from public view by a decorative masonry or concrete wall or approved equal. All gates shall be solid and view obstructing, constructed of metal or other durable and sturdy materials acceptable to the Community Development Director. (PLANNING)

15. Maintenance

- b. The project, including but not limited to paving, landscaping, structures, and improvements shall be maintained by the property owners, to the standard of similarly situated properties in equivalent use zones, to the satisfaction of the Community Development Director. (PLANNING)
- c. The outdoor seating area shall be maintained free of trash and any other debris to the satisfaction of the Community Development Director. (PLANNING)

17. Hillside and Bluff Protection

An open space and conservation easement (as described in Government Code section 51070, <u>et seq.</u>) shall be recorded over that portion of the project site described as follows for purposes of hillside and bluff protection (PLANNING, ENGINEERING):

[Describe area by reference to lots, building limit line, delineation on map, etc. Note requirements of Open Space and Conservation Element Policies 1, 2, 15, 19, & 20, and actions 1 & 2.]

a. The easement shall be in substantial compliance with the City's form Grant of Open Space and Conservation Easement, and shall prohibit among other things, grading, removal of native vegetation, deposit of any type of debris, lawn clippings, chemicals or trash, and the building of any structures, [including fencing] or [except "open" type fencing such as split rail or wood post and wire at the following locations: [specify location]]

18. Riparian Area and Creek Protection

An open space and conservation easement (as described in Government Code section 51070, et seq.) shall be recorded to the satisfaction of the City Engineer and shall be over that portion of the project site described as follows for purposes of riparian area and creek protection (PLANNING, ENGINEERING):

[describe area by reference to lots, building limit lines, delineation on map, etc.; note requirements of Open Space and Conservation Element Policies 1, 2, 15, 19, & 20, and Actions 1 & 2.]

- a. The easement shall be in substantial compliance with the City's form Grant Of Open Space And Conservation Easement, and shall prohibit, among other things, grading, removal of native vegetation, deposit of any type of debris, lawn clippings, chemicals, or trash, and the building of any structures, including fencing; provided, that native vegetation may be removed as necessary for flood control and protection pursuant to a permit issued by the California Department of Fish and Game.
- b. The open space area shall be marked in the field with 4" x 4" concrete posts or other suitable and permanent markers.

25. Mitigation Monitoring

(If no tentative map, revise accordingly) Prior to (recording of the first final map or any grading / any grading) on the property, the (subdivider / developer) shall deposit with the City of Rocklin the current fee to pay for the

City's time and material cost to administer the Mitigation Monitoring Program. The Community Development Director shall determine if and when additional deposits must be paid for administering the Mitigation Monitoring Program, including additional deposits on subsequent (phase final maps / phases of construction). These amounts shall be paid prior to (recording subsequent final maps / construction for additional phases) on this project. (ENGINEERING, PUBLIC WORKS, BUIDLING, PLANNING)

Tentative Subdivision Maps

4. <u>Improvements/Improvement Plans</u>

Project improvements shall be designed, constructed and / or installed as shown on the approved Exhibit A, in compliance with applicable City standards including but not limited to the City's Standard Specifications then in effect. The project improvement plans shall be subject to and / or provide for the following (ENGINEERING, PLANNING):

- c. A detailed grading and drainage plan prepared by a registered civil engineer, in substantial compliance with the approved project exhibit(s). The grading and drainage plan shall include the following:
 - 1) Provisions for detaining run off at pre-development levels including the location(s) and specifications of on-site or off-site detention basins, if any. If (a) detention basin(s) is / are a part of the project drainage system the following shall be provided:
 - i. Prior to or concurrently with the approval of the final map an appropriate restriction shall be recorded over the detention basin(s) to assure their availability and use for this purpose and use in perpetuity. (This condition is appropriate only where detention basin(s) serve more than one parcel.)
 - ii. Prior to or concurrently with the approval of the improvement plans a detention basin maintenance plan shall be developed by the subdivider and submitted to and approved by the City Engineer. The plan [may / shall not] provide for public ownership of all or a portion of the detention basin(s).
 - 2) Individual lot drainage including features such as lined drainage swales.
 - 3) All storm drainage run-off from site shall be collected into a City standard sand and oil trap manhole (or an equal as approved by the City Engineer) prior to discharge of storm run-off offsite.

- 4) All storm drainage inlets shall be stamped with City Engineer approved wording indicating that dumping of waste is prohibited and identifying that the inlets drain into the creek system.
- 5) Subdivider shall prepare a storm water pollutant protection plan (SWPPP) for review and approval by the State Regional Water Quality Control Board as part of the project's drainage improvement plans.
- 6) Subdivider shall process and obtain an amendment to the FEMA map affected by the subdivision as follows: [describe]
- 7) Prior to any on or off- site grading or construction activities, including issuance of improvement plans, for any phase of the project a Storm Water Management plan for preventing noncompliant storm water runoff at all times but especially during the rainy seasons shall be incorporated into the improvement plans. The Storm Water Management plan would also need to cover the time period of the project after the subdivision improvements are installed and construction of the houses commences on disturbed soils. The Storm Water Management plan shall be prepared by a qualified storm water management professional.
- 9) Note and describe any special standards or limitations on grading activities applicable to the subdivision or portion thereof.
- 10) Prior to the commencement of grading operations, and if the project site will not balance with respect to grading, the contractor shall identify the site where any excess earthen material shall be deposited. If the deposit site is within the City of Rocklin, the contractor shall submit a report issued by a technical engineer to verify that the exported materials are suitable for the intended fill and show proof of all approved grading plans. Haul routes to be used shall be specified. If the site requires importing of earthen material, then prior to the commencement of grading operations, the contractor shall identify the site where the imported earthen material is coming from and the contractor shall submit a report issued by a technical engineer to verify that the imported materials are suitable for the intended fill and show proof of all approved grading plans. Haul routes to be used shall be specified.
- 11) Construction related and permanent Best Management Practices (BMPs) and Best Available Technologies (BATs) shall be incorporated into the final project design and / or noted on the Improvement Plans as appropriate to reduce urban pollutants in runoff, consistent with goals and standards established under

Federal and State non-point source discharge regulations (NPDES permit) and Basin Plan water quality objectives. Storm water runoff BMPs selected from the Storm Water Quality Task Force, the Bay Area Storm Water Management Agencies Association Start at the Source – Design Guide Manual, or equally effective measures shall be identified prior to final design approval and shall be incorporated into project design and / or noted on the Improvement Plans as appropriate.

To maximize effectiveness, the selected BMPs shall be based on finalized site-specific hydrologic conditions, with consideration for the types and locations of development. Mechanisms to maintain the BMPs shall be identified in on improvement plans.

- 12) Prior to any grading or construction activities, the subdivider shall:
 - Obtain a General Construction Activity Storm Water Permit as a part of the National Pollutant Discharge Elimination System (NPDES) permit process from the Regional Water Quality Control Board.
 - ii. Submit verification from the U.S. Army Corp of Engineers and the California Department of Fish and Game that the project meets all regulations and that the subdivider has obtained all required permits relating to wetlands and waterways.
- d. The following subdivision improvements shall be designed, constructed, and/or installed:
 - 1) All on-site standard subdivision improvements, including streets, curbs, gutters, sidewalks, drainage improvements, utility improvements (including cable television trenching), street lights, and fire hydrants.
 - 4) The following off-site improvements:

Example

- i) install frontage improvements along the Blue Oaks Boulevard including but not limited to a frontage lane, curb, gutter and sidewalk, and landscaping.
- e. Landscape and irrigation plans shall be included with the project improvement plans and shall comply with the following: (ENGINEERING, PUBLIC WORKS, PLANNING)
 - iii. An irrigation plan including an automatic irrigation system. The plan shall include drip irrigation wherever possible.

- iv. Use of granite or moss rock boulders along the planting areas.
- v. Certification by the landscape architect that the landscape plans meets the requirements of the Water Conservation and Landscaping Act. Government Code §65591, et seq.
- g. Improvement plans shall contain provisions for dust control, revegetation of disturbed areas, and erosion control. If an application for a grading permit is made prior to execution of a subdivision improvement agreement, it shall include an erosion control plan and shall be accompanied by financial security to ensure implementation of the plan. (ENGINEERING)
- j. Prior to commencement of grading, the subdivider shall submit a dust control plan that has been reviewed and approved for the project by the Placer County Air Pollution Control District for inclusion with the approve improvement plans. This plan shall identify adequate dust control measures and shall provide for but not be limited to the following:
 - 1) A pre-construction meeting prior to any grading activities to discuss the construction emission / dust control plan with employees and / or contractors. The Placer County Air Pollution Control District is to be invited.
 - 2) The subdivider shall suspend all grading operations when fugitive dusts exceed District Rule 228 Fugitive Dust limitations.
 - 3) The subdivider shall provide for a representative, certified by the California Air Resources Board (CARB) to perform Visible Emissions Evaluations (VEE), to routinely evaluate compliance to Rule 228, Fugitive Dust.
 - 4) It is to be noted that fugitive dust is not to exceed 40% opacity and not go beyond the property boundary at any time.
 - 5) If lime or other drying agents are utilized to dry out wet grading areas, they shall be controlled as not to exceed District Rule 228 Fugitive Dust Limitations.
 - 6) An enforcement plan established in coordination with the Placer County Air Pollution Control District to weekly evaluate project-related on- and off-road heavy-duty vehicle engine emission opacities, using standards as defined in California Code of Regulations, Title 13, Sections 2180-2194. An Environmental Coordinator, CARB-certified to perform Visible Emissions Evaluations (VEE), shall routinely evaluate project related off-road and heavy duty on-road equipment emissions for compliance with this requirement.
- k. Prior to any grading or construction activities including issuance of improvement plans, the developer shall submit a design-level soil

investigation for the review and approval of the City Engineer and Chief Building Official that evaluates soil and rock conditions, particularly the potential for expansive soils. The professional engineer that prepared the soil investigation shall recommend appropriate roadway construction and foundation techniques and other best practices that are to be implemented by the project during construction. These techniques and practices shall address expansive soils or other geological concerns requiring remediation, including but not limited to:

- Recommendations for building pad and footing construction;
- Use of soil stabilizers or other additives; and
- Recommendations for surface drainage.

[When required by the City Engineer]

m. Prior to any on or off- site grading or construction activities, including issuance of improvement plans for any phase of the project, the subdivider shall provide verification to the City Engineer that a qualified storm water management professional has been retained and is available to monitor construction activities and provide written reports to the City. This notification shall include name(s) and 24 hour contact information. The storm water management professional shall be present on site at all times necessary when work is occurring during the grading, trenching, and building construction phases (if homes to be built by subdivider) of the project in order to observe, assess, and direct on site storm water management. The storm water management professional shall also monitor the work site on a regular basis even when no construction activities are occurring to ensure that installed water quality and Best Management Practice devices or improvements are installed and functioning properly. The storm water management professional shall monitor the site prior to, during, and after any storm events. (ENGINEERING)

[When required by the City Engineer]

n. Prior to on or off- site any grading or construction activities, including issuance of improvement plans for any phase of the project, the subdivider shall provide funding for a qualified storm water management professional to be retained by the City to monitor the project's on and off site construction activities for compliance with the National Pollutant Discharge Elimination System (NPDES) Permitting Program and provide written reports to the City as directed by the City Engineer. The subdivider shall pay a deposit based on the City Engineer's best estimate of the monitoring time required by the project and the cost to retain a storm water management professional prior to any grading or construction activity including issuance of improvement plans. For budgeting purposes this is estimated to be 6 hours per week in the wet season and 3 hours per week in the dry season. Additional

costs over and above the estimate shall be billed to the subdivider on a time and materials basis payable to the City prior to acceptance of project improvements. (ENGINEERING)

- o. The following shall be included in the project notes on the improvement plans:
 - 1) Prior to commencement of grading, the subdivider shall submit a dust control plan for approval by the City Engineer and the Placer County Air Pollution Control District. The plans shall specify measures to reduce dust pollution during all phases of construction.
 - 2) Traffic speeds on all unpaved road surfaces shall be posted at 25 m.p.h. or less.
 - 3) All grading operations shall be suspended when wind speeds exceed 25 m.p.h.
 - 4) All adjacent paved streets shall be swept during construction.
 - 5) All trucks leaving the site shall be washed off to eliminate dust and debris.
 - 6) All construction equipment shall be maintained in clean condition.
 - 7) All exposed surfaces shall be revegetated as quickly as feasible.
 - 8) If fill dirt is brought to the construction site, tarps or soil stabilizers shall be placed on the dirt piles to minimize dust problems.
 - 9) Water or dust palliatives shall be applied on all exposed earth surfaces as necessary to control dust. Construction contracts shall include dust control treatment as frequently as necessary to minimize dust.
 - 10) Construction equipment shall be properly maintained and tuned.
 - 11) Low emission mobile construction equipment shall be utilized where possible.
 - 12) Open burning of vegetation is prohibited.

5. Special Provisions

a. To comply with Rocklin Municipal Code chapter 15.16 (Flood Hazard), the final map shall provide for the following (ENGINEERING):

- 1) Delineation of the 100-year floodplain elevation(s);
- 2) Identification of a finish floor elevation of each lot at two (2) feet above the 100-year floodplain elevation;
- 3) Recordation of a flood zone easement across the area of the 100-year floodplain boundary or fifty (50) feet from center line; whichever is greater.

7. Flood and Drainage Control Agreement

The property owner shall enter into a written agreement with the City of Rocklin not to protest or oppose the establishment or formation of an improvement, assessment or similar district or area of benefit, or the levy or imposition of any assessment, fee, lien, tax or other levy, whether or not in connection with a district or area of benefit, for the purpose of flood and drainage control in the City of Rocklin. The agreement shall also indemnify the City against claims arising from developer's construction of improvements or development of the project and shall be recorded and binding on successors in interest of developer. (ENGINNERING)

10. Oak Tree Removal and Mitigation

- a. Prior to any grading or construction activities, or the issuance of improvement plans, for any portion of the subdivision, an inventory of all existing trees in the subdivision and in the phase in question shall be provided along with a schedule of removal of those trees shown on the improvement plan to be removed with that phase shall be submitted for review and approval. (PLANNING, ENGINEERING)
- b. Prior to any grading or construction activities, or the issuance of improvement plans, for any portion of the subdivision, the subdivider shall retain a certified arborist to review the design of the subdivision improvements and recommend measures to protect the trees, which are designated to remain, both during construction and afterwards. The protection measures shall include but are not limited to appropriate fencing around those trees to remain. The protection measures shall be incorporated into the subdivision improvement plans or grading permit for any portion of the subdivision prior to approval. (ENGINEERING, PLANNING)
- c. Prior to any grading or construction activities, or the issuance of improvement plans, for any portion of the subdivision, the subdivider shall provide verification that a certified arborist has been retained and prepared an inspection plan providing for the periodic inspection of the site during grading and construction and the necessary tree and root trimming to accommodate construction of roads, trails, and the emergency access bridge. Said arborist will implement the inspection plan and provide written verification to the City

Engineer that the approved protection measures are properly implemented. (ENGINEERING)

- d. Prior to recording a final map for any phase of the project the project arborist shall prepare a final list of all oak trees removed that are six inches in diameter or greater, including total number and inches of trees removed. Prior to recording the final map the subdivider shall mitigate for the removal of all oak trees within that phase that are six inches in diameter or greater, in compliance with the provisions of the City of Rocklin Tree Ordinance (Chapter 17.77 of the Rocklin Municipal Code (Ordinance 676), including planting replacement of trees and / or payment of in-lieu fees. If adequate locations cannot be found to replace all removed oak trees, then the remaining mitigation requirement shall be met through payment into the existing City of Rocklin Tree Preservation Fund at the rate and formula specified in the City of Rocklin Municipal Code. (ENGINEERING, PLANNING)
- e. If planting of replacement is trees is proposed to mitigate for the removal of oak trees a tree planting plan and related five year irrigation system shall be included with the improvement plans for that portion of the subdivision prior to issuance. The plan shall specify monitoring requirements including required inspections for at least a five-year period to ensure that the trees are established and able to survive on their own. The replacement trees shall be a minimum of 15-gallons in size and of oak species native to the Rocklin area as listed in Appendix A of the City of Rocklin Oak Tree Preservation Guidelines. Replacement trees shall be planted ______ as deemed feasible by a certified arborist or landscape architect. (PLANNING, ENGINEERING)

14. Hillside and Bluff Protection

a. An open space and conservation easement (as described in Government Code section 51070, et seq.) shall be recorded over that portion of the subdivision described as follows for purposes of hillside and bluff protection (ENGINEERING, CITY ATTORNEY):

[describe area by reference to lots, building limit line, delineation on map, etc. Note requirements of Open Space and Conservation Element Policies 1, 2, 15, 19, & 20, and actions 1 & 2.]

The easement shall be in substantial compliance with the City's form Grant of Open Space and Conservation Easement, and shall prohibit among other things, grading, removal of native vegetation, deposit of any type of debris, lawn clippings, chemicals or trash, and the building of any structures, [including fencing] or [except "open" type fencing such as split rail or wood post and wire at the following locations: [specify location]]

- b. The open space area shall be marked in the field with 4" x 4" concrete posts a minimum of 30" high or other suitable and permanent markers. (PLANNING, ENGINEERING)
- c. The final map shall show a primary structure setback line located parallel to and _____ feet from the boundary of the open space and conservation easement. (ENGINEERING)

15. Riparian Area and Creek Protection

a. An open space and conservation easement (as described in Government Code section 51070, et seq.) shall be recorded over that portion of the subdivision described as follows for purposes of riparian area and creek protection:

[describe area by reference to lots, building limit lines, delineation on map, etc.; note requirements of Open Space and Conservation Element Policies 1, 2, 15, 19, & 20, and Actions 1 & 2.]

The easement shall be in substantial compliance with the City's form Grant Of Open Space And Conservation Easement, and shall prohibit, among other things, grading, removal of native or mitigation vegetation, deposit of any type of debris, lawn clippings, chemicals, or trash, and the building of any structures, including fencing except a tubular steel fence to be located 10-feet behind the back of curb or sidewalk as applicable where the parcel abuts a street; provided, that native vegetation may be removed as necessary for flood control and protection pursuant to a permit issued by the California Department of Fish and Game. (ENGINEERING)

- b. The open space area shall be marked in the field with 4" x 4" concrete posts a minimum of 30" high or other suitable and permanent markers. (PLANNING, ENGINEERING)
- c. The final map shall show a primary structure setback line located parallel to and _____ feet from the boundary of the open space and conservation easement. (ENGINEERING)

16. Open Space -- Common Areas -- Maintenance

Prior to or concurrently with the recordation of the final map the Subdivider shall provide for the ownership and maintenance of those portions of the project to be commonly owned and / or maintained by the residents of the subdivision as specified herein through formation of a homeowner's association. The documents creating the homeowner's association shall meet the following requirements and minimum provisions: (ENGINEERING, CITY ATTORNEY)

- a. Define the following portions of the subdivision to be common areas jointly owned and / or maintained by the residents of the subdivision: [describe]
- b. Assignment to the homeowner's association responsibility for the maintenance of common areas and commonly maintained areas including but not limited to [define as appropriate: structures, landscaping, private utility services, outdoor lighting, private streets, parking, recreational facilities, detention and drainage facilities, all landscaping in the Public R.O.W. as required herein, and structures].
- c. Assignment to the homeowner's association responsibility to monitor and report to the Community Development Director of the City of Rocklin on activities and violations of any of these conditions, easement restriction, or any other ordinance, rule or regulation of the City occurring within the common area.
- d. A statement that the City may, at its option, cause the maintenance responsibilities set forth in the documents creating the homeowners association to be performed and assess (lien) the cost to the homeowner's association in the event the project is not maintained in accordance with the approved plans. (RMC §17.60.040)
- e. A statement expressly prohibiting modification or deletion of any portion of the homeowner's association documents which specifically address City conditions of approval, City requirements, or termination of the HOA in its entirety, without the express written consent of the City.
- f. The documents creating the homeowner's association shall specifically include the following condition(s) for enforcement by the homeowner's association: [insert and describe as needed]
- g. A use permit shall be required for any development, including fencing and landscaping, within the common area. Notice of this requirement shall be recorded by separate instrument with the final map]
- i. In lieu of a property owners association, as required above in Section 15(b), Subdivider may utilize a conservancy, or other suitable legal entity, to own, maintain, and carry out all duties identified in this Section 3 as relate to the lot designated "Open Space" on Exhibit A. This alternative ownership entity shall have characteristics of responsibility, accountability, and longevity, which are substantially similar to a property owners' association, so that the City is confident of the entity's ability to operate, manage and maintain the open space in perpetuity. Any alternative ownership entity shall be formed so that the maintenance, monitoring, and lien rights required in Section 15(b) are legal obligations of the ownership entity. The alternative ownership entity shall be reviewed and approved by the City Attorney and the Community Development Director for compliance with these conditions of approval.

18. Air Quality

- a. Subdivider shall develop and distribute educational materials to all new residents within the project addressing the following air quality concerns:
 - 1) Open burning, wood burning, and air pollution: problems and solutions.
 - 2) Transportation Control Measures: ride sharing, mass transit availability/schedules, computerized ride-matching services, and other measures designed to reduce both the use of single-occupancy vehicles and vehicle miles traveled.
- b. Subdivider shall participate in the Placer County Air Pollution Control District's Offsite Mitigation Program. Fees for single family residential units shall be collected at the time of each respective small lot Final Map.

 [For projects in Northwest Rocklin only. See Air Quality condition D.14 (Exhibit B) Ordinance 941 (General Development Plan)]

19. Phasing

Multiple final maps may be filed subject to the following criteria: [list any restriction, specify what conditions must be satisfied with what phase such as but not limited to provision of a phasing plan showing the sequence of site improvements shall be submitted for review and approval. Conditions may be placed upon the phasing to ensure each phase shall function independently. Common area facilities and improvements may be required]. (ENGINEERING, PLANNING)]

22. <u>Mitigation Monitoring</u>

Prior to recording of the first final map or any grading on the property, the subdivider shall deposit with the City of Rocklin the current fee to pay for the City's time and material cost to administer the Mitigation Monitoring Program. The Community Development Director shall determine if and when additional deposits must be paid for administering the Mitigation Monitoring Program, including additional deposits on subsequent phase final maps. These amounts shall be paid prior to recording subsequent final maps on this project. (ENGINEERING)