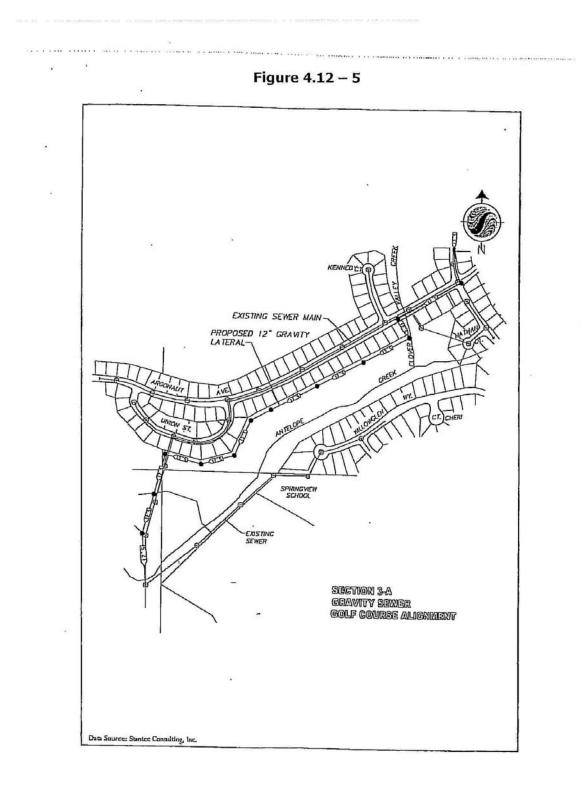


Figure 4.12 – 4

. . '

L



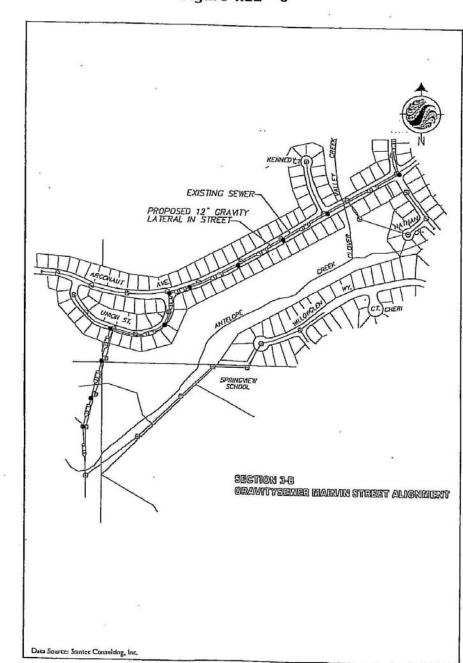


Figure 4.12 – 6

Figure 4.12 – 7 KEN EXISTING NITELOPE PROPOSED SPRINGMEW SCHOOL EXISTING SEWER SECTION 3-C Force Main/Golf Course Alkenment Data Source: Stantee Consulding, Inc.

#### CHAPTER 3.3 – WRITTEN COMMENTS AND RESPONSES

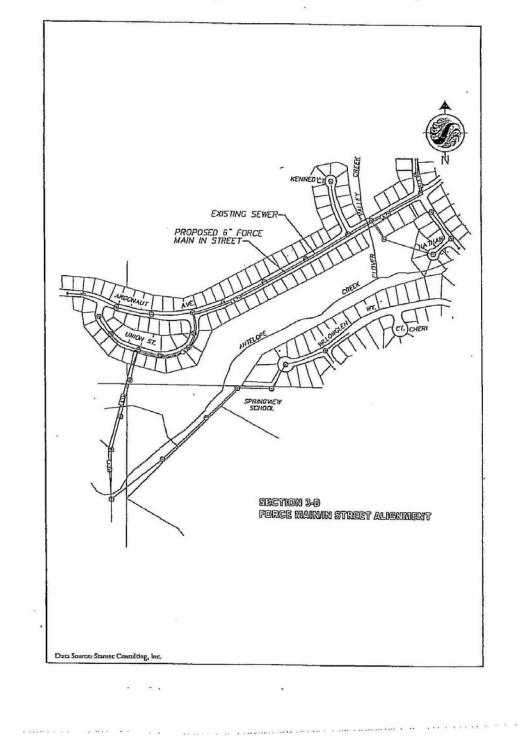
3.3-89

FINAL EIR CLOVER VALLEY LSLTSM JUNE 2007

.

Figure 4.12 – 8

.



.

	Notice of Completion					See NOTE Below			
	Mail to: State Clearinghouse, 1400 Tenth Street, Sacramento, CA 95814, SCH # 1993122077 916/445-0613								
	Project Title: <u>Clover Valley Large and Small Let Tentative Subdivision Maps</u> Lead Agency: <u>Cliv of Rocklin</u> Address: 3970 Rocklin Road Contact Person: Oxid MeMosherk								
	City: Rocklin, CA Zip: <u>95677</u> Phone: <u>(916) 625-5160</u>								
	Project Location	-	-			RECEIVED			
	County: <u>Placer</u> City/Nearest Community: <u>Recklin</u> JAN 1 7 2006 Croas Streets: <u>Stern College Bivd, Rawhide Rd., Clever Valley Rd., Park Drive, Nerth Clever Valley Rol/dt/Crenekdia Lane</u> Zip Code: <u>25677</u> Total Acres: <u>522.3</u> Assessor's Parcel No.: <u>13 parcels – see Chapter 3 of the Draft EIR</u> Wathin 2 Miles: <u>State Hwy #:Interstate 80, SR 65</u> Waterways: <u>Clever Valley Creek, Antelope Canal</u> Airports: <u>NA</u> Railways: <u>Union Pacific RR</u> Schools: <u>Valley View Elem School, Springview School</u>								
				1.1.1.57					
	Document Type CEQA: DNOP Dsupplement/Subsequent Early Cons DEIR (Prior SCH No.) Nag Doc D Other	L	NEPA:	D NOI D EA D Draft EIS	Other	: D Joint Document D Final Document D Other			
	Drait EIR     Local Action Type	-		D FONSI	-				
	General Plan Update     General Plan Update     General Plan Amendment     General Plan Element     General Plan Element     Planned Unit Devale	)	Kezone     Prazone     Prazone     Usa Permit     K Land Division			Annexation     Redevelopment     Coastal Permit			
	Community Plan Site Plan	at the second				O Other – General			
	Development Type				Day	velopment Plan			
	Commarcial:Sq.fl Acros_5.0 Emp	loyees loyees loyees		UWater Facilities: Transportation: Mining:	Type Miner				
	DEducational XRecreational Acres 5.0 neighborhood park	07883	es DPower: TypoWatts UWaste Treatmont: Type UHazardous Waste: Type XOther: 1-acre fire station site						
	Project Issues Discussed in Document								
	Aesthelic/Visual     Agricultural Land     Agricultural Land     X Forest Land/Fre Nt     X Air Duality     X Air Duality     X Archaoological/Historical     X Annorals     Coastal Zono     X Poreital Zono     X Poreital Zono     X Population/Housing     Economic/Jobs     X Population/Housing     K Carcatalov/Parks	azard Balance	rd D Septic Systems Whiter Sup × Sewer Capacity XWelland/f × Soll Emsion/Compaction/Grading XWildlife × Solld Waste XGrowth In annes × Toxk/Phazardous × Land Use			XGrowth Inducing XLand Use XCumulative Effects			
	Present Land Use/Zoning/General Plan Use Currently vacant/RD-1, RD-1.5, RD-2, RD-2, RD-3, RD-4, COMM, PARK, OA/LDR, MDR, RC, ÞOP, R-C,								
*	Project Description A large lot tentative subdivision map to subdivide 622 vacant acres into 33 large lots. The large lots would establish individual being further subdivided by the proposed small tot tentative subdivision map. The small lot tentative subdivision map would in in 558 single family lots. A General Plan Amendment and Rezone are being requested to address modifications to the open sp and residential components of the proposal.								
	and a single rentily into. A Centeral Flan Amendment a					difications to the open sp			
	and rosidential components of the proposal.			the following S		difications to the open sp			
	State Clearinghouse Contact: (916) 445-06(3)	Proje			tate Ap	difications to the open sp gencies			
	State Clearinghouse Contact:	Proje	ct Sent to Resources Boating & V Coastal Com Colorado Ry	the following S Valerways un r Bd	tate Ap State/C Gen Cal Ef ARE	difications to the open sp gencies Contumer Svcs ent Services A - Airport Projects			
	State Clearinghouse Contact: (916) 445-06(3)	Projec	ct Sent to Resources Boating & V Coastal Coar Colorado Ry Coaservation Fish & Gam Fish & Gam Foto Protector Forestry & 1	the following S Vaterways on H re Hd he H tion Comm Tire Prot	tate Ap State/C Gen Cal Ef ARE ARE Integ	difications to the open sp gencies Contumer Svcs ent Services A I – Airport Projects I – Transportation Projects – Major Industrial Project – Major Industrial Project – Major Industrial Project			
,	State Review Began: <u>1112006</u> 3-15- SCH COMPLIANCE <u>3-2.2006</u>	Proje	ct Sent to Resources Boating & V Coastal Coar Colorado Rv Coaservation Fish & Gan Delta Protec	the following S vaterways ut r Bd h g 2 tion Comm tion Comm tre Prot tre Section tre Section	tate Ag State/C Cal Ef ARE ARE Integ SWF SWF	difications to the open sp gencies Contrumer Svcs cal Services A - Airport Projects - Transportation Projects - Major Industrial Projects			
	State Clearinghouse Contact: (916) 445-0613 GN State Clearinghouse Contact: (916) 445-0613 GN State Review Begon: <u>1-11-2006</u> <b>3-15</b> SCH COMPLIANCE <u>3-2006</u> <del>155</del> SCH COMPLIANCE <u>3-2006</u> <del>155</del> <del>155</del> <del>155</del> <del>155</del> <del>155</del> <del>155</del> <del>155</del> <del>155</del> <del>155</del> <del>155</del> <del>155</del> <del>155</del> <del>155</del> <del>155</del> <del>155</del> <del>155</del> <del>155</del> <del>155</del> <del>155</del> <del>155</del> <del>155</del> <del>155</del> <del>155</del> <del>155</del> <del>155</del> <del>155</del> <del>155</del> <del>155</del> <del>155</del> <del>155</del> <del>155</del> <del>155</del> <del>155</del> <del>155</del> <del>155</del> <del>155</del> <del>155</del> <del>155</del> <del>155</del> <del>155</del> <del>155</del> <del>155</del> <del>155</del> <del>155</del> <del>155</del> <del>155</del> <del>155</del> <del>155</del> <del>155</del> <del>155</del> <del>155</del> <del>155</del> <del>155</del> <del>155</del> <del>155</del> <del>155</del> <del>155</del> <del>155</del> <del>155</del> <del>155</del> <del>155</del> <del>155</del> <del>155</del> <del>155</del> <del>155</del> <del>155</del> <del>155</del> <del>155</del> <del>155</del> <del>155</del> <del>155</del> <del>155</del> <del>155</del> <del>155</del> <del>155</del> <del>155</del> <del>155</del> <del>155</del> <del>155</del> <del>155</del> <del>155</del> <del>155</del> <del>155</del> <del>155</del> <del>155</del> <del>155</del> <del>155</del> <del>155</del> <del>155</del> <del>155</del> <del>155</del> <del>155</del> <del>155</del> <del>155</del> <del>155</del> <del>155</del> <del>155</del> <del>155</del> <del>155</del> <del>155</del> <del>155</del> <del>155</del> <del>155</del> <del>155</del> <del>155</del> <del>155</del> <del>155</del> <del>155</del> <del>155</del> <del>155</del> <del>155</del> <del>155</del> <del>155</del> <del>155</del> <del>155</del> <del>155</del> <del>155</del> <del>155</del> <del>155</del> <del>155</del> <del>155</del> <del>155</del> <del>155</del> <del>155</del> <del>155</del> <del>155</del> <del>155</del> <del>155</del> <del>155</del> <del>155</del> <del>155</del> <del>155</del> <del>155</del> <del>155</del> <del>155</del> <del>155</del> <del>155</del> <del>155</del> <del>155</del> <del>155</del> <del>155</del> <del>155</del> <del>155</del> <del>155</del> <del>155</del> <del>155</del> <del>155</del> <del>155</del> <del>155</del> <del>155</del> <del>155</del> <del>155</del> <del>155</del> <del>155</del> <del>155</del> <del>155</del> <del>155</del> <del>155</del> <del>155</del> <del>155</del> <del>155</del> <del>155</del> <del>155</del> <del>155</del> <del>155</del> <del>155</del> <del>155</del> <del>155</del> <del>155</del> <del>155</del> <del>155</del> <del>155</del> <del>155</del> <del>155</del> <del>155</del> <del>155</del> <del>155</del> <del>155</del> <del>155</del> <del>155</del> <del>155</del> <del>155</del> <del>155</del> <del>155</del> <del>155</del> <del>155</del> <del>155</del> <del>155</del> <del>155</del> <del>155</del> <del>155</del> <del>155</del> <del>155</del> <del>155</del> <del>155</del> <del>155</del> <del>155</del> <del>155</del> <del>155</del> <del>155</del> <del>155</del> <del>155</del> <del>155</del> <del>155</del> <del>155</del> <del>155</del> <del>155</del> <del>155</del> <del>155</del> <del>155</del> <del>155</del> <del>155</del> <del>155</del> <del>155</del>		ct Sent to Resources Boating & V Coostal Coo Colorado R Cooservation Fish & Gan Delta Protec Forestry & I Historic Pre- Parks & Re Reclamation Jay Cons & DWR DES (Emerg	the following S Vaterways r Bd he # 2 Fire Prot Fire Prot Sec Board Dev Convn sec	tate Ap State/C Gen Cal Et ARE ARE Integ SWF SWF SWF SWF C Reg Toxi	difications to the open sp gencies Contumer Svcs ent Services A - Airport Projects - Transportation Projects - Transportation Projects - Transportation Projects - Margor Industrial Project Trated Waste Mgmt Bd CB: Clean War Prog. CB: War Quality CB: War Quality			
	State Clearinghouse Contact: (916) 445-0613 GR State Clearinghouse Contact: (916) 445-0613 GR State Review Begon: <u>1-11</u> -2006 <u>3-15</u> SCH COMPLIANCE <u>375-2006</u> <u>45-274</u> Please note State Clearinghouse Number (SCH#) on all Comments		ct Sent to Resources Boating & V Coostal Cour Colorado R. Cooservation Fish & Gan Delta Protes Forestry & I Historic Pre Parks & Re Reclamation Bay Cons & DWR	the following S Vaterways r Bd he # 2 Fire Prot Beard 2 Dev Comm	tate Ag Gen Cal Ef ARE ARE Integ SWF SWF SWF Carr Integ Corr Integ SWF Carr Integ Naf	difications to the open sp gencies Contrumer Svcs eral Services A - Airport Projects - Transportation Projects - Major Industrial Project rated Waste Mgmt Bd CB: Wr Right CB: Wr Right CB: Wr Right CB: Wr Right CB: Wr Right Sub Crit-CTC Alt Corrections endent Comm by Commission			

.

### LETTER 14: STATE OF CALIFORNIA – GOVERNOR'S OFFICE OF PLANNING AND RESEARCH, STATE CLEARING HOUSE AND PLANNING UNIT (MARCH 9, 2006)

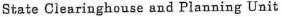
## **Response to Comment 14-1**

This comment states that the review period for the proposed project was extended to March 15, 2006. Additionally, this comment includes figures that were inadvertently left out of the DEIR (Figures 4.12-1 through 4.12-8).



#### STATE OF CALIFORNIA

Governor's Office of Planning and Research





Sean Walsh

Director

Arnold Schwarzenegger Governor

15 - 1

Letter 15

March 16, 2006

David Mohlenbrok City of Rocklin 3970 Rocklin Road Rocklin, CA 95677

31	11471	а	7		
1	МАП	ł	1	2006	

Subject: Clover Valley Large and Small Lot Tentative Subdivision Maps SCH#: 1993122077

Dear David Mohlenbrok:

The State Clearinghouse submitted the above named Draft EIR to selected state agencies for review. On the enclosed Document Details Report please note that the Clearinghouse has listed the state agencies that reviewed your document. The review period closed on March 15, 2006, and the comments from the responding agency (ies) is (are) enclosed. If this comment package is not in order, please notify the State Clearinghouse immediately. Please refer to the project's ten-digit State Clearinghouse number in future correspondence so that we may respond promptly.

Please note that Section 21104(c) of the California Public Resources Code states that:

"A responsible or other public agency shall only make substantive comments regarding those activities involved in a project which are within an area of expertise of the agency or which are required to be carried out or approved by the agency. Those comments shall be supported by specific documentation."

These comments are forwarded for use in preparing your final environmental document. Should you need more information or clarification of the enclosed comments, we recommend that you contact the commenting agency directly.

This letter acknowledges that you have complied with the State Clearinghouse review requirements for draft environmental documents, pursuant to the California Environmental Quality Act. Please contact the State Clearinghouse at (916) 445-0613 if you have any questions regarding the environmental review process.

Sincerely,

Terry Roberts Director, State Clearinghouse

Enclosures cc: Resources Agency

> 1400 TENTH STREET P.O. BOX 3044 SACRAMENTO, CALIFORNIA 95812-3044 TEL (916) 445-0613 FAX (916) 323-3018 www.opr.ca.gov

#### Document Details Report State Clearinghouse Data Base

· . .

142

SCH# Project Title Lead Agency	1993122077 Clover Valley Large and Small Lot Tentative Subdivision Maps Rocklin, City of								
Туре	EIR Draft EIR								
Description	A large lot tentative subdivision map to subdivide 622 vacant acres into 33 large lots. The large lots would establish individual units being further subdivided by the proposed small lot tentative subdivision map. The small lot tentative subdivision map would result in 558 single family lots. A General Plan Amendment and Rezone are being requested to address modifications to the open space and residential components of the proposal.								
Lead Agenc	y Contact								
Name	David Mohlenbrok								
Agency	City of Rocklin								
Phone	(916) 625-5160 Fax								
email									
Address	3970 Rocklin Road								
City	Rocklin State CA Zip 95677								
Project Loca	ation								
County	Placer								
City	Rocklin								
Region									
Cross Streets	Sierra College Blvd, Rawhide Rd, Clover Valley Rd, Park Drive, N. Clover Valley Rd, Creekside Ln								
Parcel No.	13 parcels Renge Section Base								
Township	Range Section Base								
Proximity to	):								
Highways	I-80, SR-65								
Airports									
Railways									
Waterways									
Schools	Valley View ES, Springview School								
Land Use	Currently vacant / RD-1, RD-1.5, RD-2, RD-2.5, RD-3, RD-4, Comm, Park, OA/LDR, MDR, RC, PQP,								
	R-C								
Project Issues	Aesthetic/Visual; Air Quality; Archaeologic-Historic; Cumulative Effects; Drainage/Absorption; Flood Plain/Flooding; Forest Land/Fire Hazard; Geologic/Seismic; Growth Inducing; Landuse; Minerals; Noise; Population/Housing Balance; Public Services; Recreation/Parks; Schools/Universities; Sewer Capacity; Soil Eroslon/Compaction/Grading; Solid Waste; Toxic/Hazardous; Traffic/Circulation; Vegetation; Water Quality; Water Supply; Wetland/Riparian; Wildlife								
Reviewing	Resources Agency; Regional Water Quality Control Bd., Region 5 (Sacramento); Department of Parks								
Agencies									
Date Received	01/17/2006 Start of Review 01/17/2006 End of Review 03/15/2006								

Note: Blanks in data fields result from insufficient information provided by lead agency.

.

### LETTER 15: STATE OF CALIFORNIA – GOVERNOR'S OFFICE OF PLANNING AND RESEARCH, STATE CLEARINGHOUSE AND PLANNING UNIT (MARCH 16, 2006)

# **Response to Comment 15-1**

The comment includes a listing of all reviewing state agencies that received the DEIR for the comment period and does not address the adequacy of the EIR.



Amold

Schwarzenegger Governor STATE OF CALIFORNIA

Governor's Office of Planning and Research State Clearinghouse and Planning Unit



Senn Walsh

Director

Letter 16

March 17, 2006

David Mohlenbrok City of Rocklin 3970 Rocklin Road Rocklin, CA 95677

MAR 2 1 2006

Subject: Clover Valley Large and Small Lot Tentative Subdivision Maps SCH#: 1993122077

Dear David Mohlenbrok:

The enclosed comment (s) on your Draft EIR was (were) received by the State Clearinghouse after the end of the state review period, which closed on March 15, 2006. We are forwarding these comments to you because they provide information or raise issues that should be addressed in your final environmental document.

16-1-

The California Environmental Quality Act does not require Lead Agencies to respond to late comments. However, we encourage you to incorporate these additional comments into your final environmental document and to consider them prior to taking final action on the proposed project.

Please contact the State Clearinghouse at (916) 445-0613 if you have any questions concerning the environmental review process. If you have a question regarding the above-named project, please refer to the ten-digit State Clearinghouse number (1993122077) when contacting this office.

Sincerely, Terry Roberts

Senior Planner, State Clearinghouse

Enclosures co: Resources Agency

> 1400 TENTH STREET P.O. BOX 3044 SACRAMENTO, CALIFORNIA 95812-3044 TEL (916) 445-0613 FAX (916) 328-3018 www.opr.cs.gov